River District Master Plan Citizen's Advisory Committee

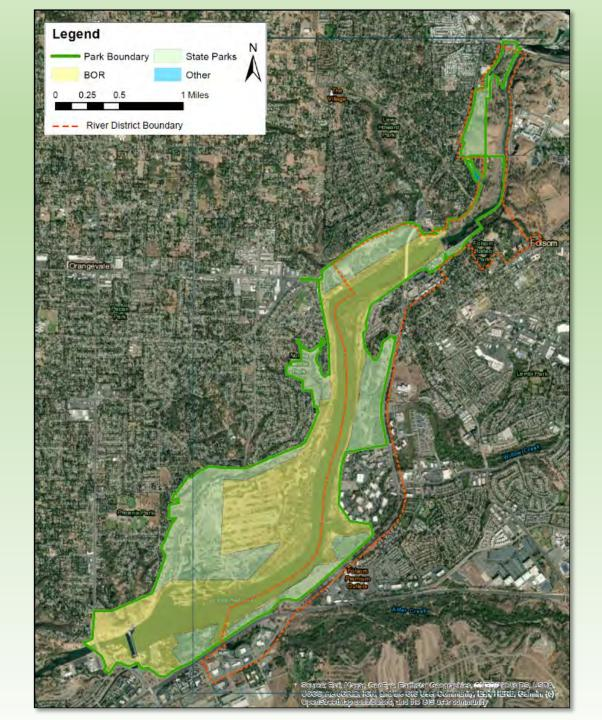
Folsom Lake SRA/Folsom Powerhouse SHP General Plan/Resource Management Plan and Road and Trail Management Plan

Gold Fields District and Folsom Sector Leadership

- Steve Hilton Gold Fields District Superintendent
- Mike Howard Folsom Sector Superintendent
- Barry Smith GFD Chief Ranger
- Jim Micheaels Senior Park & Recreation Specialist
- **Devin Swartwood** District Interpretive Coordinator and River District CAC Representative
- Meghan Sullivan GFD Natural Resources Program Manager
- Nathan Harper GFD Maintenance Chief

CA State Parks Mission

"To provide for the health, inspiration and education of the people of California by helping to preserve the state's extraordinary biological diversity, protecting its most valued natural and cultural resources, and creating opportunities for high-quality outdoor recreation."



FLSRA/FPSHP General Plan/ Resource **Management Plan**

GP/RMP available at:

https://www.parks.ca.gov/page s/21299/files/FLSRA GP RMP Vol1 Final Plan.pdf

Go to Folsom Lake SRA webpage and find link to **GP/RMP** from FLSRA webpage.

FOLSOM

Folsom Lake State Recreation Area & Folsom Powerhouse State Historic Park General Plan/Resource Management Plan



Volume 1: Chapters I - III **FINAL GENERAL PLAN & RESOURCE MANAGEMENT PLAN** Approved by the State Park & Recreation Commission on October 8, 2009

Prepared for California Department of Parks and Recreation and United States Department of the Interior, Bureau of Reclamation

June 2010





FLSRA/FPSHP GP/RMP

Land Use Designations

Lake Natoma

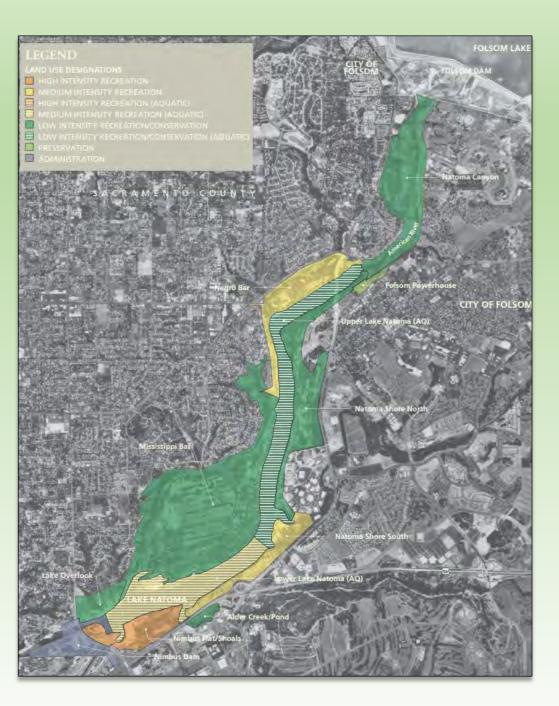
Orange – High Intensity Recreation

Yellow – Medium Intensity Recreation

Dark Green – Low Intensity Recreation/Conservation

Light Green – Preservation

Light Purple - Administration



Lake Natoma Management Zones Land Use by Acres

Management Zone	Land Use Category (acres)			
	Recreation	Low Intensity Recreation/ Conservation	Preservation	Administration
Lake Natoma				
1. Nimbus Flat/Shoals	119	1		-
2. Nimbus Dam				96
3. Lake Overlook		53		
4. Mississippi Bar		750		
5. Negro Bar	143			
6. Natoma Canyon		263		
7. Folsom Powerhouse			20	
8. Natoma Shore North		263		
9. Natoma Shore South	127			
10. Alder Creek/Pond		17		
11. Lower Lake Natoma (AQ)	234			
12. Upper Lake Natoma (AQ)		256		

GP/RMP Area Specific Guidelines – A few highlights

- Develop water trail loop using lagoons at Mississippi Bar.
- Develop Black Miners Bar Cultural Center.
- Work with Sac RT and City of Folsom on pedestrian and bicycle connections from stations.
- Work with City of Folsom and other agencies on restoration of Alder Creek Pond.
- Redesign/reuse of Rainbow Rocks area parking lot.
- When change in land use at City Corporation Yard consider appropriate public access and trail connections.

Project Completed - Willow Creek Boat Launch



Project Completed - Black Miners Bar Boat Launch



New facility - Black Miners Bar Day Use Replacement



Black Miners Bar Staging Area – opportunity for new uses and facilities in partnership with Native American tribes and other groups?



Rainbow Rocks – opportunities for uses/facilities in partnership with Native American tribes



Black Miners Bar Cultural Center Location? In partnership with Native American Tribes and other groups



Alder Creek Pond – a restoration opportunity?



FLSRA/FPSHP

Road and Trail Management Plan

RTMP is available at:

https://www.parks.ca.gov/p ages/1324/files/Final FLSRA RTMP 508.pdf

Go to Folsom Lake SRA webpage and find link to the RTMP from FLSRA webpage.

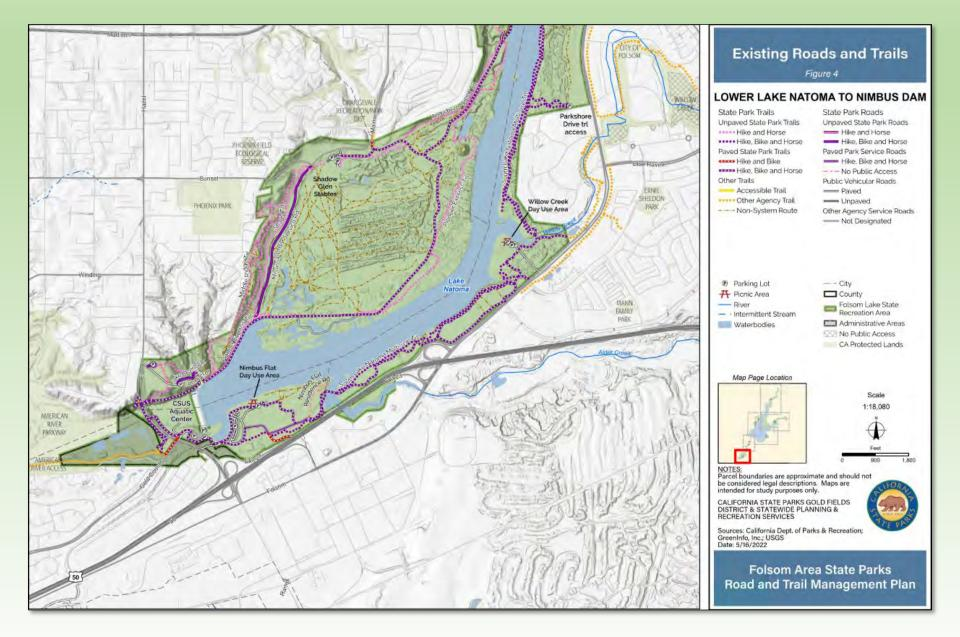


Folsom Lake State Recreation Area & Folsom Powerhouse State Historic Park

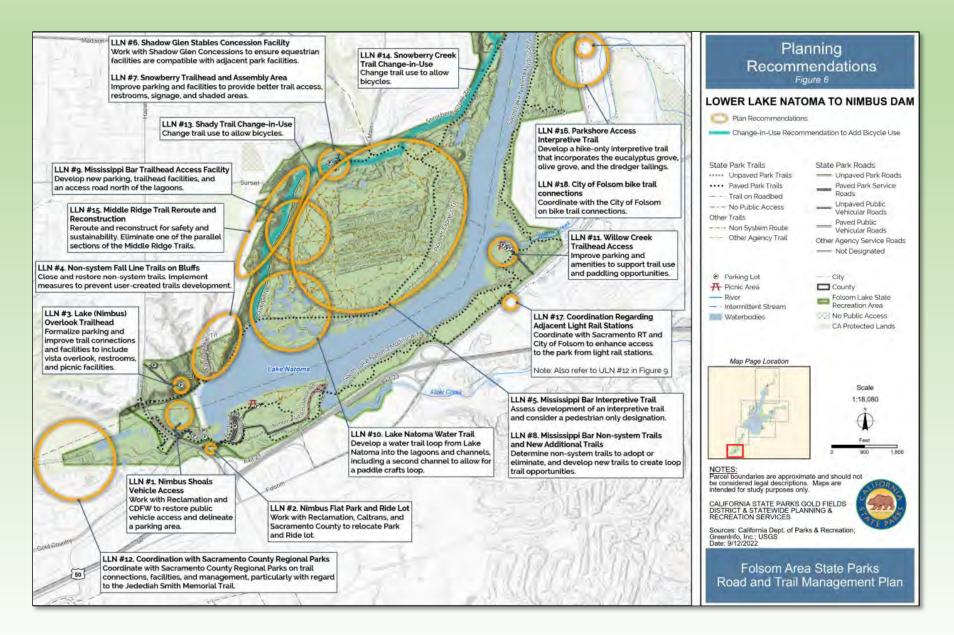
Road & Trail Management Plan



Lower Lake Natoma Existing Roads and Trails



Lower Lake Natoma RTMP Planning Recommendations



Folsom Lake State Recreation Area

Lake Natoma Water Trail Project Elements

Existing Over-Sized Culvert

American River Bike Trail

Area #4 - Excavation Needed Here Area #5 Widen and Deepen this Channel

Area #1 - New Over-sized Culvert to be Installed Here

250

500

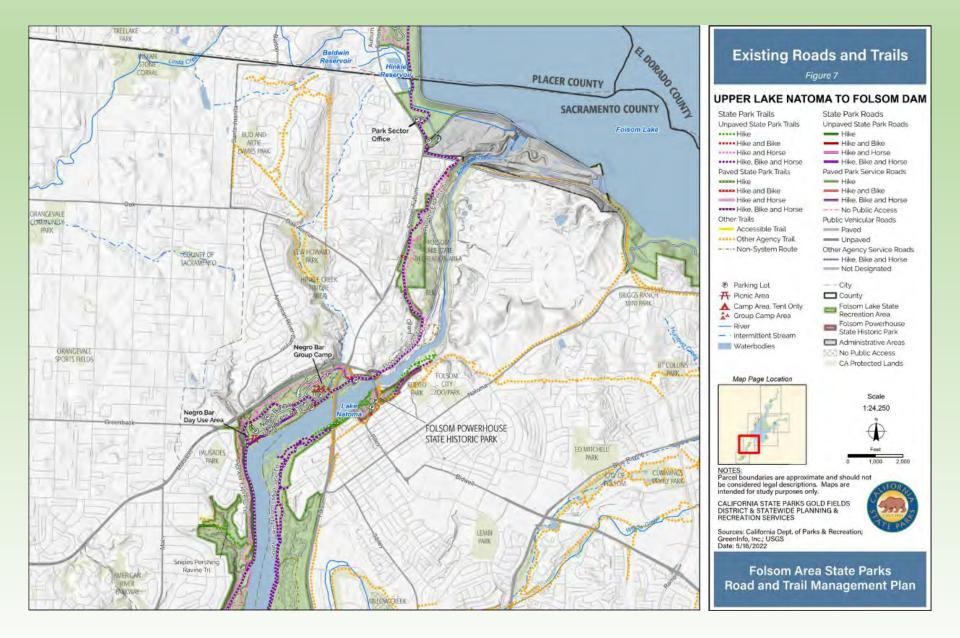
Area #3 - Excavation to Widen and Deepen Channel Here

> Area #2 - Breach Access Road and Create Channel to Lake Natoma

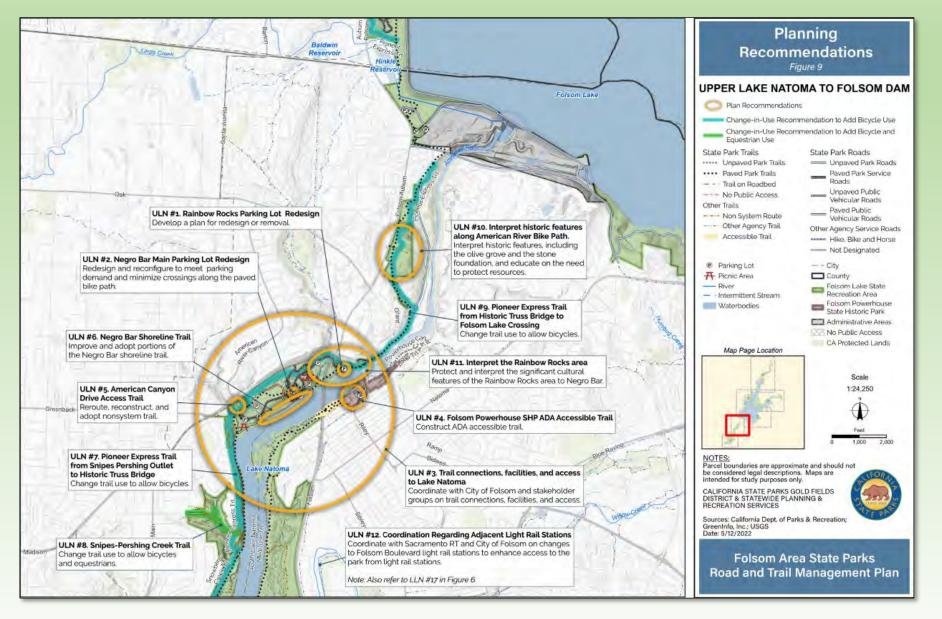
> > Lake Natoma

1,000 Feet

Upper Lake Natoma Existing Roads and Trails




Upper Lake Natoma RTMP Planning Recommendations



Planned and Ongoing Projects

- Black Miners Bar Day Use Area Replacement (completed 2022).
- Black Miners Bar Culvert Replacement.
- Black Miners Bar Cottage Rehabilitation, Greenhouse and Native Garden.
- Parkshore Eucalyptus Grove Vegetation Management and Interpretive Panels.
- Lake Natoma Crossing Bridge Pillars Mural Project.
- Folsom Powerhouse Visitor Center Revolving Art Exhibit.
- Others?

Black Miners Bar Cottage




Lake Natoma Crossing Bridge Pillars Mural Project



Parkshore Eucalyptus Grove Vegetation Management Project

Project includes interpretive panels about the history of the site.



Ongoing Events and Programs

- Electricity Fair
- Powerfest Taps and Tunes
- Earth Day
- Powerhouse Tours
- Campfire Programs (Beals Pt, Peninsula)
- Junior Ranger Program
- Interpretive hikes, paddles, other programs
- Adopt-a-Parkway, clean-up events
- Many other special events organized by others