

Meeting No.6

Citizen's Advisory Committee



Opportunities and Constraints

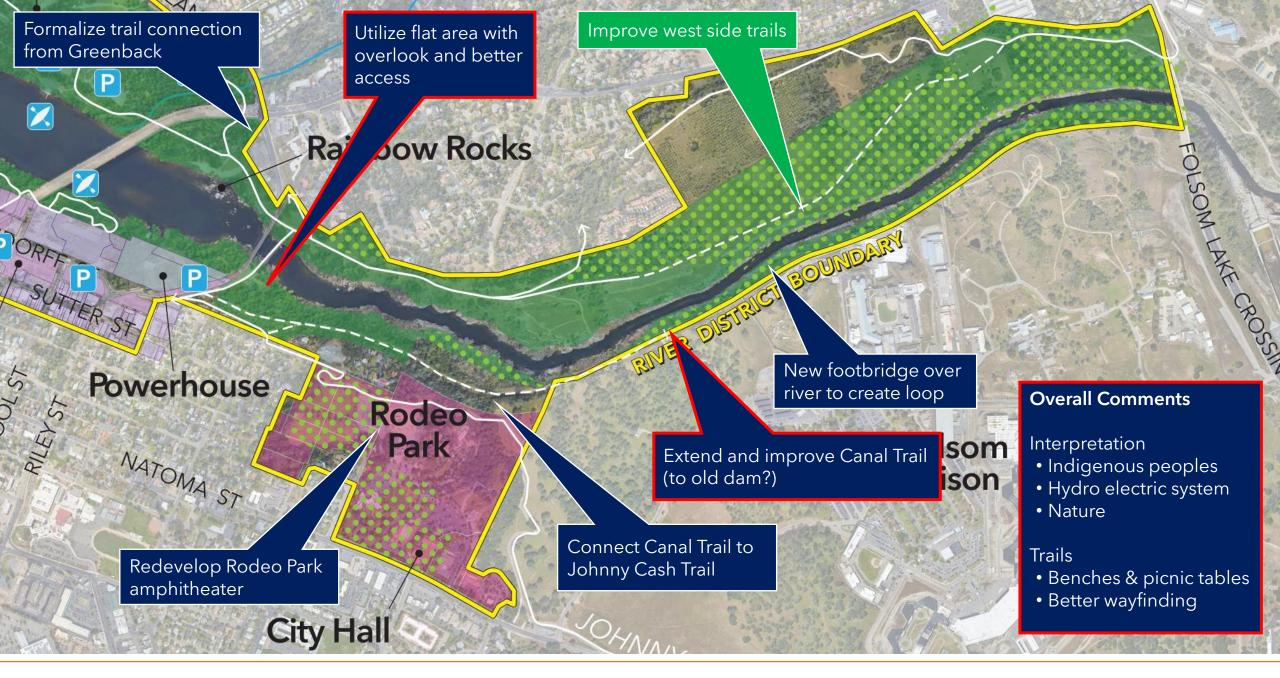
Synthesis of Previous Committee Work

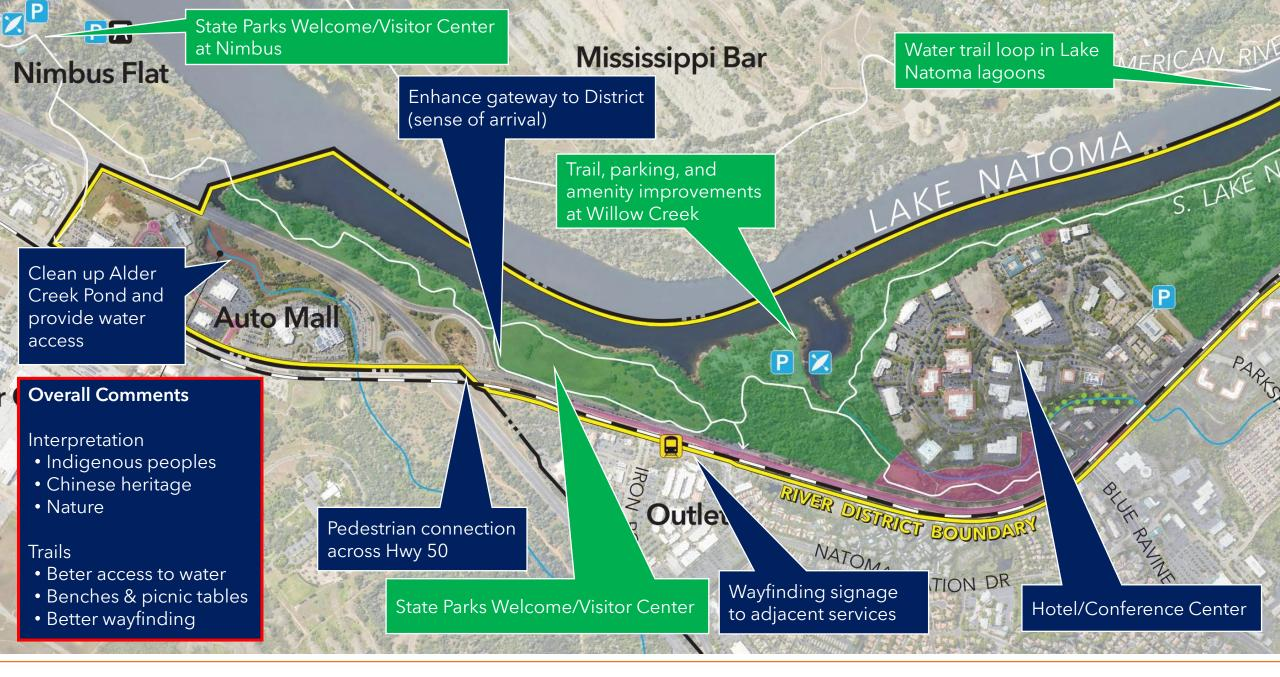


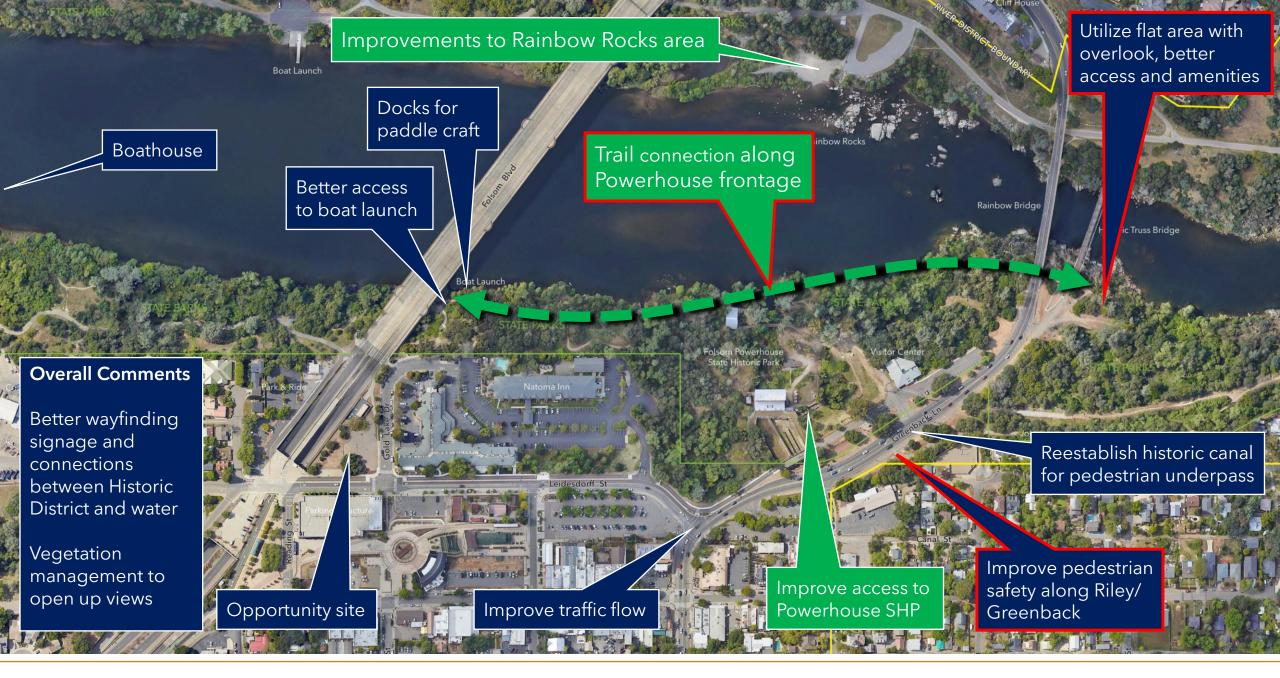


Consolidated Comments from Breakout Groups

North	Central	South
 Trails Extend on both sides Close gaps Footbridge across river to close create loop Observational overlooks Interpretive Signage (Native American, Powerhouse, nature, historical markers, etc.) Revitalize rodeo amphitheater for more flexible use Improve wayfinding Development opportunity south of Inwood Drive Kayak/canoe landing area upriver Benches and picnic tables 	 Trails Waterfront connection from Truss Bridge to Folsom Blvd or beyond Better connection from Johnny Cash Trail to Rainbow Bridge Safer connection from Historic District to river Improve ADA access from Historic District to river Benches/tables/overlook next to Truss Bridge Improve Wayfinding Manage vegetation to open up views Incorporate the Powerhouse area better Stronger connection to Black Miners Bar New dock for paddlers below Lake Natoma Inn Boat house at "lagoon area" across from BMB Secure bike parking area at Baker/City property Better connection between Sutter and Leidesdorff Improve circulation around Riley/Scott/Leidesdorff intersections 	 Trails Improve access from Folsom Blvd Enhance accessibility for all users Observational overlooks Restrooms Benches and picnic tables Connection under Hwy 50 Elevated canopy walk Interpretive Signage (Willow Creek, historic orchards/groves, etc.) Improve wayfinding (restaurants, outlets, light rail, river, etc.) Hotel/Conference Center (Parkshore area) Visitor Center (Museum Flat) Clean up Alder Creek Pond, develop water access Concessions at Willow Creek (paddling rentals, food trucks, etc) Enhance District Gateway at Folsom Blvd









Corporation Yard

Conceptual Land Use Visioning









Six Concepts with a lot in common















Parkland / Open Space














Residential









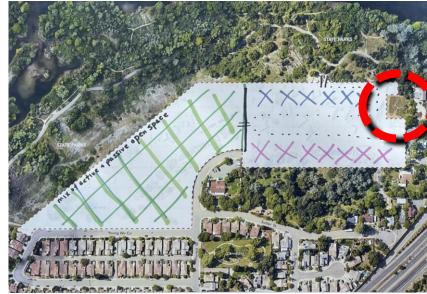






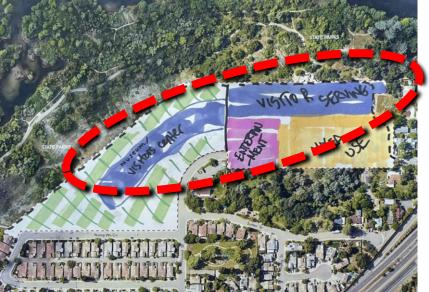
Mixed Use















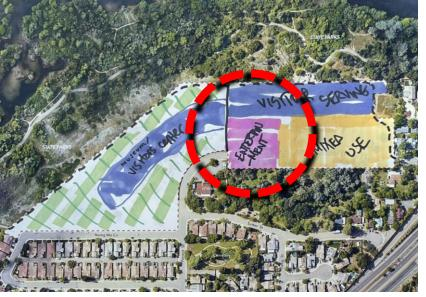
Commercial / Visitor Serving















Entertainment















Green Edge











Corporation Yard


Land Use Concept Refinement

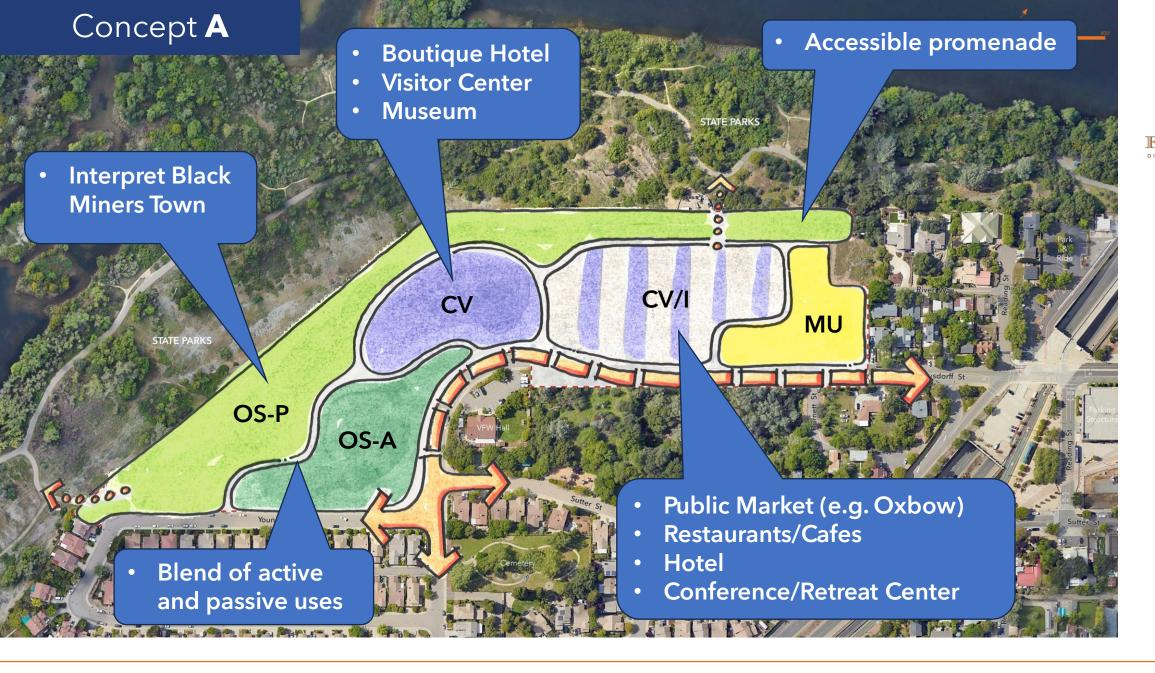




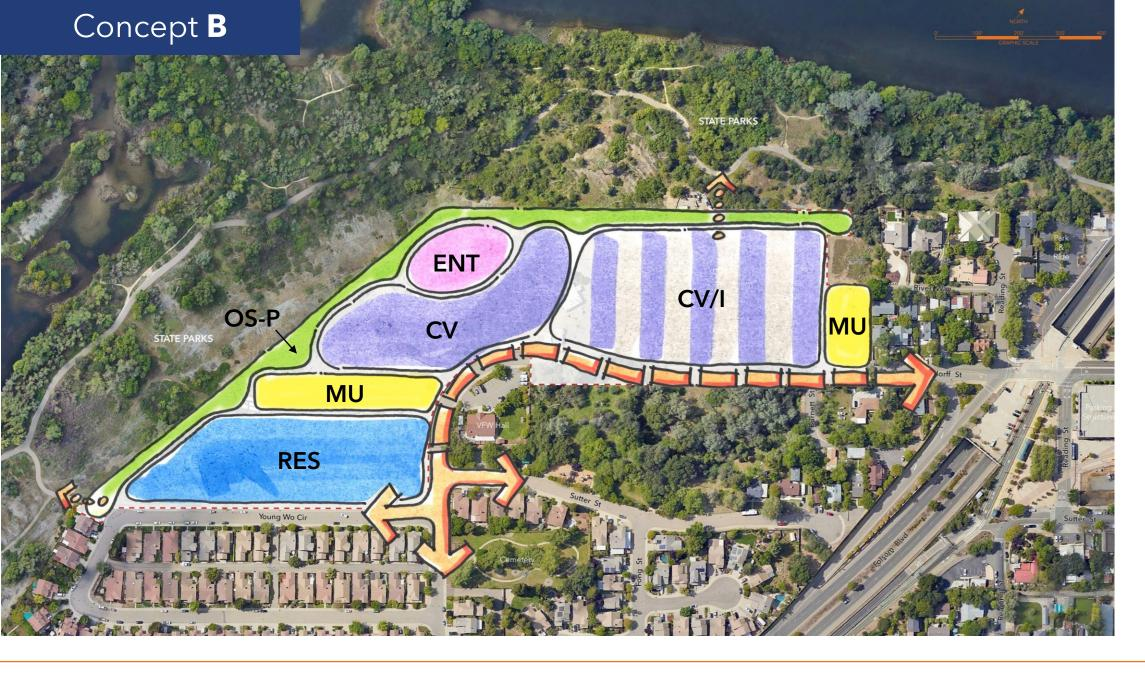
FOLSOM




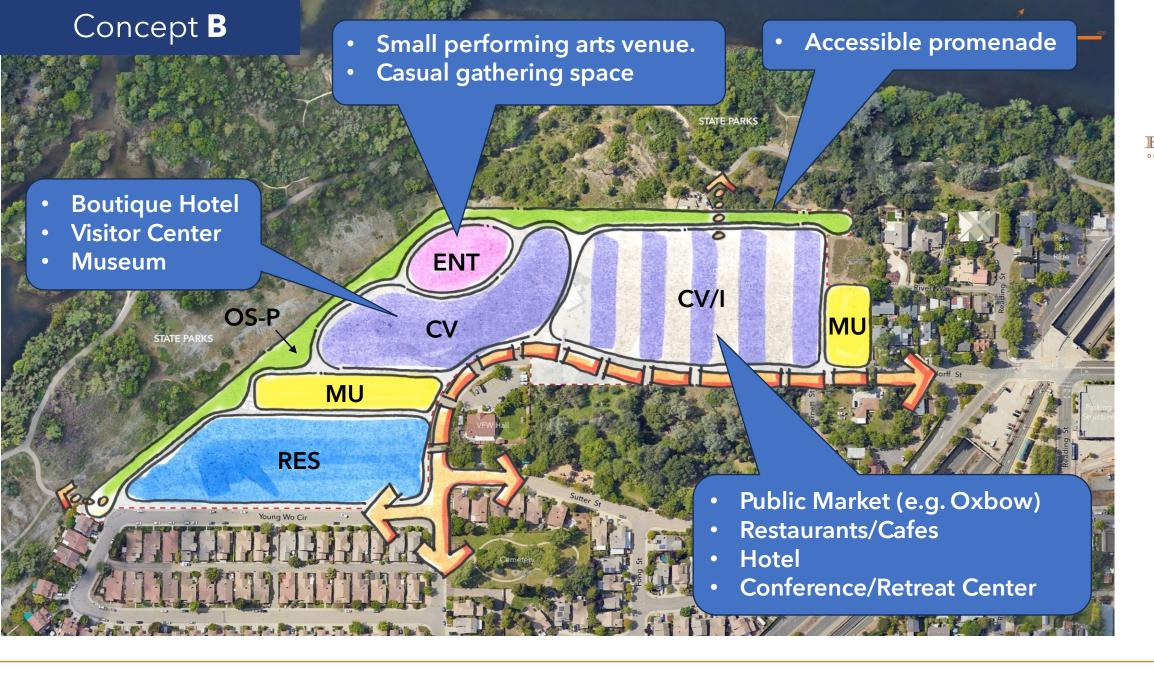



























Concept A



Concept B





Concept C

