

River District Master Plan Update



Why a River District Master Plan?



General Plan Goal:

- Increase public access
- Increase recreation opportunities
- Increase economic development

Related Objectives:

- Provide city gateway enhancements
- Commit to high quality design
- Enhance Folsom's heritage
- Celebrate and protect our environmental, cultural and historical resources

River District + Subareas





Citizens Advisory Committee



24 members appointed by the City Council

7 CAC meetings beginning August 2023

- 1. Introduction and vision/goals discussion
- 2. State Parks introduction + Opportunities/Constraints discussion
- 3. Opportunities/Constraints (north + south subarea)
- 4. Continued Opportunities/Constraints (central subarea)
- 5. Corp Yard general land use concepts
- 6. Corp Yard concept synthesis + Rodeo Park concepts
- 7. Social Pinpoint summary + Corp Yard refinement + Rodeo concept synthesis

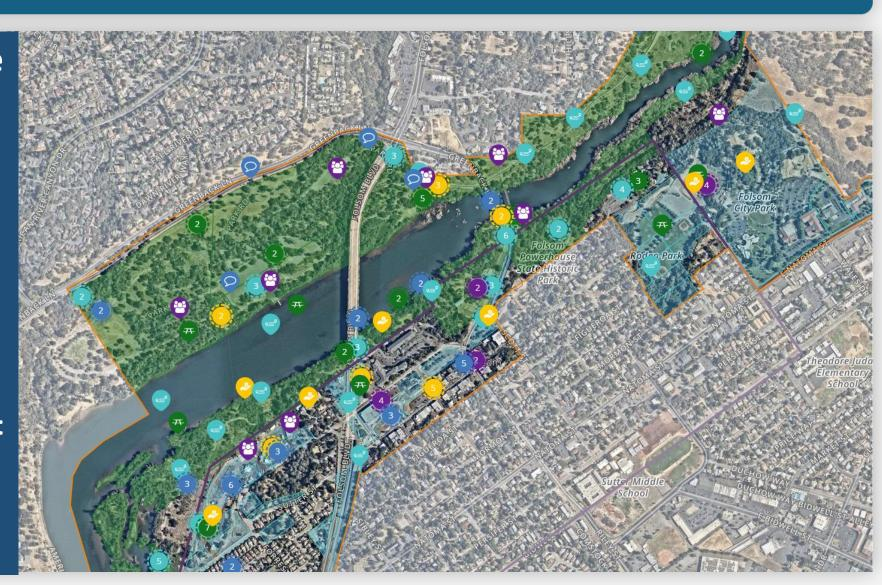


Community Engagement



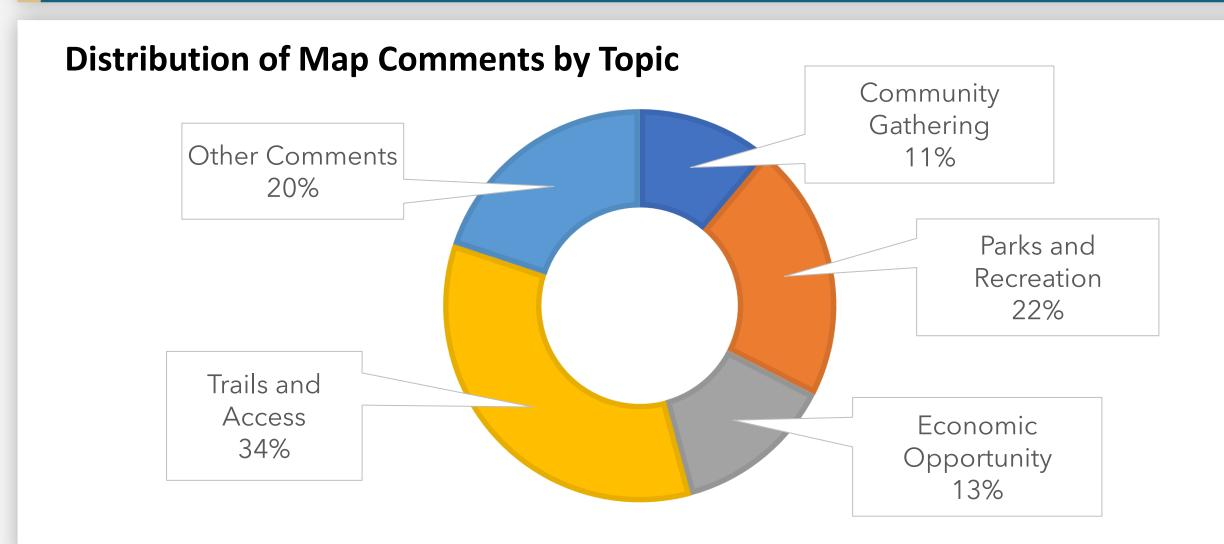
Social Pinpoint - Online Community Input

- Duration: 8 weeks
 Dec. 2023 Jan. 2024
- Individual participants:300
- Comments on map: 526
- Questionnaire responses:165
- Constant Contact: **150**+



Social Pinpoint Summary

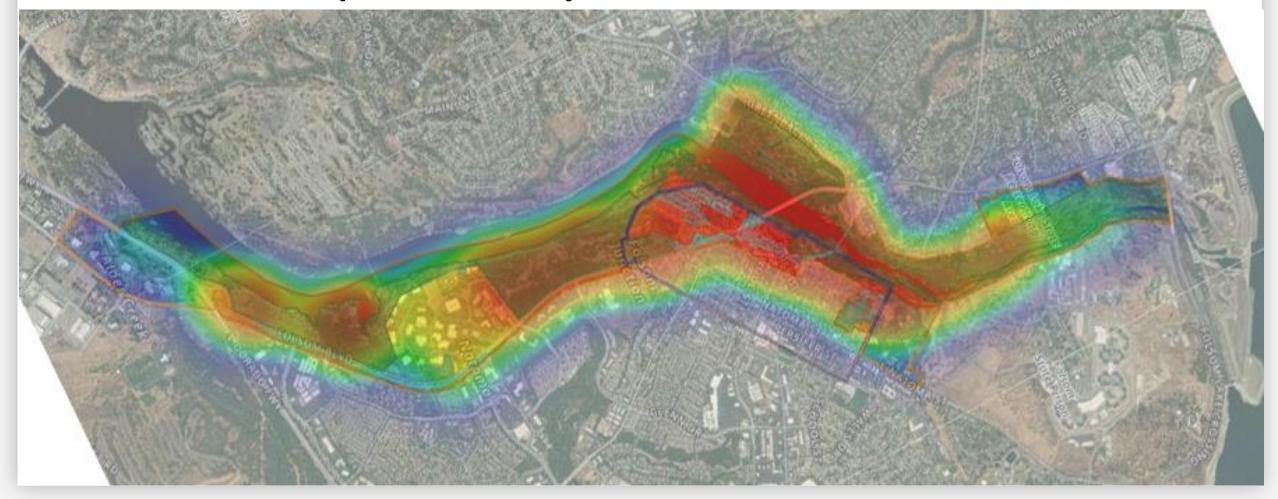




Social Pinpoint Heat Map



Distribution of Map Comments by Location



Community Questionnaire



14 Questions4 Categories

- General
- Recreation
- Trails & Access
- Economic Development

Top Line Answers

Why do you visit the River District?

Exercise, dining, aquatic recreation

What new amenities would you support?

Events/festivals, evening access, kayak landing areas

What would bring you to the River District more often?

Looped trail connections, dining near water, festivals

What would be appropriate to add to the River District?

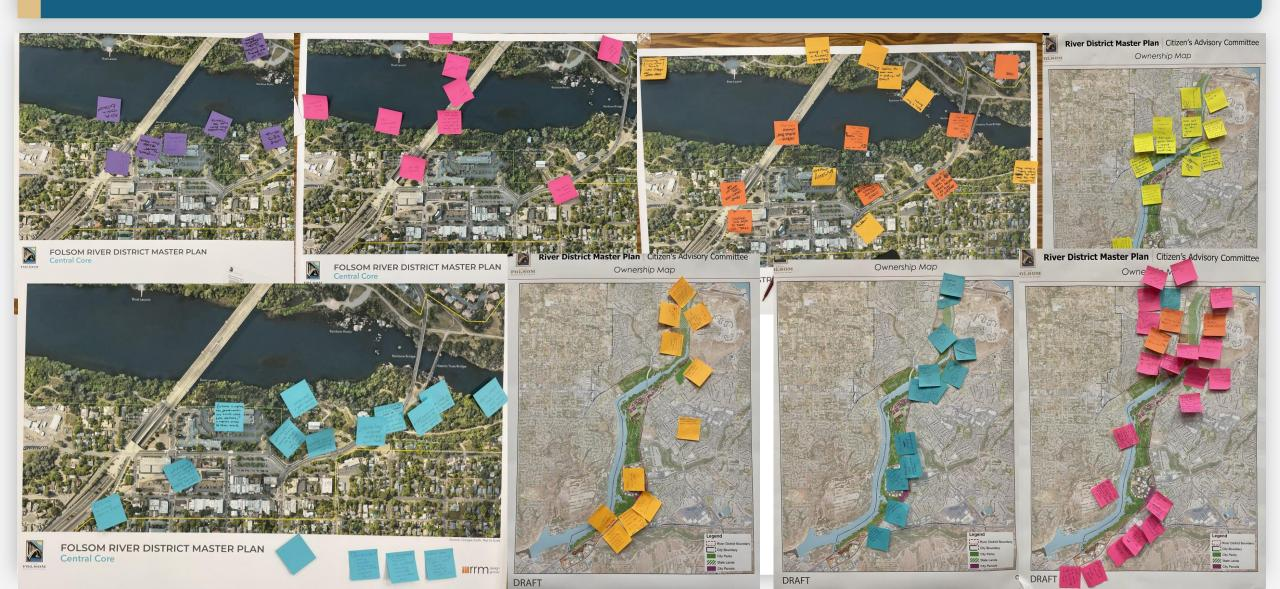
Passive parks, visitor/cultural center, food concessions

Where would you prefer to see economic development?

Not needed, Historic District, Corporation Yard

CAC Group Table Top Exercises





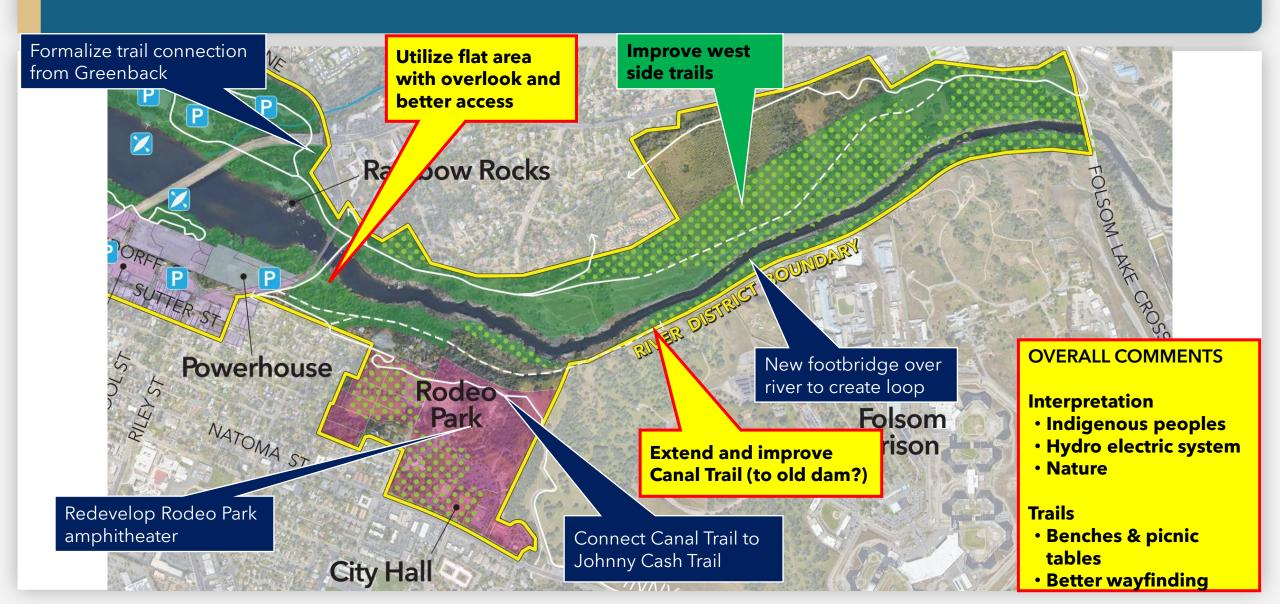
CAC Priority Ideas/Concepts



South	Central	North
Overlooks of the lake	Waterfront trail in front of Powerhouse ("Bridge-to-Bridge")	Improve and extend Canal Trail, including footbridge across river
Improve Willow Creek launch area	Improve safety and connectivity between Historic District and Rainbow Bridge	Improve Rodeo Park area to make it a multipurpose facility
Provide Native American interpretation	Add public docks for personal watercraft (kayak, SUP, etc.)	Improve access to Black Miners Bar boat launch area
Education about nature	Much interest and varying perspectives in Corp Yard site	Enhance area near south end of Truss Bridge, with water access

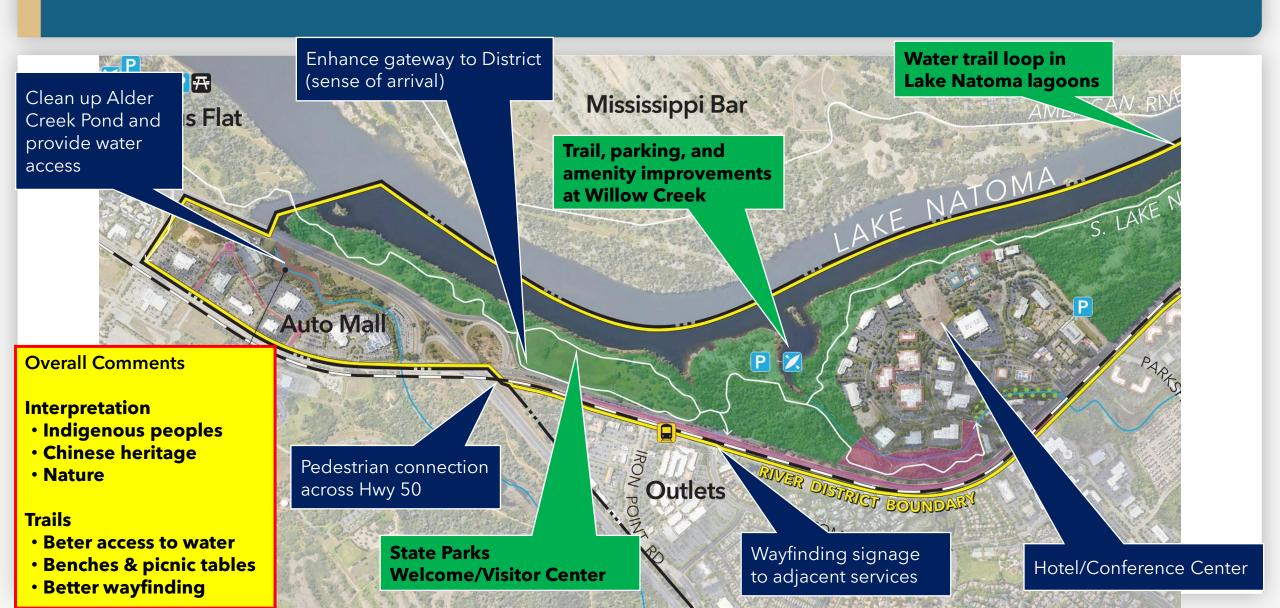
CAC Ideas/Concepts North Subarea





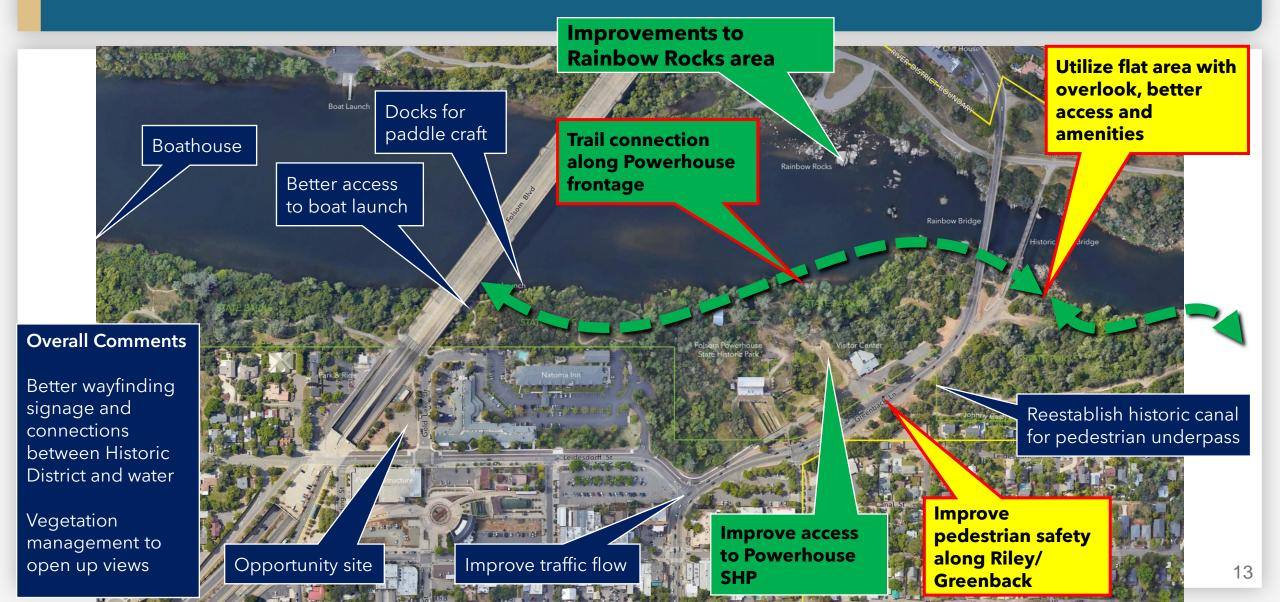
CAC Ideas/Concepts South Subarea





CAC Ideas/Concepts Central Subarea





Conceptual Land Use Groups















PREFERRED CORP YARD LAND USES

ENTERTAINMENT

COMMERCIAL/ **VISITOR SERVING**

OPEN SPACE - ACTIVE

MAKER'S SPACE

Corp Yard General Land Use Ideas





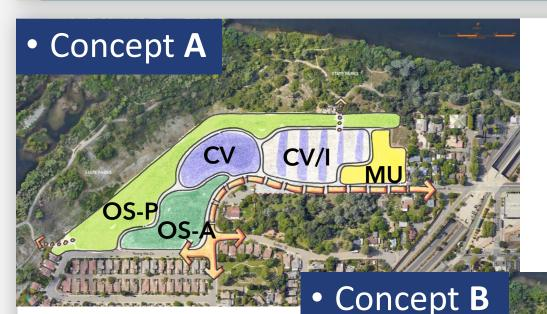
Refined Concepts (still in progress)

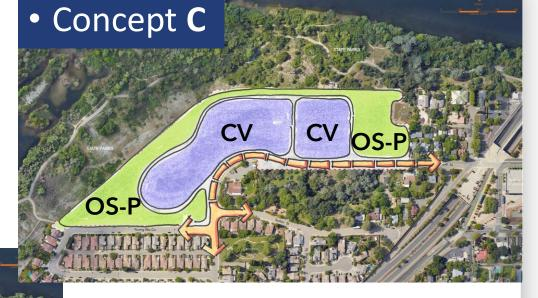
ENT

RES

CV/I







COMMERCIAL / VISITOR SERVING

RESIDENTIAL

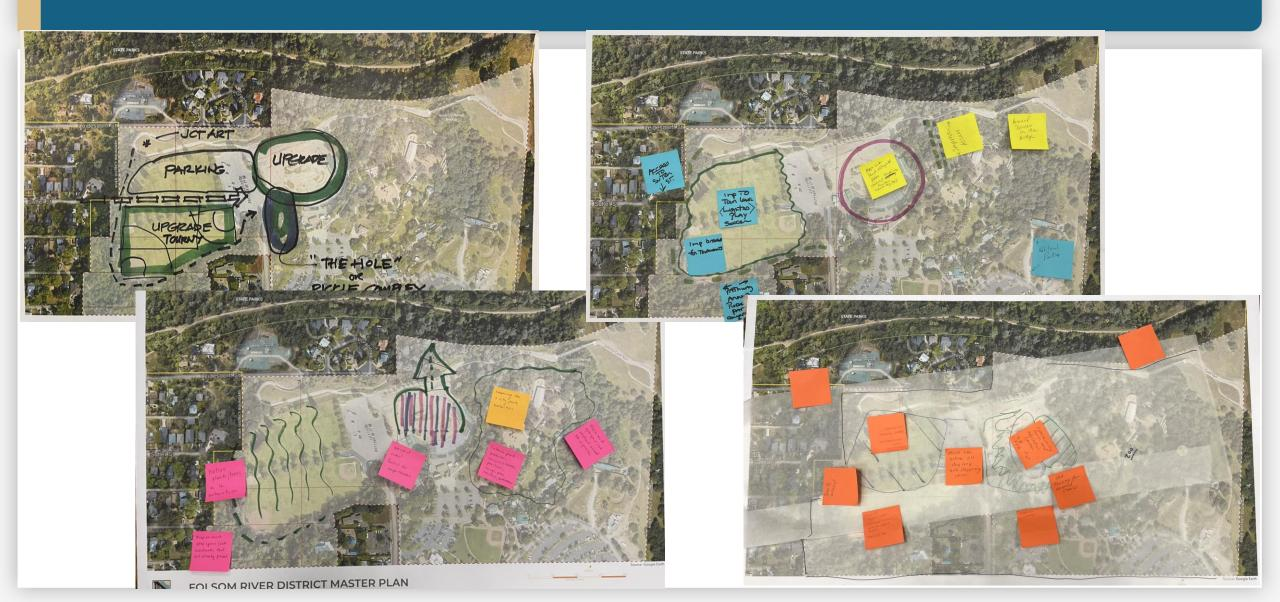
OPEN SPACE - ACTIVE

MAKER'S SPACE

ENTERTAINMENT

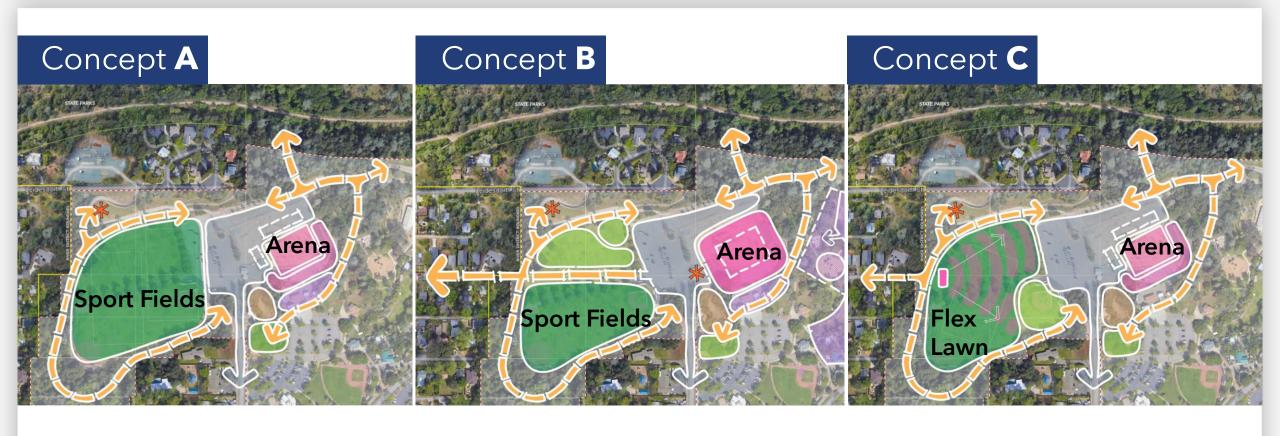
Rodeo Park Reimagined (CAC ideas)





Refined Concepts (still in progress)





Next Steps



- Corp Yard concept refinements
- Rodeo Park concept refinements
- * Illustration of "Key Sites"
 - Riley Street from Scott to Truss Bridge
 - Museum Flat (Folsom Blvd at Hwy 50)
 - North Subarea trail loop and bridge
 - Powerhouse Connector Trail



Master Plan Outline




- 1. Executive Summary
- 2. Introduction and Project Overview
- 3. State and Federal Operations
- 4. Opportunities and Constraints
- 5. Community + Stakeholder Outreach
- 6. Planning and Design Concepts
- 7. Economic Analysis
- 8. Implementation
- 9. Appendices



Remaining Schedule



- March/April Corp Yard + Rodeo Park concept refinements
 - Key Site plans and illustrations
- May Prepare Draft Master Plan + CEQA Analysis
- June/July Complete Draft Master Plan + CEQA Analysis
- August/September Public and commission review
- October City Council Workshop + CAC Recommendations
- November City Council hearing and adoption



"Rivers are places that renew our spirit, connect us with our past, and link us directly with the flow and rhythm of the natural world."



- Ted Turner