

PLANNING COMMISSION AGENDA February 7, 2018 CITY COUNCIL CHAMBERS 6:30 p.m. 50 Natoma Street Folsom, California 95630

CALL TO ORDER PLANNING COMMISSION: Aaron Ralls, Thomas Scott, Vice Chair John Arnaz, Jennifer Lane, Kevin Mallory, Ross Jackson, Chair Justin Raithel

Any documents produced by the City and distributed to the Planning Commission regarding any item on this agenda will be made available at the Community Development Counter at City Hall located at 50 Natoma Street, Folsom, California and at the table to the left as you enter the Council Chambers. The meeting is available to view via webcast on the City's website the day after the meeting.

PLEDGE OF ALLEGIANCE

CITIZEN COMMUNICATION: The Planning Commission welcomes and encourages participation in City Planning Commission meetings, and will allow up to five minutes for expression on a non-agenda item. Matters under the jurisdiction of the Commission, and not on the posted agenda, may be addressed by the general public; however, California law prohibits the Commission from taking action on any matter which is not on the posted agenda unless it is determined to be an emergency by the Commission.

MINUTES

The minutes of January 17, 2018 will be presented for approval.

NEW BUSINESS

1. PN 17-398, Preserve at the Parkway, Silberhorn Drive – Residential Design Review

A Public Hearing to consider a request from Tim Lewis Communities for approval of a Residential Design Review Application for 16 single-family residential units situated within the Preserve at the Parkway Subdivision (formerly known as the Parkway Village H1 and H2 Subdivision) located on the north side of Silberhorn Drive, slightly southeast of the intersection of Golf Links Drive and Silberhorn Drive. Specifically, the applicant is requesting design review approval for four (4) individual master plans within the subdivision. The zoning classification for the site is SP 93-3 and the General Plan land-use designation is SFHD. A Mitigated Negative Declaration and Mitigation Monitoring Program has previously approved for the Parkway Village H1 and H2 Subdivision project in accordance with the California Environmental Quality Act (CEQA). (Project Planner: Principal Planner, Steve Banks / Applicant: Tim Lewis Communities)

2. <u>PN 17-288, Russell Ranch Lots 24-32 Subdivision - General Plan Amendment, Specific Plan Amendment, Design Guidelines Amendment, Large-Lot Vesting Tentative Subdivision Map, and Development Agreement Amendment</u>

A Public Hearing to consider a request from the New Home Company for approval of a General Plan Amendment, Specific Plan Amendment, Design Guidelines Amendment, Large-Lot Vesting Tentative Subdivision Map, Small-Lot Vesting Tentative Subdivision Map, and Development Agreement Amendment for the development of a 389-unit residential subdivision on a 135-acre site located within the Folsom Plan Area. The Specific Plan designations are SP-SF-PD, SP-SFHD-PD, and SP-OS1, and SP-OS2, while the General Plan land use designations are SF, SFHD, and OS. An Environmental Checklist and Addendum to the Folsom Plan Area Specific Plan EIR/EIS and Russell Ranch EIR has been prepared for this project in accordance with the California Environmental Quality Act (CEQA). (Project Planner: Principal Planner, Steve Banks / Applicant: The New Home Company)


PLANNING COMMISSION / PLANNING MANAGER REPORT

The next Planning Commission meeting is scheduled for **February 21, 2018**. Additional non-public hearing items may be added to the agenda; any such additions will be posted on the bulletin board in the foyer at City Hall at least 72 hours prior to the meeting. Persons having questions on any of these items can visit the Community Development Department during normal business hours (8:00 a.m. to 5:00 p.m.) at City Hall, 2nd Floor, 50 Natoma Street, Folsom, California, prior to the meeting. The phone number is (916) 461-6203 and FAX number is (916) 355-7274.

In compliance with the Americans with Disabilities Act, if you are a disabled person and you need a disabilityrelated modification or accommodation to participate in the meeting, please contact the Community Development Department at (916) 461-6203, (916) 355-7274 (fax) or <u>apalmer@folsom.ca.us</u>. Requests must be made as early as possible and at least two-full business days before the start of the meeting.

NOTICE REGARDING CHALLENGES TO DECISIONS

The appeal period for Planning Commission Action: Any appeal of a Planning Commission action must be filed, in writing with the City Clerk's Office no later than ten (10) days from the date of the action pursuant to Resolution No. 8081. Pursuant to all applicable laws and regulations, including without limitation, California Government Code Section 65009 and or California Public Resources Code Section 21177, if you wish to challenge in court any of the above decisions (regarding planning, zoning and/or environmental decisions), you may be limited to raising only those issues you or someone else raised at the public hearing(s) described in this notice/agenda, or in written correspondence delivered to the City at, or prior to, the public hearing



PLANNING COMMISSION MINUTES January 17, 2018 CITY COUNCIL CHAMBERS 6:30 P.M. 50 Natoma Street Folsom, CA 95630

<u>CALL TO ORDER PLANNING COMMISSION</u>: Kevin Mallory, Justin Raithel, Aaron Ralls, Thomas Scott, Vice Chair John Arnaz, Jennifer Lane, Chair Ross Jackson

ABSENT: None

CITIZEN COMMUNICATION: None

MINUTES: The minutes of November 1, 2017 were approved as submitted.

Presentation by City Engineer, Steve Krahn, on Folsom Plan Area Infrastructure

NEW BUSINESS

1. <u>PN 17-386, Stogies Cigar & Lounge, 700 Glenn Drive, Ste. 120 – Conditional Use Permit and</u> <u>Determination that the Project is Exempt from CEQA</u>

A Public Hearing to consider a request from The F Sticks, LLC for a Conditional Use Permit to operate a cigar shop and smoke lounge at 700 Glenn Drive, Suite 120 (Sibley Retail Center). The zoning classification for the site is M-1, and the General Plan land-use designation is IND. The project is exempt from environmental review under CEQA Guidelines Section 15301 (existing facilities). (Project Planner: Assistant Planner, Josh Kinkade / Applicant: The F Sticks, LLC)

COMMISSIONER SCOTT MOVED TO APPROVE MOVE TO APPROVE A CONDITIONAL USE PERMIT TO ALLOW STOGIES CIGAR & LOUNGE TO OPERATE WITHIN A 1,000-SQUARE-FOOT RETAIL TENANT SPACE LOCATED AT 700 GLENN DRIVE, SUITE 120, WITH THE FOLLOWING FINDINGS AND CONDITIONS: GENERAL FINDINGS A & B, CEQA FINDINGS C-E, CONDITIONAL USE PERMIT FINDING F; CONDITIONS OF APPROVAL 1-21.

COMMISSIONER ARNAZ SECONDED THE MOTION, WHICH CARRIED THE FOLLOWING VOTE:

AYES:MALLORY, RALLS, SCOTT, ARNAZ, JACKSONNOES:RAITHEL, LANEABSTAIN:NONEABSENT:NONE

2. <u>PN 17-307, Mangini Ranch Phase 2 Subdivision – Large Lot Vesting Tentative Subdivision Map,</u> <u>Small Lot Vesting Tentative Subdivision Map, Project Design Guidelines Modification,</u> <u>Inclusionary Housing Plan, and Determination that the Project is Exempt from CEQA</u>

A Public Hearing to consider a request from Carpenter East, LLC and Folsom Real Estate South, LLC for approval of a Large-Lot Vesting Tentative Subdivision Map, Small-Lot Vesting Tentative Subdivision Map, Project Design Guidelines Modification, and Inclusionary Housing Plan for development of a 901-unit residential project on a 203-acre site located within the Folsom Plan Area (APN Nos. 072-3190-035 and 072-0060-081). The Specific Plan designations are SP-SFHD-PD, SP-MLD-PD, SP-MHD-PD, SP-P/QP, SP-OS1, and SP-OS2, while the General Plan land use designations are SFHD, MLD, MHD, P, P-QP, and OS. The proposed project conforms to the Folsom Plan Area Specific Plan (FPASP) and there has been no substantial changed conditions requiring a subsequent Environmental Impact Report (EIR) to the FPASP, there the proposed project is exempt from CEQA under Government Code Section 65457 and CEQA Guidelines Section 15182. (Project Planner: Principal Planner, Steve Banks / Applicant: Carpenter East, LLC

COMMISSIONER SCOTT MOVED TO RECOMMEND TO THE CITY COUNCIL APPROVAL OF THE LARGE-LOT VESTING TENTATIVE SUBDIVISION MAP CREATING TWENTY-THREE (23) LARGE LOTS FOR THE MANGINI RANCH PHASE 2 SUBDIVISION PROJECT;

AND

MOVE TO RECOMMEND TO THE CITY COUNCIL APPROVAL OF THE SMALL-LOT VESTING TENTATIVE SUBDIVISION MAP CREATING FIVE HUNDRED AND FORTY-FIVE (545) SINGLE-FAMILY RESIDENTIAL LOTS FOR THE MANGINI RANCH PHASE 2 SUBDIVISION PROJECT;

AND

MOVE TO RECOMMEND TO THE CITY COUNCIL APPROVAL OF THE INCLUSIONARY HOUSING PLAN FOR THE MANGINI RANCH PHASE 2 SUBDIVISION PROJECT;

AND

MOVE TO RECOMMEND TO THE CITY COUNCIL APPROVAL OF THE PROJECT DESIGN GUIDELINES ADDENDUM FOR THE MANGINI RANCH PHASE 2 SUBDIVISION PROJECT WITH THE FOLLOWING FINDINGS AND CONDITIONS: GENERAL FINDINGS A & B, CEQA FINDINGS C-I, TENTATIVE SUBDIVISION MAP FINDINGS J-Q; LARGE-LOT CONDITIONS OF APPROVAL 1-14; SMALL-LOT CONDITIONS OF APPROVAL 1-70, WITH THE DELETION OF CONDITION NUMBER 24.

COMMISSIONER ARNAZ SECONDED THE MOTION, WHICH CARRIED THE FOLLOWING VOTE:

AYES:MALLORY, RAITHEL, RALLS, SCOTT, ARNAZ, LANE, JACKSONNOES:NONEABSTAIN:NONEABSENT:NONE

Election of Chair and Vice-Chair

COMMISSIONER SCOTT NOMINATED ROSS JACKSON FOR CHAIR OF THE PLANNING COMMISSION. COMMISSIONER ARNAZ SECONDED THE MOTION.

COMMISSIONER RALLS NOMINATED JOHN ARNAZ FOR CHAIR OF THE PLANNING COMMISSION. COMMISSIONER MALLORY SECONDED THE MOTION.

COMMISSIONER MALLORY NOMINATED JUSTIN RAITHEL FOR CHAIR OF THE PLANNING COMMISSION. COMMISSIONER LANE SECONDED THE MOTION.

BASED ON A RANDOM DRAW METHOD, THE COMMISSION VOTED IN THE FOLLOWING ORDER: JUSTIN RAITHEL, ROSS JACKSON, JOHN ARNAZ.

ON THE NOMINATION OF JUSTIN RAITHEL, THE NOMINTATION CARRIED THE FOLLOWING ROLL CALL VOTE:

AYES:MALLORY, RAITHEL, RALLS, ARNAZ, LANE, JACKSONNOES:SCOTTABSTAIN:NONEABSENT:NONE

COMMISSIONER RAITHEL NOMINATED ROSS JACKSON FOR VICE-CHAIR OF THE PLANNING COMMISSION. COMMISSIONER JACKSON DECLINED THE NOMINATION.

COMMISSIONER RALLS NOMINATED JOHN ARNAZ FOR VICE-CHAIR OF THE PLANNING COMMISSION. COMMISSIONER MALLORY SECONDED THE MOTION WHICH CARRIED THE FOLLOWING VOTE:

AYES: MALLORY, RAITHEL, RALLS, SCOTT, ARNAZ, LANE, JACKSON NOES: NONE ABSTAIN: NONE ABSENT: NONE

PLANNING MANAGER REPORT

None

RESPECTFULLY SUBMITTED,

Amanda Palmer, SECRETARY

APPROVED:

Ross Jackson, CHAIRMAN

Agenda Item No. 1 PN 17-398 PC Meeting: 2-7-18

PLANNING COMMISSION STAFF REPORT

PROJECT TITLE	Preser	rve at the Parkway Residential Design Review
PROPOSAL	for 16 the Pr known	est for Residential Design Review Approval single-family residential units located within eserve at the Parkway Subdivision (formerly n as the Parkway Village H1 and H2 vision)
RECOMMENDED ACTION	Appro condit	ve, based upon findings and subject to ions
OWNER/APPLICANT		Development Company/Tim Lewis
	side of	44-acre project site is located on the north Silberhorn Drive, slightly southeast of the action of Golf Links Drive and Silberhorn
SITE CHARACTERISTICS	subdiv drivew	brity of the site improvements for the ision have been constructed including ay entrances, streets, curbs, gutters, lks, and underground utilities
GENERAL PLAN DESIGNATION	SFHD	(Single Family High Density)
ZONING DESIGNATION		3 (Parkway Specific Plan) with an underlying e of R-1/R-2 (Single-Family/Single Family ex)
ADJACENT LAND USES/ZONING	North:	Open Space (SP 93-3) with single-family residential development beyond
	South:	Silberhorn Drive with a future park site (SP 92-3) and single-family residential development beyond
	East:	Open Space (SP 92-3) with single-family residential development beyond

1

PREVIOUS ACTION

West: Open Space (SP 93-3) with single-family residential development beyond

Approval of the Parkway Specific Plan (SP 93-3) by the City Council on December 14, 1993, Approval of a Development Agreement with the Parker Development Company for the Parkway Specific Plan Area by the City Council on March 12, 1996, Approval of a Tentative Subdivision Map by the City Council on December 8, 2015, and Approval of a Tentative Subdivision Map Amendment by the City Council on November 14, 2017

FUTURE ACTION

APPLICABLE CODES

ENVIRONMENTAL REVIEW

Approval of a Final Map and Issuance of Building Permits

<u>FMC</u> 17.06, Design Review <u>Parkway Specific Plan and Design Guidelines (SP</u> <u>93-3)</u>

A Mitigated Negative Declaration and Mitigation Monitoring Program were previously approved for the Parkway Village H1 and H2 Subdivision project (PN 12-370) by the City Council on December 8, 2015 in accordance with the California Environmental Quality Act (CEQA)

ATTACHED REFERENCE MATERIAL

- 1. Vicinity Map
- 2. Approved Site Plan, dated September 11, 2015
- 3. Preliminary Master Plan Layout Exhibit, dated December 14, 2017
- 4. Building Elevations and Floor Plans, dated November 14, 2017
- 5. Color and Material Schemes, dated November 14, 2017
- 6. Color and Material Board, dated October 17, 2017 (Presented at Planning Commission Meeting)
- 7. Site Photographs

PROJECT PLANNER

Steve Banks, Principal Planner

BACKGROUND

In 1993, the City Council approved development of the 612-acre, mixed-use Parkway project, including the adoption of the Parkway Specific Plan and Design Guidelines. The Parkway Specific Plan, which established guidance and regulations, included development of 360-acres of residential development, 11.8-acres of community commercial uses, 6.4-acres of office uses, and 242-acres of open space including parkland. In 1998, the Parkway Specific Plan was amended for the Phase II portion of the project by reducing the number of single-family units, decreasing the number of tot lots, while increasing park acreage.

On December 8, 2015, the City Council approved a Tentative Subdivision Map for development of a 16-unit single-family residential subdivision project (Parkway Village H1 and H2 Subdivision) on a 5.44-acre project site located on the north side of Silberhorn Drive, slightly northwest of the intersection of Golf Links Drive and Silberhorn Drive. The approved development, which is divided into two distinct residential clusters (H1 and H2) that are connected by Silberhorn Drive, features 16 single-family residential lots that range from 7,332 to 11,729 square feet in size. Architectural details for the approved subdivision were not provided with the original development application; as a result, the applicant submitted the subject Design Review Application to the City on November 22, 2017.

On November 14, 2017, the City Council approved a Tentative Subdivision Map Amendment for revisions to the previously approved Tentative Subdivision Map conditions of approval for the Parkway Village H1 and H2 Subdivision project. The primary purpose of the Amendment was to update the conditions to appropriately and accurately reflect the transition of the project from a private, gated community to a public subdivision. Subsequently, the applicant proceeded with development of the required on-site and off-site improvements associated with the subdivision including construction of driveway entrances, streets, curbs, gutters, sidewalks, and underground utilities as well as the installation of a traffic signal at the intersection of Golf Links Drive and Silberhorn Drive. The aforementioned traffic signal is expected to be operational within the next month.

APPLICANT'S PROPOSAL

The applicant, Tim Lewis Communities, is requesting residential design review approval for 16 single-family residential units situated within the previously approved Preserve at the Parkway Subdivision (formerly known at the Parkway Village H1 and H2 Subdivision) project. Specifically, the applicant is requesting design review approval for four (4) individual master plans within the subdivision. The master plans include three (3) distinct California heritage-themed architectural styles (California Modern, Carmel Cottage, and Santa Barbara). The proposed master plans, which include a combination of one and two-story homes, range in size from 2,348 to 3,222 square feet (3BR/2BA to 4BR/3BA) and include an attached two-car garage. The three classic design themes are characterized by a variety of unique architectural elements including varied roof shapes and forms, covered entries, prominent entry features, varied window designs, and enhanced decorative elements. Proposed building materials include stucco, brick veneer, cultured stone veneer, horizontal siding, decorative trim, decorative Spanish tiles, decorative wood shutters, wood corbels, wrought-iron pot shelves, wood-paneled garage doors, and concrete roof tiles. In addition, there are nine distinct color and material alternatives available for each of the master plans resulting in 108 different visual expressions.

Architecture/Design

As described previously, the proposed project features three distinct architectural themes that have been chosen from the traditional heritage of California home styles including California Modern, Carmel Cottage, and Santa Barbara. The following is a description of each of the aforementioned architectural styles proposed for the Preserve at the Parkway Subdivision:

California Modern

The California Modern style of architecture represents a mixture of the best design elements of Prairie-style architecture blended with modern California design concepts. Bold in its expression, the California Modern architecture is well-known for its use of massing and hipped roof forms.

With a strong horizontal orientation, the form is articulated by rich wood tile, structured window patterns, and stone elements. Stucco is the primary building material, and is clean in its execution, allowing for the richness of its other building materials to define the vernacular. Overall, the California Modern style seamlessly blends modern aesthetics with architecture that is contextually authentic and dynamic.

Carmel Cottage

Mirroring Carmel by the Sea's French aesthetic established through its rows of quaint seaside boutiques, restaurants, and Cliffside custom residences, the Carmel Cottage architectural style invokes the allure of the place from which it takes its inspiration. The Carmel Cottage style features elegant expressions in a stately form, composed of hip roofs, structured fenestrations, and pure stucco masses. Arches accent entries and prominent window compositions, while limestone elements add further interest to the style, creating a strong impression at the street level. Perfectly capturing the seaside essence of Carmel by the Sea's French vernacular, the Carmel Cottage architectural style establishes a dignified and appealing aesthetic.

Santa Barbara

Reflecting a marriage of Spanish and Andalusian architectural styles, the Santa Barbara design reflects classic early California vernaculars with a refined degree of elegance. The architectural detailing is simplistic, expressed through minimal wrought iron, corbel details, and tile accents. Arches are used thoughtfully, in conjunction with squared fenestrations, to announce entries and create hierarchy. Building materials consist of a predominantly stucco façade with brick elements, and barrel "s" tile. Combined, the simplicity of its form and its authentic materials, establish an impression that is both appealing and quintessentially Californian.

The proposed project is located within the eastern portion of the Parkway Specific Plan Area, thus it is subject to the Parkway Specific Plan and Design Guidelines, which were approved by the City Council in 1993. The Design Guidelines are intended to establish and reinforce the neighborhood character of the Parkway Subdivision through the use of quality design, materials, and colors. The Design Guidelines provide the following design parameters to ensure high quality development:

- Building Elevations should utilize reveals, recesses and trim elements to maintain visual interest.
- Building Materials such as stucco, wood, stone, and masonry should be utilized as building or accent materials. Wood siding should be of high quality and not pressed plywood or particleboard. The use of cinder blocks and untreated concrete is highly discouraged.
- All residential buildings shall have roofs of wood, shake, clay, lightweight concrete tiles, slate or cementitious simulated slate with specific applications subject to the review and approval of the Architectural Review Committee. Highly flammable roofing materials are prohibited. Roofing materials should not produce glare.
- For structures adjacent to the Humbug-Willow Creek Parkway: The architectural theme should be natural or rustic. The colors of buildings should be of earth tones. Bright colors and glossy finishes are prohibited.

In reviewing the architecture and design of the project, staff determined that the design of the four proposed master plans (which also include three elevation plans, nine color and material alternatives, and 108 architectural and visual expressions) accurately reflect the level and type of high quality design features recommended by the Design Guidelines. Specifically, the master plans are responsive to views on all four building elevations and include a variety of unique architectural elements that create an interesting streetscape scene including: off-set building massing, a mixture of different roof forms, architectural projections, recessed second-story elements, decorative enhancements, and varied garage door designs.

The proposed building materials (stucco, brick veneer, cultured stone veneer, horizontal siding, decorative trim, decorative Spanish tiles, decorative wood shutters, wood corbels, wrought-iron pot shelves, wood-paneled garage doors, and concrete roof tiles) are consistent with the materials recommended by the Design Guidelines. In addition, the proposed project includes distinct (earth-tone) color schemes that will enhance the visual interest of each of the master plans. Taking into consideration the aforementioned architectural details, materials, and colors, staff has determined that the design of the master plans is consistent with the design principles established by the Design Guidelines. Staff forwards the following design recommendations to the Commission for consideration:

- 1. This approval is for four, one and two-story master plans (three building elevations with Nine color and material options and 108 visual expressions) for the Preserve at the Parkway Subdivision. The applicant shall submit building plans that comply with this approval and the attached building elevations dated November 14, 2017.
- 2. The design, materials, and colors of the proposed Preserve at the Parkway Subdivision single-family residential units shall be consistent with the submitted building elevations, materials samples, and color scheme to the satisfaction of the Community Development Department.
- 3. The Community Development Department shall approve the individual lot permits to assure no duplication or repetition of the same house, same roof-line, same elevation style, side-by-side, or across the street from each other.
- 4. All mechanical equipment shall be ground-mounted and concealed from view of public streets, neighboring properties and nearby higher buildings. For lots abutting the open space areas, mechanical equipment shall be located out of view from open space areas.
- 5. Decorative light fixtures, consistent with the Parkway Specific Plan and Design Guidelines, shall be added to the front and rear building elevation of each Master Plan to the satisfaction of the Community Development Department.
- 6. Preliminary landscape plans shall be consistent with tree, shrub, and groundcover recommendations of the Parkway Specific Plan and the Humbug-Willow Creek Design Guidelines.

7. A minimum of two trees (one street tree and one accent tree) shall be planted in the front yard of each residential lot within the subdivision. A minimum of three trees are required along the street-side of all corner lots. All front yard irrigation and landscaping shall be installed prior to a Building Permit Final.

These recommendations listed above are included in the conditions of approval presented for consideration by the Planning Commission (Condition No. 12).

ENERGY CONSERVATION

To reduce impacts in terms of energy and water consumption, the proposed project is required to meet the 2017 Title 24 Building Envelope Energy Efficiency Standards. The project will be allowed to achieve this performance standard through a combination of measures to reduce energy use for heating, cooling, water heating and ventilation. Because energy use for each different system type (i.e., heating, cooling, water heating, and ventilation) as well as appliances is defined, this method will also easily allow for application of individual measures aimed at reducing the energy use of these devices in a prescriptive manner.

ENVIRONMENTAL REVIEW

A Mitigated Negative Declaration and Mitigation Monitoring Program were previously approved for the Parkway Village H1 and H2 Subdivision project (PN 12-370) by the City Council on December 8, 2015 in accordance with the California Environmental Quality Act (CEQA). Staff has determined that no new impacts will result from development of the subject project that was not already considered with the previous approval. No further environmental review is required.

RECOMMENDATION/PLANNING COMMISSION ACTION

MOVE TO APPROVE THE DESIGN REVIEW APPLICATION FOR 16 SINGLE-FAMILY RESIDENTIAL UNITS AS ILLUSTRATED ON ATTACHMENTS 2 THROUGH 5 FOR THE PRESERVE AT THE PARKWAY SUBDIVISION PROJECT WITH THE FOLLOWING FINDINGS AND CONDITIONS (NO. 1-14).

GENERAL FINDINGS

- A. NOTICE OF HEARING HAS BEEN GIVEN AT THE TIME AND IN THE MANNER REQUIRED BY STATE LAW AND CITY CODE.
- B. THE PROJECT IS CONSISTENT WITH THE GENERAL PLAN OF THE CITY AND THE PARKWAY SPECIFIC PLAN.

CEQA FINDING

- C. A MITIGATED NEGATIVE DECLARATION AND MITIGATION MONITORING PROGRAM WERE PREVIOUSLY APPROVED FOR THE PARKWAY VILLAGE H1 AND H2 SUBDIVISION PROJECT (PN 12-370) BY THE CITY COUNCIL ON DECEMBER 8, 2015 IN ACCORDANCE WITH THE CALIFORNIA ENVIRONMENTAL QUALITY ACT (CEQA). NO NEW IMPACTS WILL RESULT FROM THIS AMENDMENT THAT WERE NOT ALREADY CONSIDERED WITH THE PREVIOUS APPROVAL, NO FURTHER ENVIRONMENTAL REVIEW IS REQUIRED UNDER CEQA.
- D. NONE OF THE CONDITIONS DESCRIBED IN SECTION 15162 OF THE CEQA GUIDELINES CALLING FOR THE PREPARATION OF A SUBSEQUENT ENVIRONMENTAL IMPACT REPORT HAVE OCCURRED.

DESIGN REVIEW FINDINGS

- E. THE PROJECT IS IN COMPLIANCE WITH THE GENERAL PLAN AND ANY APPLICABLE DESIGN GUIDELINES (PARKWAY SPECIFIC PLAN AND DESIGN GUIDELINES) AND ZONING ORDINANCES INCLUDING CONSISTENCY WITH CHAPTER 17.06 – DESIGN REVIEW.
- F. THE PROJECT PROVIDES COMPATIBILITY OF BUILDING MATERIALS, TEXTURES AND COLORS WITH SURROUNDING DEVELOPMENT AND CONSISTENCY WITH THE GENERAL DESIGN THEME OF THE NEIGHBORHOOD.

Submitted PAMJOHNS Community Development Director

CONDITIONS

See attached tables of conditions for which the following legend applies.

RES	PONSIBLE DEPARTMENT	WH	EN REQUIRED
CD	Community Development	I	Prior to approval of Improvement Plans
(P)	Planning Division	M	Prior to approval of Final Map
(E)	Engineering Division	В	Prior to issuance of first Building Permit
(B)	Building Division	0	Prior to approval of Occupancy Permit
(F)	Fire Division	G	Prior to issuance of Grading Permit
PW	Public Works Department	DC	During construction
PR	Park and Recreation Department	OG	On-going requirement
PD	Police Department		

		RESIDENTIAL DESIGN REVIEW		
	Mitigation Measure	Condition/Mitigation Measure	When	Responsible
_		The applicant shall submit final site development plans to the Community Development Department that shall substantially conform to the exhibits referenced below:	required	Department
		 Approved Site Plan, dated September 11, 2015 Preliminary Master Plan Layout Exhibit, dated December 14, 2017 Building Elevations and Floor Plans, dated November 14, 2017 Color and Material Schemes, dated November 17, 2017 Color and Material Board, dated October 17, 2017 	а	CD (P)(E)
	Σ)	This project approval is for the Preserve at the Parkway Subdivision Residential Design Review, which includes architectural and design details for 16 single-family residential units located within the Preserve at Parkway Subdivision (formerly known as the Parkway Village H1 and H2 Subdivision). Implementation of the project shall be consistent with the above-referenced items as modified by these conditions of anneval		
		Building plans shall be submitted to the Community Development Department for review and approval to ensure conformance with this approval and with relevant codes, policies, standards and other requirements of the City of Folsom.	В	CD (P)(E)(B)
Ω,		The project approvals granted under this staff report (Residential Design Review) shall remain in effect for one year from final date of approval (February 7, 2019). Failure to obtain the relevant building (or other) permits within this time period, without the subsequent extension of this approval, shall result in the termination of this approval.	В	CD (P)

<u>_</u>

		RESIDENTIAL DESIGN REVIEW		
	Mitigation Measure	Condition/Mitigation Measure	When	Responsible
4		The owner/applicant shall defend, indemnify, and hold harmless the City and its agents, officers and employees from any claim, action or proceeding against the City or its	main	Department
		agents, otneers or employees to attack, set aside, void, or annul any approval by the City or any of its agencies, departments, commissions, agents, officers, employees, or legislative body concerning the project. The City will promptly notify the		
		owner/applicant of any such claim, action or proceeding, and will cooperate fully in the defense. The City may, within its unlimited discretion, participate in the defense of any such claim, action or proceeding if both of the following occur:	ÐO	CD (P)(E)(B) PW, PR, FD, PD, NS
		 The City bears its own attorney's fees and costs; and The City defends the claim, action or proceeding in good faith 		
		The owner/applicant shall not be required to pay or perform any settlement of such claim, action or proceeding unless the settlement is approved by the owner/applicant.		
		DEVELOPMENT COSTS AND FEE REQUIREMENTS		
		The owner/applicant shall pay all applicable taxes, fees and charges at the rate and amount in effect at the time such taxes, fees and charges become due and payable.	B	CD (P)(E)
6.		If applicable, the owner/applicant shall pay off any existing assessments against the property, or file necessary segregation request and pay applicable fees.	В	CD (E)
7.		The City, at its sole discretion, may utilize the services of outside legal counsel to assist in the implementation of this project, including, but not limited to, draffing, reviewing and/or revising agreements and/or other documentation for the world. If the City		
		utilizes the services of such outside legal counsel, the applicant shall reimburse the City for all outside legal fees and costs incurred by the City for such services. The applicant may be required, at the sole discretion of the City Attorney, to submit a deposit to the	В	CD (P)(E)
		City for these services prior to initiation of the services. The applicant shall be responsible for reimbursement to the City for the services regardless of whether a deposit is required.		

 \sim

	and the second sec	RESIDENTIAL DESIGN REVIEW		
	Mitigation Measure	Condition/Mitigation Measure	When	Responsible
8		If the City utilizes the services of consultants to prepare special studies or provide specialized design review or inspection services for the project, the applicant shall	vedatted	Department
		reimburse the City for actual costs it incurs in utilizing these services, including administrative costs for City personnel. A deposit for these services shall be provided prior to initiating review of the Final Map, improvement plans, or beginning inspection, whichever is analyzed.	В	CD (P)(E)
9.		This project shall be subject to all City-wide development immost face unloss connect		
		by previous agreement. This project shall be subject to all City-wide development		
		initiated in the substitution of the substitution in the substitution of the substitut	ď	
		Humbug-Willow Creek Parkway, Light Rail, TSM, capital facilities and traffic impacts.	L C	
		1.00 Pureaty protest period for all fees, dedications, reservations or other exactions		
		fees shall be calculated at the fee rate in effect at the time of building permit issuance.		
10.		The owner/applicant agrees to pay to the Folsom-Cordova Unified School District the		
		f maximum tee authorized by law for the construction and/or reconstruction of school facilities. The applicable fee shall be the fee established by the School District that is in		
		effect at the time of the issuance of a building permit. Specifically, the owner/applicant	В	CD (P)
		agrees to pay any and all fees and charges and comply with any and all dedications or		
-		(commencing with Section 65970) of the Government Code: and Sections 65005		
		65995.5 and 65995.7 of the Government Code.		

С

		ion,)		ned	q	
ARCHITECTURE/SITE DESIGN REOLIREMENTS	Final exterior building and site lighting plans shall be submitted for review and	approval by Community Development Department for aesthetics, level of illumination,	glare and trespass prior to the issuance of any building permits. The exterior building	and site lighting will be required to achieve energy efficient standards by installing	high-intensity discharge (mercury vapor, high pressure sodium, or similar) lamps.	Lighting shall be equipped with a timer or photo condenser. Lighting shall be designed	to be directed downward onto the project site and away from adjacent properties and	public rights-of-way.
	11.							

	at		B CD (P) (B)	ß			s
The project shall comply with the following architecture and design requirements:	1. This approval is for four, one and two-story master plans (three building elevations with nine color and material options and 108 visual expressions) for the Preserve at the Parkway Subdivision. The applicant shall submit building plans that comply with this approval, the attached building elevations dated November 14, 2017.	2. The design, materials, and colors of the proposed Preserve at the Parkway Subdivision single-family residential units shall be consistent with the submitted building elevations, materials samples, and color scheme to the satisfaction of the Community Development Department.	3. The Community Development Department shall approve the individual lot permits to assure no duplication or repetition of the same house, same roof-line, same elevation style, side-by-side, or across the street from each other.	4. All mechanical equipment shall be ground-mounted and concealed from view of public streets, neighboring properties and nearby higher buildings. For lots abutting the open space areas, mechanical equipment shall be located out of view from open space areas.	5. Decorative light fixtures, consistent with the Parkway Specific Plan and Design Guidelines, shall be added to the front and rear building elevation of each Master Plan to the satisfaction of the Community Development Department.	6. Preliminary landscape plans shall be consistent with tree, shrub, and groundcover recommendations of the Humbug-Willow Creek Design Guidelines.	7. A minimum of two trees (one street tree and one accent tree) shall be planted in the front yard of each residential lot within the subdivision. A minimum of three trees are required along the street-side of all corner lots. All front yard irrigation and landscaping shall be installed prior to a Building Permit Final.
12.							

ß

	FIRE DEPARTMENT REOUIREMENT			
	The building shall have illuminated addresses visible from the street or drive fronting			
	the property. Size and location of address identification shall be reviewed and	В	FD	
	improved by the Fire Marshal.		ļ	-
~	POLICE/SECURITY REQUIREMENT			1
14.	The owner/applicant shall consult with the Police Department in order to incornorate all			1
	reasonable crime prevention measures. The following security/safety measures shall be			
	required:			
	• A security guard shall be on-duty at all times at the site or another approved	В	Ud	
	security measure shall be in place including but not limited to a six-foot security	1	1	
	fence shall be constructed around the perimeter of construction areas. (This			
	requirement shall be included on the approved construction drawings).			
	Security measures for the safety of all construction equipment and unit appliances			
	shall be employed.			
	• Landscaping shall not cover exterior doors or windows, block line-of-sight at			
	intersections or screen overhead lighting.			

Attachment 1

ŝ

Vicinity Map



Vicinity Map



Attachment 2

Approved Site Plan, dated September 11, 2015



The Parkway Lots H1 & H2 Overall Preliminary Landscape Plan Folsom, California


September 11, 2015

3



PRODUCED AND TALE TO LINES AND LOCATE AND LO







The MLA Group Limbuste Architecto & Marmass, mu. 1000 Print spice and such as the large stress of

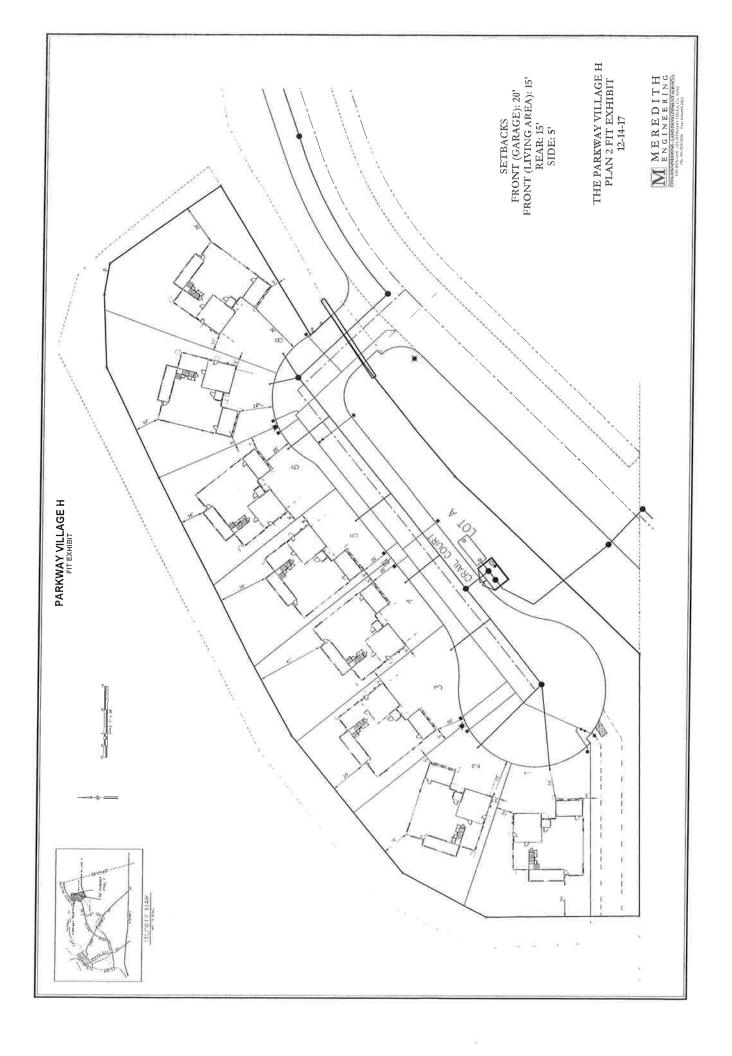
September 11, 2015

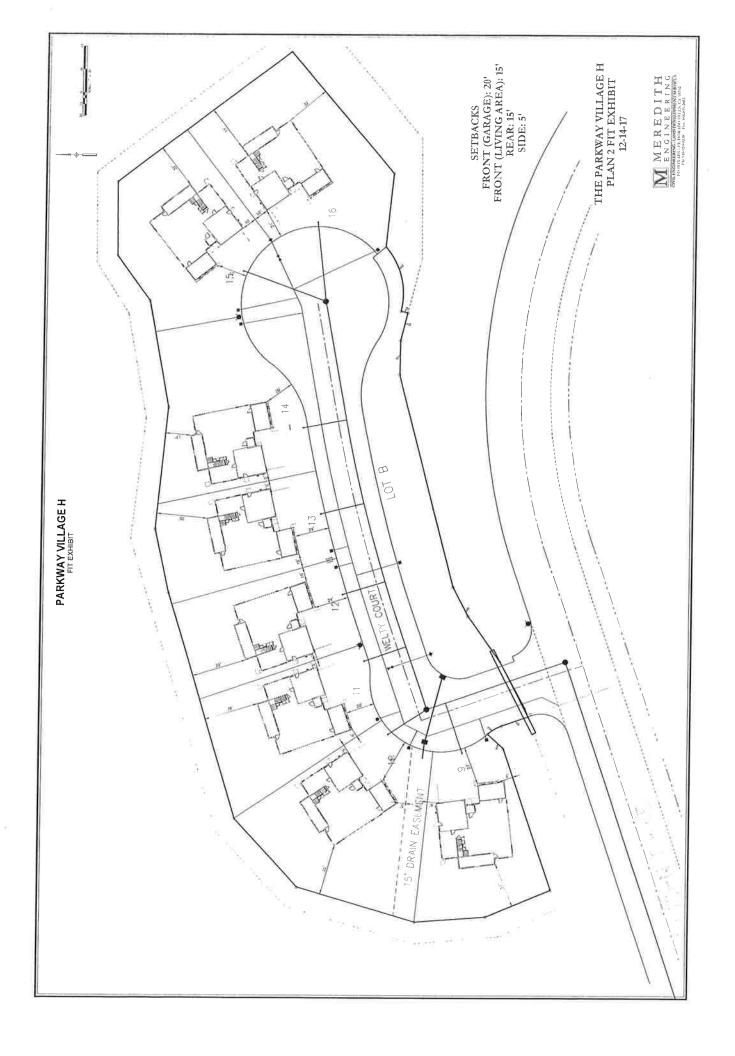
Ş



Attachment 3

Preliminary Master Plan Layout Exhibit Dated December 14, 2017





Attachment 4

Building Elevations and Floor Plans Dated November 14, 2017



SCALE: 94 =1-0

elevationA - SANTA BARBARA

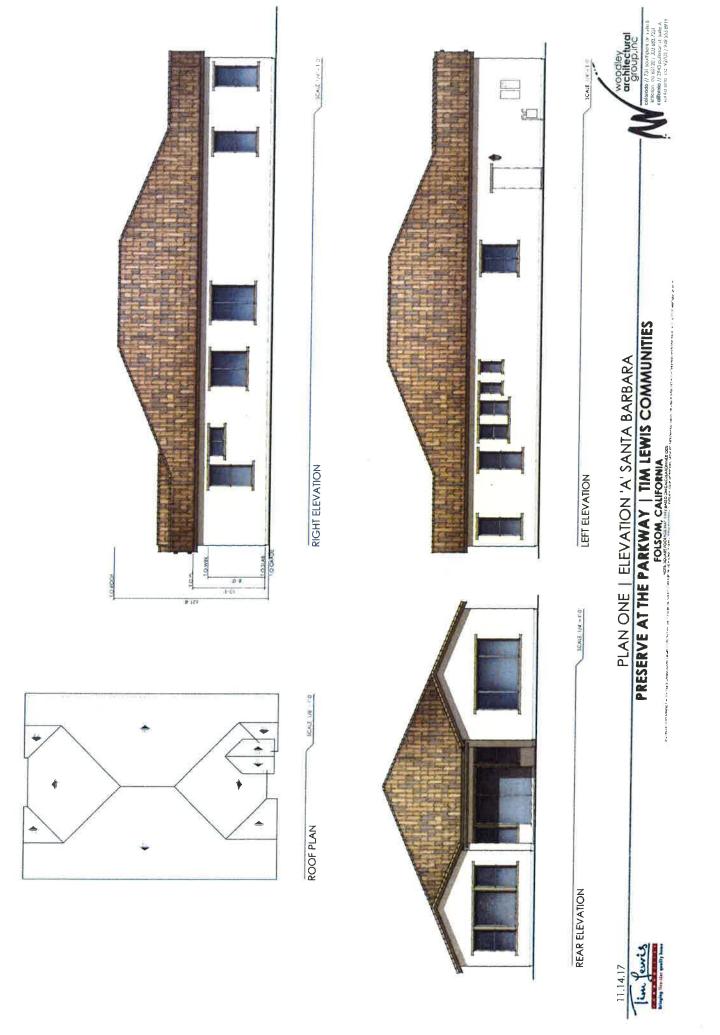


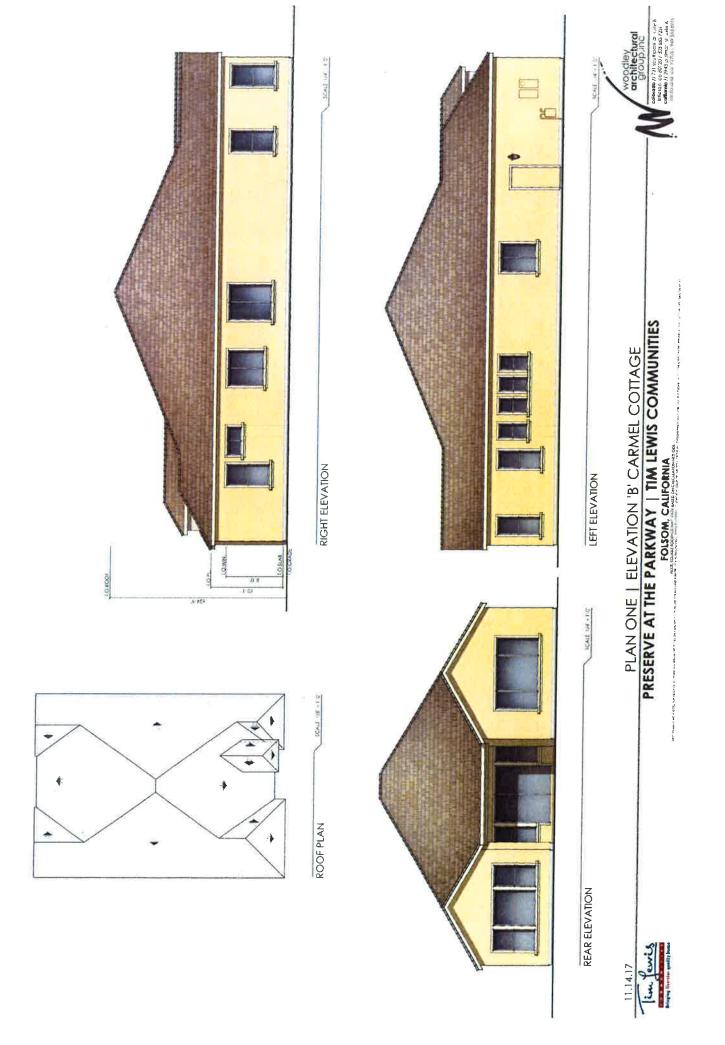
elevationB - CARMEL COTTAGE

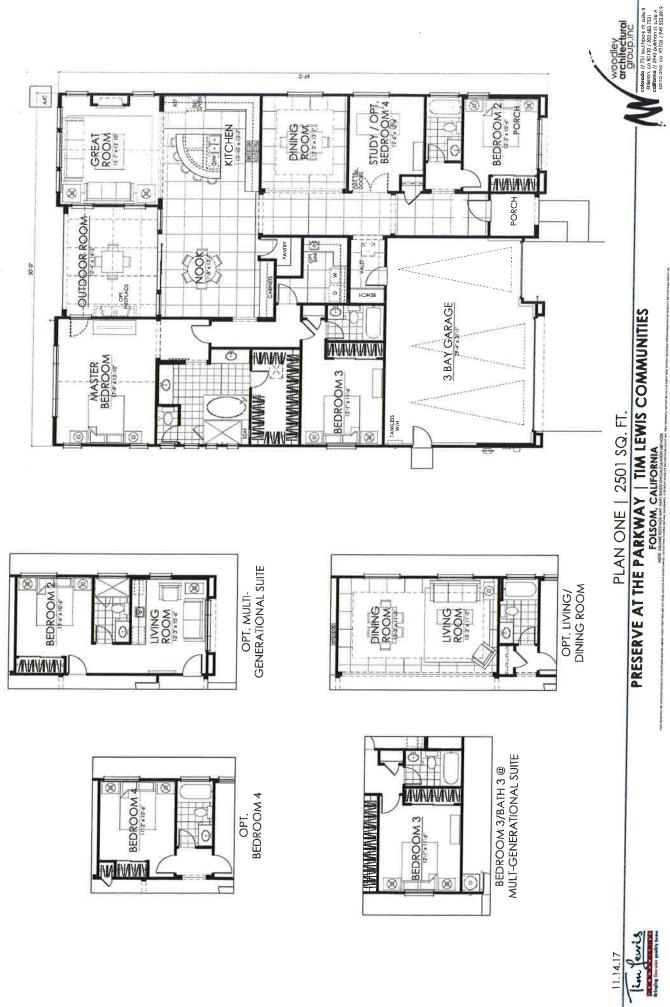




PLAN ONE | FRONT ELEVATIONS PRESERVE AT THE PARKWAY | TIM LEWIS COMMUNITIES









SCALE VE - 110

SCALE IVE -1 0

elevationA - SANTA BARBARA



elevationB - CARMEL COTTAGE

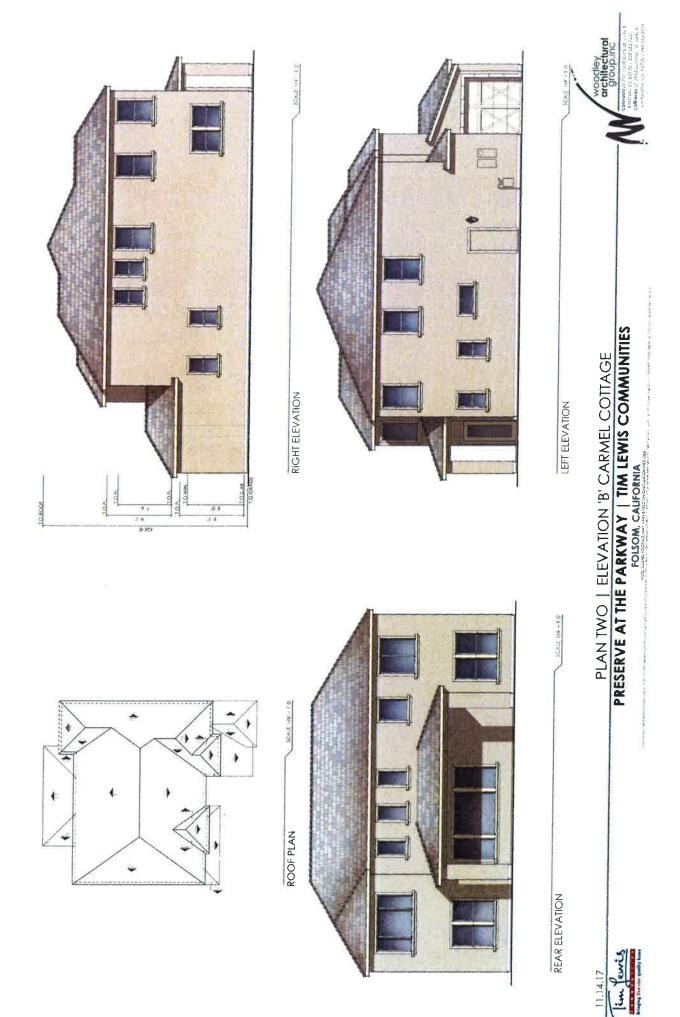


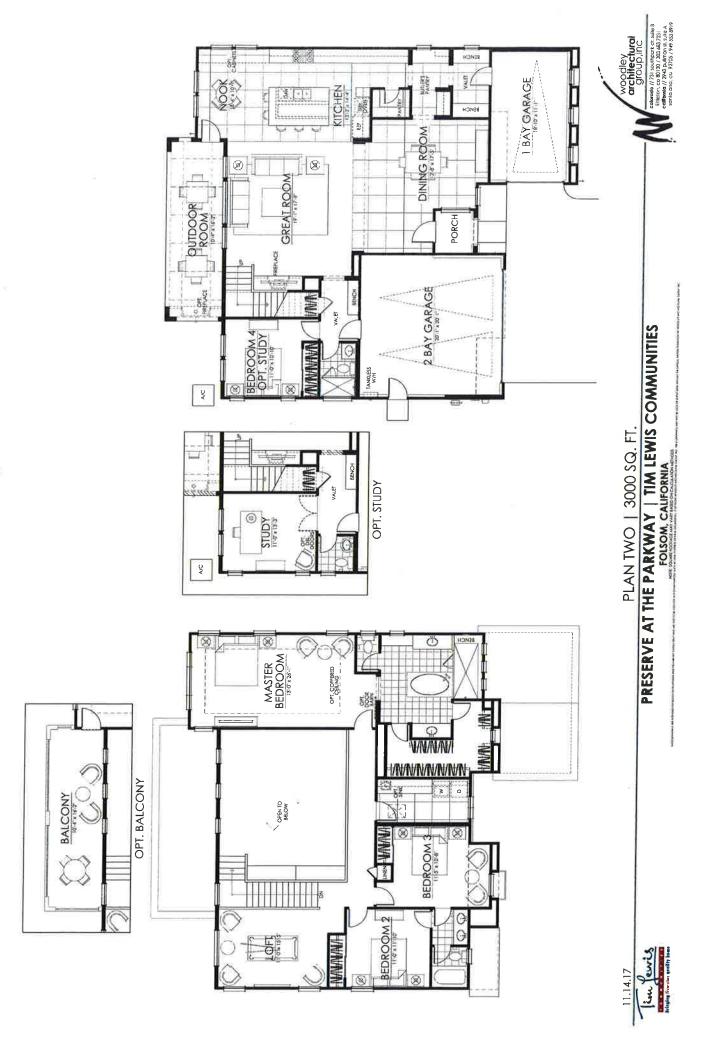


PLAN TWO | FRONT ELEVATIONS

PRESERVE AT THE PARKWAY | TIM LEWIS COMMUNITIES









SCASE: 1/4" + 1'0 elevationA - SANTA BARBARA



elevationC - CALIFORNIA MODERN 1CAUL 1/4 + 1-0

PLAN THREE | FRONT ELEVATIONS

FOLSOM, CALIFORNIA

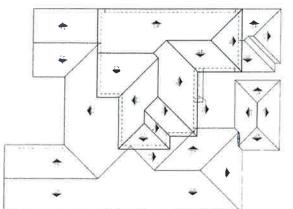


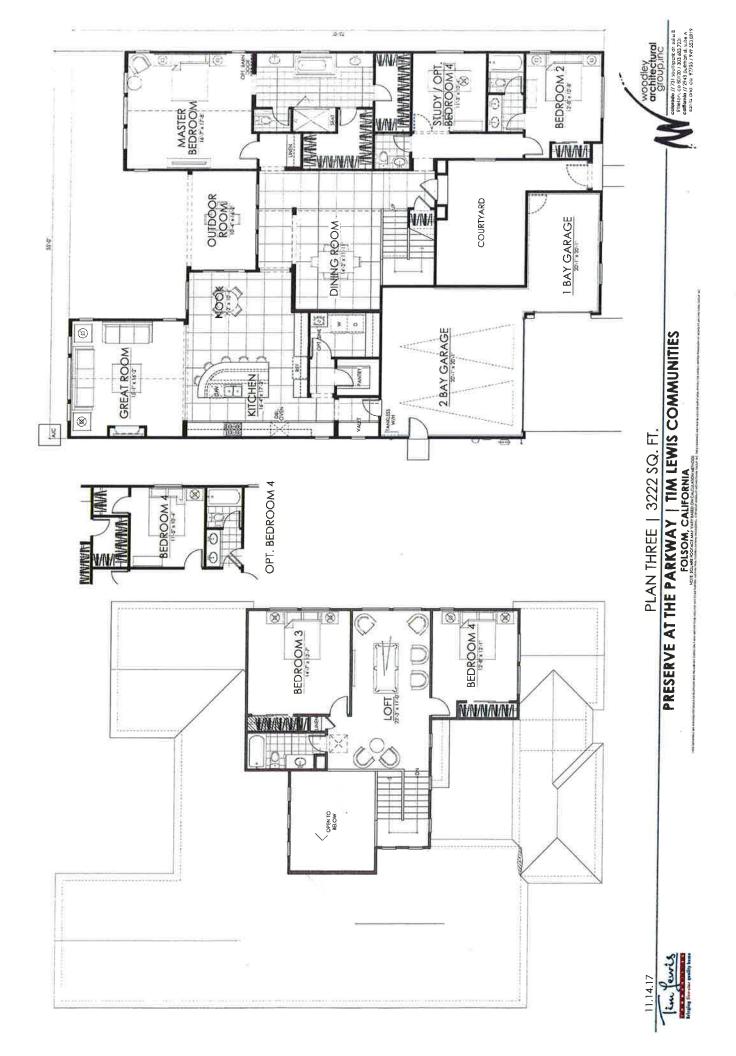














elevationA - SANTA BARBARA



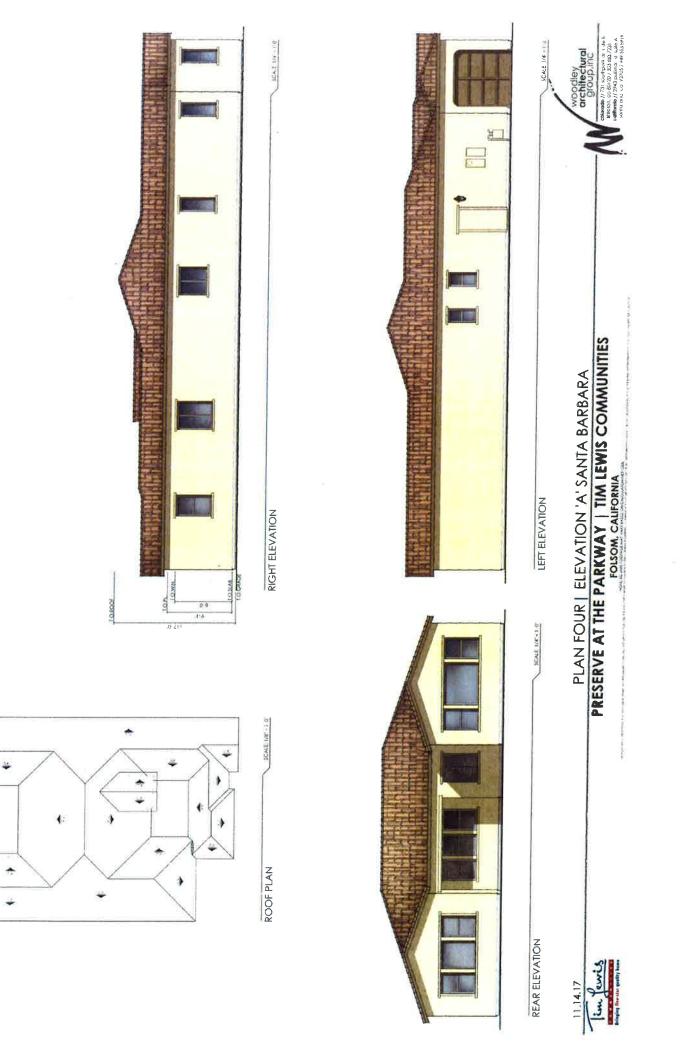
elevationC - CALIFORNIA MODERN

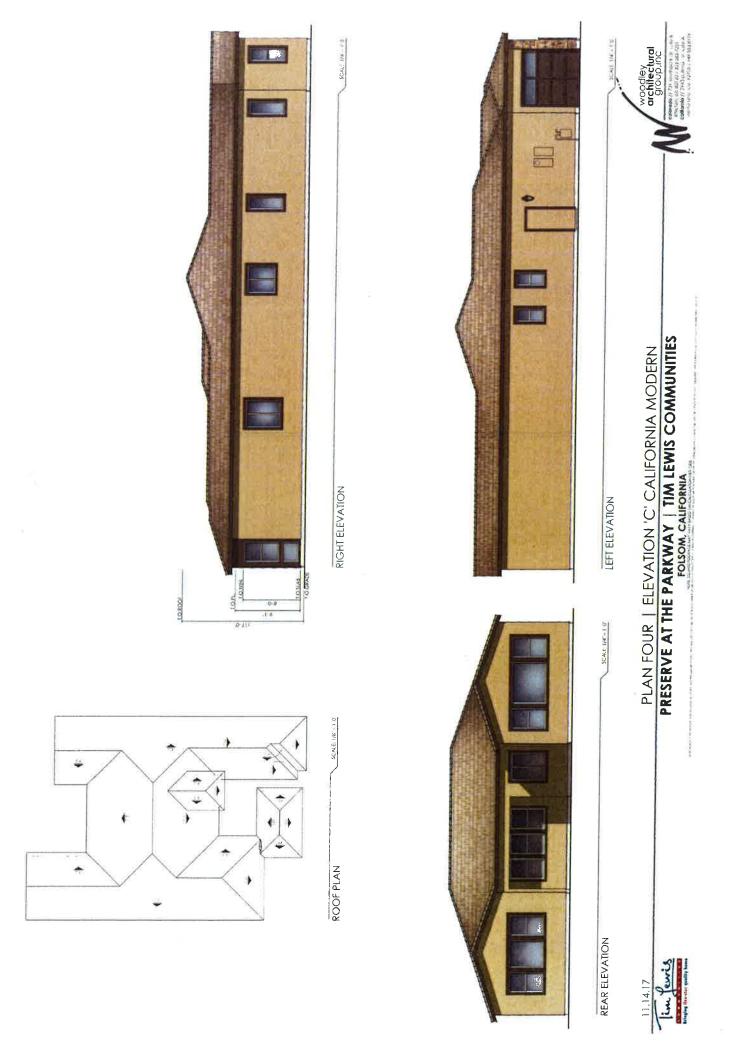


SCALE 1/K + FIT











MANAN

line fewers 11.14.17

Attachment 5

Color and Materials Schemes, dated November 14, 2017

é

Preserve at the Parkway

Exterior color schedule

	p		
	REVISIONS	11.14.17-REVISE COLORS	
	ORIGINAL DATE: 10.03.17		
Paint: Kelly Moore	Deco Tile: Rockmill Stone		
Roof:: Eagle Roofing	Grout: Orco		
Brick & Stone: El Dorado Stone	Pre-Cast: J Ginger		
A-Santa Barbara	Scheme 1	Scheme 2	Scheme 3
Roof Tile	SHC 8708	3646	3815
Capistrano Concrete "S" Tile	Del Oro Blend	Sunset Blend	Red Bluff Blend
Stucco	HLS4295-1	KM4542	KMW20-1
	Daisy White	Soft Doe Skin	Morning Moon
Omega #	1/4 12	1 1/2 20	1/2 14
Trim	KM5781-3	KM4543	36
	Light Truffle	Coffee Diva	Navajo
Fascia Garage Door	KM4582	KMA65	KM5786-5
	Beaver Pelt	Ground Bean	River Bank
Entry Door	KM4504	KM4945-3	KMA85-5
	Choco Loco	Secret Passageway	Finger Print
Decorative Tile: 6" x 6" Malibu Tile	FD 204A 🔀	FD 197 🏼	PD 22 🎉
Brick Veneer	Cassis	Brolio	Riverbed
	ModenaBrick	Roma Brick	Tundra Brick
Brick Grout	Light Khaki	Light Khaki	Light Khaki
Wrought Iron	KMA89-5	KMA89-5	KMA89-5
(Eggshell Finish)	Black Oak	Black Oak	Black Oak



Tim Lewis Communities

Preserve at the Parkway

Exterior color schedule

B-Carmel Cottage	Scheme 4	Scheme 5	Scheme 6
Roof Tile	4689	SCB8802	4690
	Brown Blend	Nantucket	Pewter Bronze
Stucco	HLS4207-2	KM4600	KMW48
	Champagne	Afternoon Tea	Whipped Cream
Omega #	3/4 A-118	3/8 236	10
Trim Fascia	KMWB-1	14	KM4931-3
Garage Door	Marshmallow	Frost	Catherdral Stone
Entry Door	KMA82	KMA68	KM5751-5
	Lamp Post	Leather Satchel	Coastline Trail
Shutters	KMA82	KMA68	KM5751-5
	Lamp Post	Leather Satchel	Coastline Trail
Pre-Cast	Linen	Linen	White
Stone Veneer-	Sanderling	Sanderling	Dove Tail
	Marquee 24	Marquee 24	Marquee 24
Stone Grout	OBP-Soft White	OBP-Soft White	OBP-Soft White



Preserve at the Parkway

Exterior color schedule

C- California Modern	Scheme 7	Scheme 8	Scheme 9
Roof Tile	4689	SCB 8802	4690
Bel Air Concrete Flat Tíle	Brown Blend	Nantucket	Pewter Bronze
Stucco	KM4544-3	KM4929	KM4647-2
	Hutchins Plaza	Warm Gray Flannel	Pony Tail
Omega #	1/4 409	5/8 69	1/2 221
4" Horizontal Siding	KM4519	KM4720-3	KM5779-3
	Turkish Coffee	Open Range	Eagle's Meadow
Trim	KM4512-5	KM5790	HLS4202-1
	Americano	Grapevine Canyon	Frank Lloyd White
Fascia	KM4512-5	KM5790	HLS4202-1
	Americano	Grapevine Canyon	Frank Lloyd White
Garage Door	KM4512-5	KM5790	KM5786-5
	Americano	Grapevine Canyon	River Bank
Entry Door	KM4512-5	KM5790	KM4791-5
	Americano	Grapevine Canyon	Duck Willow
Stone	Iron Mill	zinc	Madrona
	European Ledge	European Ledge	Coarse Cut
Stone Grout	Drystack	Drystack	Drystack

NOTES:

Paint finish to be flat unless noted otherwise.

All non-decorative items such as meter doors, non-decorative vents, downspouts are to be painted the same color as the surrounding color.

All metal roof vents to be painted to match the darkest color from the roofing blend.

Paint breaks to be turned and finished at inside corner unless noted otherwise.

Roof Tile contact: Michele Morse michelem@eagleroofing.com or 714.981.3605 Stone contact: Melissa Ayers melissa.ayers@hwstonedivision.com or 951.757.6261

Decorative Tile contact: Veronica Abbott 949-233-9133 or veronica A@rockmillstone.com

* Brick Grout Technique: Mortar to the face of the brick then sponged to reveal the sand.





Tim Lewis Communities

Name

Attachment 6

Color and Materials Board, dated October 17, 2017 (Presented at Planning Commission Meeting)









Attachment 7

Site Photographs





Agenda Item No. 2 PN 17-288 PC Meeting: 2-7-18

PLANNING COMMISSION STAFF REPORT

PROJECT TITLE	Russell Ranch Lots 24 through 32 Subdivision
PROPOSAL	Request for approval of a General Plan Amendment, Specific Plan Amendment, Design Guidelines Amendment, Large-Lot Vesting Tentative Subdivision Map, Small-Lot Vesting Tentative Subdivision Map, and Development Agreement Amendment for the development of a 389 unit residential subdivision (Russell Ranch Lots 24-32 Subdivision) and approval of an Addendum to the FPASP EIR/EIS and the Russell Ranch EIR
RECOMMENDED ACTION	Approve, based upon findings and subject to conditions of approval.
OWNER/APPLICANT	The New Home Company, TNHC Russell Ranch LLC Bonnie Chiu, Representative
LOCATION	The entire Russell Ranch project site is located south of U.S. Highway 50, west of the El Dorado County/eastern city limit line, north of White Rock Road and east of Placerville Road. Lots 24 through 32 are located along the southeastern boundary of the FPASP, immediately south of the Folsom Heights Project and east of Placerville Road.
SITE CHARACTERISTICS	The Russell Ranch project site is situated at the base of the Sierra Nevada foothills. The topography is rolling hills ranging from approximately 450 feet above mean sea level to more than 790 feet above mean sea level (some of the highest in the county). A portion of Alder Creek traverses the site. Historically, the site has been used for grazing, farming, and mining and is currently vacant except for the four existing telecommunication facilities. The majority of the site is covered in annual non- native grassland and native flowers. Freshwater wetlands do occur on the site.

GENERAL PLAN DESIGNATIONS	Existing: SF (Single Family Residential) SFHD (Single Family High Density) OS (Open Space)
SPECIFIC PLAN DESIGNATIONS	Existing: SF (Single Family) SFHD (Single Family High Density) OS Open Space
ADJACENT LAND USES/LAND USE DESIGNATIONS	North: Undeveloped property and the balance of Russell Ranch. Property is designated Single Family Residential and Open Space.
	South: Undeveloped property designated Agriculture across White Rock Road.
	East: Undeveloped property designated Single Family and Open Space
	West: Undeveloped property designated Single Family High Density Residential, Public, and Public/Quasi-Public and Open Space
PREVIOUS ACTIONS	 Local Agency Formation Commission approval of Sphere of Influence Amendment in 2001 Measure W approved by the Voters in 2004 Local Agency Formation Commission approval of Annexation of 3500 acres to Folsom in 2011
	 Approval of Folsom Plan Area Specific Plan in 2011 Marc 12, 2015 Costi Faction of FUE for the

- May 12, 2015 Certification of EIR for the . Russell Ranch Project
- May 12, 2015 approval of GPA, SPA, PD and Large and Small Lot Subdivision ٠ Maps (for Phases 1-3), Inclusionary Housing Agreement, and Development Agreement for 878 lots (Russell Ranch)
- February 26, 2016 Capital Southwest Connector Agreement Recorded June 28, 2016 approval of Amended Large and Small Lot Tentative •
- .

	Subdivision Maps for 852 lots (Russell Ranch, Phases 1-3)
FUTURE ACTIONS	Recordation of Final Subdivision Maps
	Approval of Improvement Plans
	Issuance of Grading and Building Permits
	Approval of Inclusionary Housing Agreement
APPLICABLE CODES	FMC 16.00, Subdivisions
	<u>FMC</u> 17.37, Specific Plan District
	FMC 17.38, Planned Development District
	Folsom Plan Area Specific Plan (FPASP)
	California Subdivision Map Act
	Resolution No. 2370, Development Agreements
ENVIRONMENTAL REVIEW	An Addendum to the Russell Ranch
	Environmental Impact Report and the Folsom
	Plan Area Environmental Impact
	Report/Environmental Impact Statement has
	been prepared for this project in accordance

ATTACHED REFERENCE MATERIAL

- 1. Vicinity Map
- 2. FPASP Development Activity Bar Chart, dated January 17, 2018
- 3. General Plan Amendment Exhibit, dated January 26, 2018
- 4. Trail System Modification Exhibit, dated January 26, 2018
- 5. Specific Plan Amendment Exhibit, dated January 26, 2018
- 6. Large-Lot Vesting Tentative Subdivision Map, dated January 4, 2018
- 7. Small-Lot Vesting Tentative Subdivision Map, dated January 24, 2018
- 8. Preliminary Grading Plan dated January 24, 2018
- 9. Preliminary Utility Plan dated January 24, 2018
- 10. Village 5 Small-Lot Vesting Tentative Subdivision Map, dated January 24, 2018
- 11. Village 5 Preliminary Grading Plan, dated January 24, 2018
- 12. Village 5 Preliminary Utility Plan, dated January 24, 2018
- 13. Initial Design for Empire Ranch Road/White Rock Road Interchange, dated January 24, 2018
- 14. Phase 1 of the Capital Southeast Connector, dated January 24, 2018
- 15. White Rock Road (Future Capital Southeast Connector), dated January 24, 2018
- 16. Conceptual Phasing Plan, dated January 29, 2018
- 17. On-Site and Off-Site Infrastructure Phasing Plan, dated January 29, 2018
- 18. Measure W Open Space Exhibit, dated January 26, 2018
- 19. Russell Ranch Design Guidelines Addendum, dated December 2017
- 20. Amendment No. 2 to the First Amended and Restated Development Agreement
- 21. Capital Southeast Connector Agreement and Confirmation Letter
- 22. Russell Ranch Land Use Comparison Table (2011 to 2018)
- 23. Site Photographs
- 24. Environmental Checklist and Addendum, dated January 23, 2018

PROJECT PLANNER

Steve Banks, Principal Planner

with the California Environmental Quality Act

BACKGROUND

The approved Folsom Plan Area Specific Plan ("FPASP") currently includes 11,337 residential units at various densities, commercial, industrial and open space designations. The Russell Ranch project is a 437.6-acre portion of the FPASP.

On May 15, 2015, the City Council approved the first entitlements for the Russell Ranch project, which included a General Plan Amendment, a Rezone/Specific Plan Amendment, a Large Lot Vesting Tentative Subdivision Map, a Small-Lot Vesting Tentative Subdivision Map, Planned Development Permit and Design Guidelines, Conditions of Approval, an Affordable Housing Plan and Agreement, and an Amended and Restated Development Agreement ("the 2015 Entitlements"). Along with the 2015 Entitlements, the City Council certified an Environmental Impact Report that analyzed impacts for 879 single-family units. The City Council approved small lot maps only for Phases 1-3 of the Russell Ranch project. At the time of approval of the Small Lot Vesting Tentative Subdivision Map in 2015, the Applicant and the City agreed that the mapping of Phase 4 would be deferred, pending resolution of the final alignment of the Capital Southeast Connector, which would affect the design of Phase 4. The Connector alignment was confirmed in 2016, and the applicant and the Capital Southeast Connector Joint Powers Authority entered into a Right of Way Agreement related to dedication and reservation of right of way for that regional transportation facility. This action allowed the applicant to proceed with design of Phase 4 small lot maps, which is included in this application.

In June of 2016, the City Council approved an Amended Vesting Large Lot and Small Lot Tentative Maps, which included a total of 852 lots, still limited to the first three phases of the project. Since then, the applicant has recorded the Large-Lot Tentative Subdivision Map that was approved in 2016 and created the large parcels that are the subject of this entitlement.

This application completes the entitlements for what has been previously referenced as "Phase 4" (<u>i.e.</u>, the portion of the Russell Ranch project affected by the Capital Southeast Connector) and seeks additional amendments to the land use plan approved in 2016.

APPLICANT'S PROPOSAL

The applicant, The New Home Company, is requesting approval of a General Plan Amendment for a portion of the Russell Ranch project to re-designate the land uses for 135.1 acres (otherwise known as Russell Ranch Lots 24 through 32) as follows:

LAND USE	EXISTING ACRES	PROPOSED ACRES
Single Family Residential (1-4 du/ac)	33.9	0.0
Single Family High Density Residential (4-7 du/ac)	38.2	61.8
Multifamily Low Density Residential (7-12 du/ac)	0.0	11.9
Public/Quasi Public	0.1	0.1
Non Measure W Open Space (Slope)*	11.3	0.0
Open Space (Measure W)	40.9	40.9
Open Space (Empire Ranch Road Interchange)	0.0	3.9
Circulation (Road, Streets, Etc.)	10.7	16.5
TOTAL	135.1	135.1

* While the acreage of the Open Space (Slope), which is Non-Measure W open space, appears to be eliminated, these slopes still exist where single-loaded streets are still proposed as shown on Small-Lot Vesting Tentative Subdivision Maps. These areas are simply no longer shown as a separate land use, which is consistent with the City's more recent approvals in the Folsom Plan Area. In addition, there are 12.8-acres of landscaped area within the project site that are not and never have been counted as Measure W Open Space.

The applicant is seeking approval of a Specific Plan Amendment to re-designate the land uses commensurate with the proposed General Plan land uses (as shown in table above), as well as, an increase in the overall number of permitted dwelling units in the FPASP; a Large-Lot Vesting Tentative Subdivision Map to reconfigure the shape of the parcels in phase 3 and create the parcels in phase 4; and a Small-Lot Vesting Tentative Subdivision Map that will create the following residential lots as shown in the following table;

Large Lot/ Village No.	Land Use	Proposed Number of Lots	Proposed/ Allowable Density
1	Single Family High Density Residential (55' x 105'/Active Adult)	33	5.1/4-7
2	Single Family High Density Residential (55' x 105'/Active Adult)	79	4.6/4-7
3	Single Family High Density Residential (50' x 105')	63	4.7/4-7
4	Single Family High Density Residential (50' x 90'/Active Adult)	96	6.4/4-7
5	Multifamily/Townhouses Low Density Residential	118	9.5/7-12
TOTAL		389	

The applicant is also seeking approval of an Amendment to the Development Agreement between The New Home Company and the City of Folsom (Amendment No. 2 to the First Amended and Restated Tier 1 Development Agreement). In addition, the applicant is requesting approval of an Amendment to the previously approved Russell Ranch Design Guidelines. It is important to note that an Inclusionary Housing Plan and Inclusionary Housing Agreement have previously been approved and recorded for the overall Russell Ranch Subdivision project, thus these documents are not included with the subject application.

GENERAL PLAN AMENDMENT/SPECIFIC PLAN AMENDMENT

The applicant is seeking approval of a General Plan Amendment and a Specific Plan Amendment to change the land use designations for Phases 3 and 4 of the Russell Ranch subdivision from predominately Single Family Residential, Single Family High Density Residential and Open Space to Single Family High Density, Multifamily Low Density Residential and Open Space. The applicant has performed additional market analysis since the last Russell Ranch entitlement was approved in 2016 and has determined that there is a need for Active Adult (Age Restricted/55+) Detached Single Family Residential units and Multifamily Low Density townhome style product in the Folsom area.

When the initial Folsom Plan Area Specific Plan (FPASP) and its commensurate General Plan Amendment were approved in 2011, each property in the plan area was allocated a portion of the 10,210 planned dwelling units, The Russell Ranch property was allocated 1,143 dwelling units. Subsequently in 2015, a Vesting Tentative Subdivision Map and related entitlements were approved for three of the four phases. Although the full unit count for Russell Ranch was not approved in 2015, the Russell Ranch Environmental Impact Report analyzed impacts for 879 units. Of the 879 units, the 2015 Entitlements included maps for 828 units.

The applicant returned in 2016 for a revised Large-Lot and Small-Lot Tentative Subdivision Map. The approval of the 2016 revised Large Lot and Small Lot Tentative Subdivision Map changed the unit count for Russell Ranch to 903, as follows: 828 approved units, 51 units allocated to "Phase 4", and an addition of 24 units from a boundary line adjustment with another property owner. Currently, the applicant proposes to change the land use configurations and designations resulting in 124 additional dwelling units above the current allocation, making the new proposed total allocation of residential units to Russell Ranch of 1,027. This unit count is still below the original allocation to the Russell Ranch project of 1,143 dwelling units.

When the Folsom Plan Area Specific Plan was originally approved in 2011, it included a policy to cap the number of residential units at 10,210 plan wide. Over the course of the last 7 years, several projects have been entitled resulting in changes to the policy thereby making the current overall residential cap 11,337 (Refer to the Bar Chart on Attachment 2 to see the course of changes). While other developments within the FPASP have increased from the original units designated in the Specific Plan, the Russell Ranch project remains below the original allocation for this portion of the FPASP area. At the same time, there has been a significant reduction in the amount of retail commercial land area within the Plan Area, which has resulted in a decrease of 1,445,710 square feet of commercial building area.

The City of Folsom General Plan outlines a number of goals, policies, and implementation programs designed to guide the physical, economic, and environmental growth of the City. State law requires the Folsom Plan Area Specific Plan to be consistent with the General Plan including its goals and policies. The proposed project is consistent with the General Plan goals and policies as well as the Folsom Plan Area Specific Plan objectives and policies as outlined and discussed below:

RELEVANT GENERAL PLAN GOALS AND POLICIES

GP GOAL 1 (Land Use)

To retain and enhance Folsom's quality of life, separate identify, and sense of community.

GP POLICY 1.1

New development shall preserve and/or enhance to the maximum degree feasible, the existing natural vegetation, landscape features, and open space consistent with the Goals and Policies of this plan.

The Russell Ranch Lots 24 through 32 Subdivision project is consistent with this policy in that 44.8 acres of open space and 1-acre of private parkland area are being provided. The location and amount of open space provided by the proposed project is consistent with the open space requirements of the Folsom Plan Area Specific Plan as well as the open space requirements (30% open space requirement) established by Measure W for the Plan Area. The proposed project also includes 12.8-acres of landscaping interspersed throughout the

residential portions of the project site, further ensuring consistency with General Plan Policy 1.1.

GP GOAL 2 (Land Use)

To ensure that the City exercises appropriate controls over the planning process.

GP POLICY 2.3

General Plan Amendments may be approved when the applicant has successfully indicated substantial benefit could be derived from the project.

The Russell Ranch Lots 24 through 32 Subdivision project is consistent with this policy in that the subdivision includes the introduction of two residential product types (age-restricted single-family units and multi-family townhome units) that are generally underrepresented within the community. Specifically, the project includes 208 age-restricted single-family residential units (Villages 1, 2, and 4) and 118 multi-family townhome units (Village 5). The development of the aforementioned unit types represents a substantial benefit to the community in that it will provide additional unique housing opportunities for existing and future residents.

GP GOAL 8 (Land Use)

To allow a variety of housing types which provide living choices for Folsom residents.

GP GOAL 1 (Housing):

To provide an adequate supply of suitable sites for the development of a range of housing types to meet the housing needs of all segments of the population.

GP POLICY 8.2

In order to promote a more diverse housing stock and to allow for a greater mix of compatible densities, two residential density ranges shall be established and applied to various residential areas. Examples of these housing types are defined in Figure 21-5 of the General Plan.

The Russell Ranch Lots 24 through 32 Subdivision project is consistent with this policy in that the subdivision includes development of single-family detached homes, which are one of the five permitted housing types identified within General Plan Figure 21.5. Of particular note, 208 of the units will be designated solely for Active Adults (55+Years Old), providing a unique housing type not prevalent in Folsom. Multifamily Low Density (MLD) will also be provided that will accommodate attached single-family residential units and/or attached multi-family residential units, both of which are permitted housing types.

GP POLICY 8.4

<u>All residential development or residential portions of multi-use developments shall contain</u> <u>a minimum of 30% of the land in natural or improved open space, exclusive of roadways</u> <u>and parking lots.</u>

As part of a master planned community, the Folsom Plan Area Specific Plan (FPASP) has provided 30 percent of the land within the Plan Area as natural open space. While not required on a project-specific basis, the Russell Ranch Lots 24 through 32 Subdivision project includes approximately 44.8-acres of natural or improved open space and landscaped areas, which are allocated towards the 1,067-acres of required open space provided within the Folsom Plan Area. It should be noted that the FPASP has provided 30 percent open space as shown on Table 4.1 of the FPASP.

GP POLICY 8.5

Sufficient off-street parking for residents shall be included in the design of all residential projects.

The Russell Ranch Lots 24 through 32 Subdivision project is consistent with this policy in that two off-street parking spaces will be provided for each single-family residential unit, including the units in the Multifamily Low Density (MLD) designation. In addition, 0.8 on-street parking space will be provided for each MLD residential unit, thereby affording additional parking opportunities for residents and guests, thus meeting the parking requirements previously approved by the Russell Ranch Design Guidelines. Parking consistency for multi-family developments within the project area will be evaluated on a case-by-case basis throughout the development review process.

SPECIFIC PLAN CONSISTENCY

SP OBJECTIVE 4.2 (Land Use)

Locate commercial centers, public buildings, parks, and schools within walking distance of residential neighborhoods.

SP OBJECTIVE 4.3 (Land Use)

<u>Provide open space areas for preservation and conservation of natural features, for limited</u> recreational facilities and to provide visual relief.

SP OBJECTIVE 4.4 (Land Use)

Provide required park sites throughout the Plan Area that are linked by sidewalks, bike paths, and trails to promote pedestrian and bicycle usage.

SP OBJECTIVE 4.5 (Land Use)

Provide required school sites within walking distance of residential neighborhoods in the Plan Area to accommodate the needs of future residents.

SP OBJECTIVE 4.6 (Land Use)

<u>Provide a public transit corridor that connects transit-oriented developments of higher</u> density residential uses to commercial, light industrial/office park, and offices uses and offers opportunities for regional transit connections.

SP POLICY 4.1

<u>Create pedestrian-oriented neighborhoods through the use of a grid system of streets</u> where feasible, sidewalks, bike paths and trails. Residential neighborhoods shall be linked, where appropriate, to encourage pedestrian and bicycle travel.

The Russell Ranch Lots 24 through 32 Subdivision project is based on street system that has been designed to provide optimal connectivity between the residential, open space, park, and school land uses within the project area. The roadway network is interlinked by

a combination of arterial streets, urban street, collector streets, and residential streets. Biking and walking with the project area is facilitated by a series of Class I bicycle paths, Class II bicycle lanes, street-separated sidewalks, street-attached sidewalks, open space trails, and pathway connections.

The Russell Ranch Lots 24 through 32 Subdivision project has an extensive planned trail system that is linked to and consistent with the overall trail system within the Folsom Plan Area Specific Plan. At the recommendation of the Parks and Recreation Director, additional enhancements and connections have been made to the Folsom Plan Area Specific Plan Master Trail System that will result in better connectivity around the open space areas. Attachment No. 4 shows the proposed Class I trail additions associated with the project and the connections to the resulting Class I Trail System for the entire Folsom Plan Area Specific Plan.

SP POLICY 4.2

<u>Residential neighborhoods shall include neighborhood focal points such as schools, parks, and trails</u>. Neighborhood parks shall be centrally located and easily accessible, where appropriate.

The Russell Ranch Lots 24 through 32 Subdivision project features one private park, one private recreational facility and trails within the open space areas. The private park is located in the center of the Multifamily Residential project and will provide a recreational opportunity for the residents of the project. The private recreational amenity will serve the Active Adult residents in Phases 1, 2, and 4. The project includes a Class I Trail System that provides connectivity between the open space areas and the surrounding residential development.

SP POLICY 4.3

<u>Residential neighborhoods that are directly adjacent to open space shall provide at least</u> two defined points of pedestrian access into the open space area.

The Russell Ranch Lots 24 through 32 Subdivision project includes pedestrian access points to the open space areas. A Class One trail will connect Crimson Leaf Drive to Silent Grove Drive. Trails bound the edges of all main arterials and connector streets which border the open space.

SP POLICY 4.4

<u>Provide a variety of housing opportunities for residents to participate in the home-</u> ownership market.

The Folsom Plan Area Specific Plan provides home ownership opportunities within the SFHD (Single-Family High Density) and MLD (Multi-Family Low Density) land use designated areas. Residential development in the MLD (Multi-Family Low Density) land use categories may provide rental opportunities; however home ownership may also be accommodated in 'for sale' condos, townhomes, etc. at the time of development of these particular parcels. The applicant proposes to construct for for-sale units on all of the proposed lots. The Russell Ranch Lots 24 through 32 Subdivision project is consistent with this policy in that it will provide home ownership opportunities within the SFHD and MLD –designated parcels.

SP POLICY 4.6

As established by the Folsom Plan Area Specific Plan, the total number of dwelling units for the Plan Area shall not exceed 11,337. The number of units within individual land use parcels may vary, so long as the number of units falls within the allowable density range for a particular land use designation.

There have been a number of Specific Plan Amendments approved by the City Council within the Folsom Plan Area (Attachment 2), which have led to an increase in residentially zoned land and a decrease in commercially zoned land. As a result, the total number of residential units within the Plan Area has increased from 10,210 to 11,337. This proposal will add an additional 124 units. In addition, there has been a significant reduction in the amount of retail commercial land area within the Folsom Plan Area, which has resulted in a decrease of 1,445,710 square feet of commercial building area.

The various Specific Plan Amendment EIRs/Addendums analyzed impacts from the conversion of the commercial lands to residential lands; impacts and associated mitigations measures can be found in the individual project-specific environmental documents. The increase in population was analyzed and can be accommodated in the excess capacity of the school sites provided in the Plan Area. Where additional units/population created justification, park in-lieu fees are required to be paid by individual project(s), as required by the project(s) conditions of approval in order to help fund construction of parks designated in the Folsom Plan Area Specific Plan. In addition, the conversion of the commercial acreage to residential land uses caused no impact on the overall residential density of the Plan Area.

With the applicant's proposed land use changes, the new residential dwelling unit cap would be 11,461 residential units and the new policy 4.6 language would read as follows:

Policy 4.6:

As established by the FPASP, the total number of dwelling units for the Plan Area is 11,461 and the total commercial square footage is 2,788,844. The number of units within individual residential land use parcels may vary, so long as the number of dwelling units falls within the allowable density range for a particular land use designation. For purposes of CEQA compliance for discretionary projects, the combination of the total maximum number of residential units and commercial square footage analyzed in the Folsom Plan Area Specific Plan Environmental Report/Environmental Impact Statement (SCH#200092051) shall not be exceeded without requiring further CEQA compliance.

With the increase in the number of residential dwelling units, it could be reasonably assumed that there would be increased population, traffic, and water consumption. As stated earlier, the total increase in units for the proposed Russell Ranch Lots 24 through 32 subdivision is 124 additional units.¹ The unit mix is proposed to change to 118 are townhouse units, 63 market rate single-family units, and 208 active adult single-family units. While the market rate single-family units create the typical and expected impacts

¹ The impacts are derived from the increased units, not the total units in the proposed amendments. This is because there are already units approved for all but "Phase 4" of the Russell Ranch project.

as have been previously analyzed, the townhouse style units and the Active Adult units do not.

Population

Over the years, the US census has produced a persons per household figure that has been used by the City for a variety of purposes, most importantly the General Plan. At this time, the average persons per household in Folsom is 2.9. Using this number multiplied by the number of new dwelling units constructed each year is how the total population for Folsom is determined in between census years. Of course, 2.9 persons per household includes households with children. The applicant is proposing a project where the households are limited to adults over the age of 55. Therefore, there are no children or young adults living in that portion of the project resulting in no impacts to schools. The resulting persons per household number Active Adult/age restricted dwelling units is somewhere between 1.8 and 2.0 (based upon the research provided for the addendum, which is consistent with the U.S. Census Data). Therefore, the resulting population in the subdivision is less than that if it were a market rate project (see table below).

	Resulting Population
208 Active Adult Lots	416
208 Market Rate Lots	603.2

Traffic

Given that there are fewer persons in an Active Adult household, there is also a resultant reduction in the average trips per dwelling unit. The accepted Average Daily Trips (ADT) for a single-family unit is 9.5 trips. Staff and the applicant's traffic consultant (Fehr & Peers) have researched the ADT for active adult households and have determined that the number of trips per household should be 4.3. Therefore, the total number of trips for the 208 lots would be 894. If it were a normal, unrestricted subdivision, the total number of trips would be 1976 (see table below).

	Resulting Trip Generation
208 Active Adult Lots	894
208 Market Rate Lots	1,976

An analysis was prepared by Fehr & Peers to determine if the proposed project would result in any new impacts that were not previously analyzed with the prior Russell Ranch project approvals (Attachment 24/Appendix A). The proposed project would result in a change to residential land uses and total number of residential units from that approved in the Russell Ranch EIR. The Russell Ranch EIR evaluated traffic impacts from 903 residential dwelling units, of which 789 were detached single-family units and 114 were multi-family units. The proposed project would result in an increase of the total number of dwelling units to 1,027, of which 587 would be detached single-family units (no age restrictions), 208 would be age-restricted detached single-family units, and 232 would be multi-family units. The proposed project would result in a decrease in trip generation by 231 daily trips, 27 AM peak hour trips, and 52 PM peak hour trips, as compared to the plan analyzed within the Russell Ranch EIR. Thus, in all three key time periods (i.e., daily, AM peak hour, and PM peak hour), the proposed project would generate less traffic than the approved Russell Ranch land use plan. Even though the number of proposed units is higher than currently approved units, the shift of unit type from single family to multi-

family and to age-restricted results in a decrease in total trips. As a result, no new trafficrelated impacts would result from development of the proposed project.

Water

As the Folsom Plan Area has been entitled, the City has been tracking the potable water demand for each proposed project to ensure that the total demand does not go beyond the total allocation for the entire plan area. The Water Supply Agreement (which has been validated by the courts) allocates a total of 5,600-acre feet per year of water to the plan area. For the proposed amendments to the Russell Ranch development plan, the increase is 2 acre feet per year over the amount entitled in 2016 and anticipated to be entitled in the 2015 Russell Ranch Environmental Impact Report.² It should be noted that the total for the plan area is 5499, which is under the cap for the plan area.

In conclusion, the consultant (Ascent Environmental) and staff have reviewed the impacts of the proposed changes to the land uses and their related changes and found either a minimal increase to the impact resulting in a less than significant finding or no negative impacts. See the attached Russell Ranch Addendum for a more detailed discussion of each impact. Technical studies and memoranda supporting the analysis in the Addendum evaluated traffic, biological resources, cultural resources, noise mitigation, water supply/demand, and storm water/drainage.

SP POLICY 4.9

Subdivisions of 200 dwelling units or more not immediately adjacent to a neighborhood or community park are encouraged to develop one or more local parks as needed to provide convenient resident access to children's play areas, picnic areas, and unprogrammed turf areas. If provided, these local parks shall be maintained by a landscape and lighting district or homeowner's association and shall not receive or provide substitute parkland dedication credit for parks required by the FPASP.

At the time that the FPASP was adopted in 2011, the City Council directed that there be fewer but larger parks in the FPASP so that it would be more efficient for the City to program and maintain these parks (as opposed to smaller parks dispersed throughout the Plan Area). To that end, the FPASP was approved with two (2) large community parks approximately 20-50 acres in size that have a general service radius of 1.0 mile (Community Park West and Community Park East). Additionally, five (5) joint-use neighborhood parks were provided which are approximately 7-10 acres in size and have a service radius of 0.5 miles. The Russell Ranch Lots 24 through 32 Subdivision project does not include any of the planned public parks. However, it does include two private recreation areas for use by their residents and it does not prevent the construction of parks elsewhere in the plan area.

SP POLICY 4.15

Thirty percent (30%) of the Plan Area shall be preserved and maintained as natural open space, consistent with Section 7.08C of the Folsom City Charter.

 $^{^{2}}$ This water usage estimate is based on the high range of the population calculation for Active Adults (i.e., 2 persons per household). If the lower estimate is used, there is no increase in water usage.

As noted in Table 1-1 of the Addendum (and replicated at Page No. 4 of this staff report, the proposed entitlements do not change the overall development footprint and there is no reduction in open space. The Folsom Plan Area Specific Plan (FPASP) provides one of the largest natural open space areas in the Sacramento Region with over 1,067-acres of planned open space, which equates to approximately 30.3% of the overall Plan Area. The FPASP open space plan exemplifies the SACOG Smart Growth Principals not only in protecting and preserving natural resources in the Plan Area, but also ensuring that these resources can be used to provide outdoor recreational and educational opportunities for Plan Area residents. The FPASP open space plan preserves wetlands, Alder Creek and its tributaries, oak woodlands, and cultural features for the use and benefit of all Folsom residents. The FPASP includes two distinct open space designations within the open space land use designation. The first designation, preserve open space (SP-OS1), is more restrictive of the two and is intended to preserve and protect wetlands, vernal pools, ponds, and creeks. The second designation, passive open space (SP-OS2), is less restrictive than the first and is intended to provide passive recreational uses including walking, hiking, and bicycling on designated paved and unpaved trails. The Russell Ranch Lots 24 through 32 Subdivision project which includes 44.8-acres of open space area (combination of preserve and passive), is consistent with the FPASP in that the open space areas are located in the appropriate locations as identified on the FPASP Open Space Plan.

SP POLICY 4.22

Land shall be reserved for schools are required by the City of Folsom and the Folsom-Cordova Unified School District in accordance with state law. School sites shall be in the general locations shown in Figure 4.1 of the FPASP.

Based on the current FPASP build-out of approximately 11,337 residential units, the Folsom-Cordova School District has determined that the Plan Area will create the demand for five elementary schools, one middle school, and one high school. The elementary school sites are equally distributed throughout the Plan Area, while the middle/high school is located in the south-central portion of the Plan Area. The first elementary school (Elementary School No. 1), which is located on the west side of Empire Ranch Road across from the project site, is projected to be constructed in 2020. With the proposed changes to the FPASP by the subject application, the Folsom-Cordova School District has found no need to increase the number of planned schools, particularly because approximately half (208 age-restricted units) of the proposed units (389 total units) will not house children.

With the passage of Measure M in March of 2007, the Folsom-Cordova Unified School District created its third School Facilities Improvement District (SFID 3) which encompasses District areas south of U.S. Highway 50 including the Plan Area. The State of California (Government Code Section 65995) establishes the maximum fee that a school district can impose on residential development or construction to address the impacts associated with an increase in student population. In the specific case of the Folsom Cordova Unified School District, the established residential impact fee is approximately \$6.24 per square foot. The District has determined that the Active Adult units will be charged the commercial rate (\$0.56 per square foot). Under state law, the City is prohibited from denying or refusing to approve a residential subdivision based on the adequacy of the existing school facilities as long as the developer agrees to pay the required school impact fees (Government Code Section 65995). The District receives a

benefit from this proposed change because although a school impact fee is paid, there will be no children living in this portion of the Russell Ranch project area.

GP and SP OBJECTIVE H-1 (Housing)

To provide an adequate supply of suitable sites for the development of a range of housing types to meet the housing needs of all segments of the population.

GP and SP POLICY H-1.1

The City shall ensure that sufficient land is designated and zoned in a range of residential densities to accommodate the City's regional share of housing.

The City provides residential lands at a variety of residential densities as specified in the General Plan and in the Folsom Municipal Code. The Folsom Plan Area Specific Plan includes specialized zoning (Specific Plan Designations) that are customized to the Plan Area as adopted in 2011 and as Amended over time. The FPASP provides residential lands at densities ranging from 1-4 dwelling unit per acre (SF), 4-7 dwelling units per acre (SFHD), 7-12 dwelling units per acre (MLD), 12-20 dwelling units per acre (MMD), 20-30 dwelling units per acre (MHD), and 9-30 dwelling units per acre (MU). The Russell Ranch Lots 24 through 32 project includes four SFHD designated parcels developed at a density of 4.6 to 6.4 dwelling units per acre, and one MLD designated parcel developed at a density of 9.5 dwelling units per acre. The aforementioned densities are consistent with the residential densities established by the FPASP. Attachment 2 includes a bar chart that shows the Tentative Subdivision Maps that have been approved in the Folsom Plan Area to date with specific unit counts.

SP OBJECTIVE 7.1 (Circulation)

<u>Consistent with the California Complete Streets Act of 2008 and the Sustainable</u> <u>Communities and Climate Protection Act (SB 375), create a safe and efficient circulation</u> <u>system for all modes of travel.</u>

SP POLICY 7.1

The roadway network in the Plan Area shall be organized in a grid like pattern of streets and blocks, except where topography and natural features make it infeasible, for the majority of the Plan Area in order to create neighborhoods that encourage walking, biking, public transit, and other alternative modes of transportation.

Consistent with the requirements of the California Complete Streets Act, the FPASP identified and planned for hierarchy of connect "complete streets" to ensure that pedestrian, bike, bus, and automobile modes of travel are designed to have direct and continuous connections throughout the Plan Area. Every option, from regional connector roadways to arterial and local streets, has been carefully planned and designed. Recent California legislation to reduce greenhouse gas emissions (AB 32 and SB 375) has resulted in an increased market demand for public transit and housing located closer to service needs and employment centers. In response to these changes, the FPASP includes a regional transit corridor that will provide public transportation links between the major commercial, public, and multi-family residential land uses in the Plan Area. As shown in the various exhibits attached to this staff report, the Russell Ranch Lots 24 through 32 Subdivision project has been designed with multiple modes of transportation options consistent with the approved FPASP circulation plan.

General Plan Amendment/Specific Plan Amendment Summary

As noted in the project description, the applicant is requesting approval of a General Plan Amendment and Specific Plan Amendment to re-designate and reorganize land uses within the project site. The primary driving force behind the applicant's request is the desire to provide a greater mixture of housing types within the community. Based on changing demographics and substantial market research, the applicant believes there is a need to accommodate a variety of household types within the Plan Area and the City as a whole including: (1) households that are 55 and older and desire to live in an age-restricted active adult community and (2) first-time buyer households who prefer (or are more likely to qualify for) the purchase of a higher density townhome-style product. As a result, the applicant is proposing to re-designate some single family (SF) land uses within Villages 1, 2, and 4 to smaller lots that are within the single-family high density ("SFHD") range in order to provide 208 age-restricted single-family residential units that target the active adult housing market segment. In addition, the applicant seeks to introduce medium low density ("MLD") lots within Village 5 in order to provide 118 multi-family townhome units that are targeted towards a lower price point for the first-time home buyer segment of the housing market.

In evaluating the applicant's proposal, staff took into consideration a number of factors including the existing housing stock within the City and demographic trends. With respect to existing housing stock, the City currently has a very low supply of both age-restricted housing units and townhome/condominium units. Of the existing approximately 27,000 dwelling units in the City, only 1,103 (524 senior apartments, 330 assisted living, 150 age-restricted single-family, and 99 skilled nursing) units are dedicated to senior residents. Taking into account the most recently-approved assisted living projects (Countyhouse at Broadstone-45 units and Iron Point Retirement Community-126 units); the number of age-restricted/senior living units within the City will potentially increase from 1,103 units to 1,274 which equates to less than 5% of the City's total housing stock. Of the 5% senior units, only a mere 150 units (0.5%) are age-restricted single-family residential units focused towards an active adult lifestyle, similar to what the applicant is proposing. Regarding the multi-family townhome product, the City currently has 792 townhome/condominium units, representing approximately 3% of the total housing stock.

In assessing the applicant's proposal, it is also important to highlight that demographically there is support for providing a mixture of housings types. According to an August 2013 report by the U.S. Census, only 66 percent of American households in 2012 represented the "traditional family" (mom, dad and two kids) - this number is down from 81 percent in 1970 and has resulted in more households being interested in alternative housing products, such as smaller homes or amenity rich communities, similar to the products the applicant is proposing. Furthermore, utilizing the most recent information from the United States Census Bureau (2010), the City has 72,203 residents, of which 14,295 or approximately 20% are over the age of 55 (which is the target market for the age-restricted single-family product proposed by the applicant) and 18,400 or approximately 25% represent the millennials (also known as Generation Y) which is the primary target market for the first-time homebuyer townhome product.

As evidenced by the analysis presented above, there is clearly a shortage in the City of both housing types (age-restrictive active adult units and townhome/condominium units) proposed by the applicant. Based on the large percentage of both baby boomers and millennials within the City there is also a clear market for diversifying the City's housing types and increasing the supply of higher density more affordable housing options. As a result, staff supports the applicants' proposed General Plan and Specific Plan Amendments.

MEASURE W

In 2004, the City of Folsom electorate voted in favor of Measure W, which was an amendment to the City Charter regarding local control of the Folsom Plan Area south of U.S. Highway 50. Measure W included seven major components including: water supply, transportation, open space, schools, development plan, public notice, and implementation. The Folsom Plan Area Specific Plan complied with each of the aforementioned components through the provision of at least 30% open space, adoption of a transportation infrastructure funding and phasing plan, identification and securing of a water source, submission of a funding and construction plan for school facilities to the FCUSD, adoption of a General Plan Amendment for the Plan Area, conducting a comprehensive series of public meetings and hearings, and adoption of the required documents (including CEQA) to approve the FPASP. The Russell Ranch Lots 24 through 32 Subdivision project is consistent with the FPASP in that the proposed land use amendments have been analyzed for potential negative impacts and none have been found. Therefore, the proposed project in compliance with the requirements of Measure W.

LAND USE COMPATIBILITY

As noted earlier within this report, the 135.1-acre project site is located within the Folsom Plan Area and is generally located south of the Folsom Heights subdivision, north of White Rock Road, generally east of Empire Ranch Road, and west of the Folsom/El Dorado County limit line. The project site is currently surrounded by vacant and undeveloped property. However, as shown on the approved FPASP Land Use Plan and Zoning Diagram (FPASP, Figure 4.1), the project site will eventually be surrounded by residentially-focused development with the exception of the southern boundaries, where agricultural development will likely continue. The proposed project, which is residential in nature, includes a mixture of 389 residential units. Given that the project meets all of the policies and regulations contained of the FPASP, staff has determined that the project is compatible with future planned land uses.

LARGE-LOT VESTING TENTATIVE SUBDIVISION MAP

On May 12, 2015, the City Council approved a Large-Lot Vesting Tentative Subdivision Map to subdivision the overall Russell Ranch project site into 33 large-lot parcels. On September 12, 2017, the City Council approved the Large-Lot Final Map for the aforementioned Russell Ranch project. The applicant is now requesting approval of a Large-Lot Vesting Tentative Subdivision Map (LLVTSM) for the Russell Ranch Lots 24-32 Subdivision project. The LLVTSM creates 15 new parcels out of the 9 previously recorded parcels (9 of the 33 parcels recorded are located within the subject project boundary). Of the new parcels, 6 will be further developed, 5 with residential projects and 1 as a private recreation project. The remaining parcels will be either open space or future right of way for the Connector.

The purpose of the Large-Lot Vesting Tentative Subdivision Map is to facilitate the development of the parcel into smaller subdivisions. In and of itself, the LLVTSM does not permit any development of any of the parcels it creates. It does, however, create the necessary easements to allow for roads and utilities to be built if someone purchases a Small Lot Tentative Subdivision Map and needs to construct on another portion of the property. No phasing is permitted for the LLVTSM.

PROJECT PHASING

The Russell Ranch Lots 24 through 32 Subdivision project is proposed to be developed in five (5) phases (Attachment 16). Phase 1 includes development of 33 residential units (Village 1), various street and street intersection improvements, a portion of Silent Grove Drive, and the Emergency Vehicle Access (EVA) off of the north end of Parkland Court), street frontage improvements,

hydromodification basins on lot E, sewer system improvements, water system improvements, and other related infrastructure. Phase 2 includes development of 76 residential units (Villages 2A and 2B), various street and intersection improvements (Empire Ranch Road, Silent Grove Drive, Crimson Leaf Drive and the EVA off of the southern end of Garden Terrace Court), trail system grading in Lot D and, sewer system improvements, water system improvements, and other related infrastructure. Phase 3 includes development of 63 residential units (Villages 3A and 3B), various street and intersection improvements ((Empire Ranch Road, Rosie Terrace Drive, and an EVA through Village 5), sewer system improvements, water system improvements, and other related infrastructure. Phase 4 includes development of 96 residential units (Villages 4A and 4B), various street and intersection improvements (Empire Ranch Road, Silent Grove Drive, Crimson Leaf Drive and the EVA off of the southern end of Garden Terrace Court, Parkland Court and the Emergency Vehicle Access (EVA) off of the north end of Parkland Court) and, sewer system improvements, water system improvements, and other related infrastructure. Phase 5 includes development of 118 residential units (Village 5), various street and intersection improvements ((Empire Ranch Road, Rosie Terrace Drive, and an EVA through Village 5), sewer system improvements, water system improvements, and other related infrastructure.

SMALL-LOT VESTING TENTATIVE SUBDIVISION MAP

The applicant is also requesting approval a Small-Lot Vesting Tentative Subdivision Map to create 389 residential lots. Of the 389 lots, 118 are proposed to be a gated attached townhome project (Village 5). These lots are proposed to be "Fee Simple" which means a homeowner will own the interior and exterior of the home, and the land beneath including the land in front and behind home. In contrast to a condominium, in which the homeowner would own the interior of a home, but collectively, all unit owners within a condominium development own all the structures and land outside of the individual units. For example, groups of ten units will share a common driveway, which is served by a loop road, which accesses Phase 3 to the north and west via Trumpet Vine Drive. In the center of the loop road is a private park for the residents of the subdivision. This would be the second owner-occupied multi-family residential project in the overall Russell Ranch project. The other multi-family project is located on the west side of Empire Ranch Road within Phase 1, which is approximately .5 miles to the northwest.

All streets within the gated portions of the subdivision will be private streets, and will be owned and maintained by a homeowners association. The gate system is designed to allow vehicles to turn around in front of it if necessary without having to back out onto the street. Staff is recommending a condition requiring pedestrian access gates on each side of the vehicle gate where sidewalks occur.

The proposed project is divided into five separate villages. Villages 1, 2, and 4 include 208 single-family residential lots which are proposed to be sold as age restricted units (persons 55 years and older). All 3 villages will have direct access to Empire Ranch Road and emergency access to Crimson Leaf Drive. The entrance to the project has been designed to potentially include a gate if the applicant chooses to construct the development with private streets. Whether the streets are public or private, the city's minimum standards have been met. Village 3 consists of 63 single-family residential lots. These lots are traditional market rate single family residential with no restrictions. Ultimately, this portion of the subdivision will connect to Empire Ranch Road on the east side, and to the adjoining subdivision in Gragg Ranch on the west side.

DESIGN GUIDELINES

The applicant proposes to amend the approved version of the Russell Ranch and Broadstone Estates Design Guidelines document (Attachment 19). More specifically, the amendments address the proposed setbacks for the project and on page 77 of the Design Guidelines document, there is specific language addressing the designs of the Active Adult community, the community center and townhomes projects. These guidelines are meant to connect the design direction for the multifamily residential projects back to the architecture approved for the single-family projects. It should be noted that all development is required to apply for and receive approval of a Design Review entitlement from the City of Folsom prior to issuance of building permits.

DEVELOPMENT AGREEMENT

The proposed Amendment No. 2 to the First and Amended and Restated Development Agreement ("ARDA") will extend the provisions of the original ARDA to Lots 24-32, consistent with other subdivisions that have been approved for the Folsom South Specific Plan Area. A map depicting the approved small lot maps and associated land use designations and density for the 2016 Entitlements and the proposed small lot maps and associated land use designations and density for Lots 24-32 are attached as Exhibit B-2 and Exhibit B-3 to this proposed agreement, which is Attachment 20.

The City Council imposed new conditions on maps beginning in 2016 to address site locations for the future re-located City Corporation Yard and the future location of the middle school and high school sites south of the freeway. The applicant has agreed to these new conditions and Amendment No. 2 makes those conditions applicable to Lots 24-32. This is, again, consistent with all other map amendments approved in 2016 and forward. The revised location for the high school/middle school has recently been approved by the City Council.

The City Council has adopted changes to the Inclusionary Housing Ordinance to eliminate the option for "granny flats." The applicant has agreed to accept this amendment to the Inclusionary Housing Ordinance and this agreement is incorporated into Amendment No. 2. Also related to affordable housing, the City Attorney has recommended providing an option for future application of a new state law (Government Code section 65850(g)) that would allow for an inclusionary housing requirement in rental housing if a City adopts an ordinance to implement this requirement. Folsom has not yet adopted such an ordinance, but recommends that Amendment No. 2 allow for this option. Lots 24-32 do not include multi-family high-density housing, and the language negotiated between the applicant and the City would only apply if there is a future residential rental project proposed within the applicant's property and the City Council adopted the appropriate implementing ordinance.

The proposed amendment to the ARDA also incorporates a new provision related to the Capital Southeast Connector. This landowner previously negotiated a Right of Way Agreement (Attachment 21) with the Capital Southeast Connector JPA, which governs the land to be reserved and/or dedicated for that regional improvement. The provisions of that agreement are controlling and proposed Amendment No. 2 includes the reference to that agreement. The aforementioned Agreement is currently being renegotiated with the Capital Southeast Connector JPA.

ENVIRONMENTAL REVIEW

Altered conditions, changes, or additions to the description of a project that occur after certification of an EIR may require additional analysis under CEQA. The legal principles that guide decisions regarding whether additional environmental documentation is required are provided in the State CEQA Guidelines, which establish three mechanisms to address these changes: a subsequent EIR, a Supplement to an EIR, and an addendum. Staff has prepared an Addendum that analyzes the proposed changes to the FPASP. The conclusion drawn from the analysis is that none of the changes or revisions proposed by the project would result in significant new or substantially more severe environmental impacts, consistent with Public Resources Code Section 21166 and State CEQA Guidelines Sections 15162, 15163, 15164, and 15168. The complete analysis is included in the attached documentation. Technical

documentation that supports the conclusions in the Addendum is included in a CD that is attached to the Addendum, or otherwise available from the City on-line at www.folsom.ca.us.

RECOMMENDATION/PLANNING COMMISSION ACTION

MOVE TO RECOMMEND THAT THE CITY COUNCIL APPROVE THE ADDENDUM TO RUSSELL RANCH EIR AND THE FOLSOM PLAN AREA SPECIFIC PLAN EIR/EIS;

AND

MOVE TO RECOMMEND THAT THE CITY COUNCIL APPROVE THE GENERAL PLAN AMENDMENT FOR THE RUSSELL RANCH LOTS 24 THROUGH 32 PROJECT;

AND

MOVE TO RECOMMEND THAT THE CITY COUNCIL APPROVE AN AMENDMENT TO THE FOLSOM PLAN AREA SPECIFIC PLAN FOR THE RUSSELL RANCH LOTS 24 THROUGH 32 SUBDIVISION PROJECT;

AND

MOVE TO RECOMMEND THAT THE CITY COUNCIL APPROVE THE LARGE-LOT VESTING TENTATIVE SUBDIVISION MAP AS ILLUSTRATED ON ATTACHMENT NO. 6 FOR THE RUSSELL RANCH LOTS 24 THROUGH 32 SUBDIVISION PROJECT;

AND

MOVE TO RECOMMEND THAT THE CITY COUNCIL APPROVE THE SMALL-LOT VESTING TENTATIVE SUBDIVISION MAP AS ILLUSTRATED ON ATTACHMENTS 7 THROUGH 19 FOR THE RUSSELL RANCH SUBDIVISION LOTS 24 THROUGH 32 PROJECT;

AND

MOVE TO RECOMMEND THAT THE CITY COUNCIL APPROVE THE RUSSELL RANCH DESIGN GUIDELINES AMENDMENT;

AND

MOVE TO RECOMMEND THAT THE CITY COUNCIL APPROVE AMENDMENT NO. 2 TO THE FIRST AMENDED AND RESTATED DEVELOPMENT AGREEMENT BETWEEN THE CITY OF FOLSOM AND THE NEW HOME COMPANY WITH THE FOLLOWING FINDINGS AND CONDITIONS (LARGE-LOT VTSM NOS. 1-14 AND SMALL-LOT VTSM NOS. 1-190).

GENERAL FINDINGS

- A. NOTICE OF HEARING HAS BEEN GIVEN AT THE TIME AND IN THE MANNER REQUIRED BY LAW.
- B. THE PROJECT IS CONSISTENT WITH THE GENERAL PLAN AND THE FOLSOM PLAN AREA SPECIFIC PLAN AS AMENDED BY THE RUSSELL RANCH LOTS 24-32 SUBDIVISION GENERAL PLAN AMENDMENT AND SPECIFIC PLAN AMENDMENT.

CEQA FINDINGS

- C. A FINAL ENVIRONMENTAL IMPACT REPORT/ENVIRONMENTAL IMPACT STATEMENT PREPARED FOR THE FOLSOM PLAN AREA SPECIFIC PLAN WAS CERTIFIED BY THE CITY ON JUNE 14, 2011, AND THE ENVIRONMENTAL IMPACT REPORT FOR THE RUSSELL RANCH PROJECT WAS CERTIFIED BY THE CITY ON MAY 15, 2015 IN ACCORDANCE WITH CEQA.
- D. NONE OF THE EVENTS IN SECTION 15162 OR 15163 OF THE CEQA GUIDELINES EXISTS WHICH WARRANTS THE PREPARATION OF A SUBSEQUENT EIR OR SUPPLEMENTAL EIR FOR THE PROJECT.

GENERAL PLAN AMENDMENT FINDINGS

- E. THE PROPOSED GENERAL PLAN AMENDMENT IS CONSISTENT WITH THE GOALS, POLICIES AND OBJECTIVES OF THE CITY OF FOLSOM GENERAL PLAN.
- F. THE PROPOSED GENERAL PLAN AMENDMENT IS CONSISTENT WITH THE OBJECTIVES OF THE LAND USE ELEMENT OF THE CITY'S GENERAL PLAN AND DEVELOPMENT POLICIES.

FOLSOM PLAN AREA SPECIFIC PLAN AMENDMENT FINDING

G. THE PROPOSED AMENDMENT TO THE FOLSOM PLAN AREA SPECIFIC PLAN IS CONSISTENT WITH THE CITY'S GENERAL PLAN (AS AMENDED).

DEVELOPMENT AGREEMENT AMENDMENT FINDINGS

H. THE PROPOSED AMENDMENT NO. 2 TO THE AMENDED AND RESTATED DEVELOPMENT AGREEMENT IS CONSISTENT WITH THE OBJECTIVES, POLICIES, GENERAL LAND USES AND PROGRAMS SPECIFIED IN THE CITY GENERAL PLAN (AS AMENDED) AND THE FOLSOM PLAN AREA SPECIFIC PLAN (AS AMENDED);

- I. THE PROPOSED AMENDMENT NO. 2 TO THE AMENDED AND RESTATED DEVELOPMENT AGREEMENT IS IN CONFORMITY WITH PUBLIC CONVENIENCE, GENERAL WELFARE, AND GOOD LAND USE PRACTICES;
- J. THE PROPOSED AMENDMENT NO. 2 TO THE AMENDED AND RESTATED DEVELOPMENT AGREEMENT WILL NOT BE DETRIMENTAL TO THE HEALTH, SAFETY, AND GENERAL WELFARE OF PERSONS RESIDING IN THE IMMEDIATE AREA, NOR BE DETRIMENTAL OR INJURIOUS TO PROPERTY OR PERSONS IN THE GENERAL NEIGHBORHOOD OR TO THE GENERAL WELFARE OF THE RESIDENTS OF THE CITY AS A WHOLE;
- K. THE PROPOSED AMENDMENT NO. 2 TO THE AMENDED AND RESTATED DEVELOPMENT AGREEMENT WILL NOT ADVERSELY AFFECT THE ORDERLY DEVELOPMENT OF PROPERTY OR THE PRESERVATION OF PROPERTY VALUES;
- L. THE PROPOSED AMENDMENT NO. 2 TO THE AMENDED AND RESTATED DEVELOPMENT AGREEMENT IS CONSISTENT WITH THE PROVISIONS OF GOVERNMENT CODE SECTIONS 65864 THROUGH 65869.5.

TENTATIVE SUBDIVISION MAP FINDINGS

- M. THE PROPOSED LARGE-LOT VESTING AND SMALL-LOT VESTING TENTATIVE SUBDIVISION MAPS ARE CONSISTENT WITH THE CITY'S SUBDIVISION ORDINANCE AND THE SUBDIVISION MAP ACT IN THAT THE PROJECT IS SUBJECT TO CONDITIONS OF APPROVAL THAT WILL ENSURE THAT THE PROJECT IS DEVELOPED IN COMPLIANCE WITH CITY STANDARDS.
- N. THE PROPOSED SUBDIVISION, TOGETHER WITH THE PROVISIONS FOR ITS DESIGN AND IMPROVEMENT, IS CONSISTENT WITH THE GENERAL PLAN (AS AMENDED), THE FOLSOM PLAN AREA SPECIFIC PLAN (AS AMENDED), AND ALL APPLICABLE PROVISIONS OF THE FOLSOM MUNICIPAL CODE.
- O. THE SITE IS PHYSICALLY SUITABLE FOR THE TYPE OF DEVELOPMENT PROPOSED.
- P. THE SITE IS PHYSICALLY SUITABLE FOR THE PROPOSED DENSITY OF THE DEVELOPMENT.
- Q. AS CONDITIONED, THE DESIGN OF THE LARGE-LOT VESTING TENTATIVE SUBDIVISION MAP AND SMALL-LOT VESTING TENTATIVE SUBDIVISION MAP AND THE PROPOSED IMPROVEMENTS ARE NOT LIKELY TO CAUSE SUBSTANTIAL ENVIRONMENTAL DAMAGE OR SUBSTANTIALLY AND AVOIDABLY INJURY FISH OR WILDLIFE OR THEIR HABITAT.

- R. THE DESIGN OF THE LARGE-LOT VESTING TENTATIVE SUBDIVISION MAP AND SMALL-LOT VESTING TENTATIVE SUBDIVISION MAP AND THE PROPOSED IMPROVEMENTS ARE NOT LIKELY TO CAUSE SERIOUS PUBLIC HEALTH OR SAFETY PROBLEMS.
- S. THE DESIGN OF THE LARGE-LOT VESTING TENTATIVE SUBDIVISION MAP AND THE SMALL-LOT VESTING TENTATIVE SUBDIVISION MAP AND THE TYPE OF IMPROVEMENTS WILL NOT CONFLICT WITH EASEMENTS FOR ACCESS THROUGH OR USE OF PROPERTY WITHIN THE PROPOSED SUBDIVISION.
- T. SUBJECT TO SECTION 66474.4 OF THE SUBDIVISION MAP ACT, THE LAND IS NOT SUBJECT TO A CONTRACT ENTERED INTO PURSUANT TO THE CALIFORNIA LAND CONSERVATION ACT OF 1965 (COMMENCING WITH SECTION 51200 OF THE GOVERNMENT CODE).

Respectfully, WW PAM JOHNS //

Community Development Director

		LARGE-LOT VESTING TENTATIVE SUBDIVISION MAP		
	Mitigation Measure	Condition / Mitigation Measure	When Required	Responsible
		GENERAL REQUIREMENTS	naunhau	nchai micht
-		<i>90 Day Protest Period</i> The conditions of project approval set forth herein include certain fees, dedication requirements, reservation requirements, and other exactions. Pursuant to Government Code Section 66020(d), these conditions constitute written notice of the amount of such fees, and a description of the dedications. reservations and other exactions		
		The applicant is hereby notified that the 90 day protest period, commencing from the date of approval of the project, has begun. If the applicant fails to file a protest regarding any of the fees, dedication requirements, reservation requirements or other exaction contained in this notice, complying with all the requirements of Government Code Section 66020, the applicant will be legally barred from later challenging such exactions.	Μ	CD (E)(P)
6		Large-Lot Vesting Tentative Subdivision Map The applicant shall submit a Large-Lot Vesting Tentative Subdivision Map to the Community Development Department that shall substantially conform to the exhibits referenced below:	M	CD (E)(P)
ŝ		Development Rights The approval of this Large-Lot Vesting Tentative Subdivision Map does not convey any right to develop. Processing and approval of a Small-Lot Final Map and/or Planned Development Permit applications shall be required prior to construction or development of any of the parcels created by this Large-Lot Vesting Tentative Subdivision Map, As a condition of a Small-Lot Vesting Tentative Subdivision Map, the City shall identify improvements necessary to develop the subject parcels. These improvements may include on and off-site roadways, water, sewer, storm drainage, landscaping, sound-walls, and other similar improvements.	М	CD (E)(P)

Page 1 of 4

	Mitigation Measure	Condition / Mitigation Measure	When	Responsible
4.		Indemnity	natinhav	Department
ž		The owner/applicant shall defend, indemnify, and hold harmless the City and its agents, officers and employees from any claim, action or proceeding against the City or its agents, officers or employees to attack, set aside, void, or annul any approval by the City or any of its agencies, departments, commissions, agents, officers, employees, or		
		legislative body concerning the project. The City will promptly notify the owner/applicant of any such claim, action or proceeding, and will cooperate fully in the defense. The City may, within its unlimited discretion, participate in the defense of any such claim, action or proceeding if both of the following occur:	ÐO	CD (P)(E)(B) PW, PR, FD, PD
		 The City bears its own attorney's fees and costs; and The City defends the claim, action or proceeding in good faith 		
		The owner/applicant shall not be required to pay or perform any settlement of such claim, action or proceeding unless the settlement is approved by the owner/applicant.		
5.		<i>Street Names</i> The street names identified below shall be used for the Final Large-Lot Map:		
		Empire Ranch Road, White Rock Road, Crimson Leaf (to be changed to Folsom Heights), Silent Grove.	Μ	CD (E)(P)
6.		Public Right of Way Dedication As provided for in the Tier 1 Amended and Restated Development Agreement and the Second Amendment thereto the owner/amilicant shall dedicate of maccount sub-line		
		rights-of way (Empire Ranch Road, Crimson Leaf (to be changed to Folsom Heights), and Silent Grove) and corresponding public utility easements such that public access is provided to each and every lot as shown on the Large-Lot Vesting Tentative Subdivision Map.	М	CD (E)(P)
7.		FMC Compliance The Final Large-Lot Map shall comply with the Folsom Municipal Code and the	W	CD (E)

Page 2 of 4

	WEST OF E	WEST OF EL DORADO COUNTY LINE, EAST OF PLACERVILLE ROAD, AND NORTH OF WHITE ROCK ROAD LARGE-LOT VESTING TENTATIVE SUBDIVISION MAP	WHITE ROCK R	N 17-288) (OAD
	Mitigation Measure	Condition / Mitigation Measure	When Required	Responsible Denartment
8.		Single Phase The Final Large-Lot Map shall be recorded in one phase.	W	CD(E)
6		White Rock Road Widening Dedication The owner/applicant shall grant to the City in fee Lot 15 as shown on the Large-Lot Vesting Tentative Subdivision Map (subject to the JPA Connector Right-of-Way Agreement, dated February 11, 2016 as may be amended) to accommodate the future widening and alignment of White Road Road (JPA Connector/Green Alignment). In accordance with the same JPA Connector Right-of-Way Agreement noted herein, the owner/applicant shall dedicate Lot 13 and Lot 14 to the City in fee title for the future White Rock Road JPA Connector/Empire Ranch Road Interchange subject to compensation provided by the JPA Connector.	X	CD (E), PW
		DEVELOPMENT COSTS AND FEE REQUIREMENTS		
10.		Development Taxes and Fees The owner/applicant shall pay all applicable taxes, fees and charges for the project at the rate and amount required by the Public Facilities Financing Plan and the Amended and Restated Development Agreement.	W	CD (P)(E)
11.		Assessments If applicable, the owner/applicant shall pay off any existing assessments against the property, or file necessary segregation request and pay applicable fees.	W	CD (E)
12.		<i>Consultants</i> If the City utilizes the services of consultants to prepare special studies or provide specialized design review or inspection services for the project, the applicant shall reimburse the City for actual costs it incurs in utilizing these services, including administrative costs for City personnel. A deposit for these services shall be provided prior to initiating review of the building plans, improvement plans, or beginning inspection, whichever is applicable.	М	CD (P)(E)

Page 3 of 4

WEST OF EL	WEST OF EL DORADO COUNTY LINE, EAST OF PLACERVILLE ROAD, AND NORTH OF WHITE ROCK ROAD LARGE-LOT VESTING TENTATIVE SUBDIVISION MAP	VHITE ROCK R	OAD
Mitigation	Condition / Mitigation Measure	When	Responsible
Measure		Required	Department
	Outside Legal Counsel		
	The City, at its sole discretion, may utilize the services of outside legal counsel to assist		
	in the implementation of this project, including, but not limited to, drafting, reviewing		
	and/or revising agreements and/or other documentation for the project. If the City		
	utilizes the services of such outside legal counsel, the applicant shall reimburse the City	Ν	CD (P)(E)
	for all outside legal fees and costs incurred by the City for such services. The applicant	4	
	may be required, at the sole discretion of the City Attorney, to submit a deposit to the		
	City for these services prior to initiation of the services. The applicant shall be		
	responsible for reimbursement to the City for the services regardless of whether a		
	deposit is required.		
	Validity		
	The approval of the Large-Lot Vesting Tentative Subdivision Map shall be valid for a		
	minimum term equal to the remaining term of the Development Agreement for the	М	CD(F)
	project, or for a period of sixty months, whichever is longer, but in no event for a		
	shorter period than the maximum period of time nermitted by the Subdivision Man Act		

SMALL-LOT VESTING TENTATIVE SUBDIVISION MAP	SMALL-LUI VESTING IENIAIIVE SUBDIVISION MAP		
Mitigation Measure	Condition / Mitigation Measure	When Required	Responsible Department
1	<i>Final Development Plans</i> The owner/applicant shall submit final site development plans to the Community Development Department that shall substantially conform to the exhibits referenced below:		
	 Vicinity Map FPASP Development Activity Bar Chart, dated January 17, 2018 FPASP Development Activity Bar Chart, dated January 26, 2018 General Plan Amendment Exhibit, dated January 26, 2018 Trail System Modification Exhibit, dated January 26, 2018 Sepecific Plan Amendment Exhibit, dated January 26, 2018 Large-Lot Vesting Tentative Subdivision Map, dated January 4, 2018 Preliminary Grading Plan dated January 24, 2018 Preliminary Utility Plan dated January 24, 2018 Preliminary Utility Plan dated January 24, 2018 Preliminary Utility Plan, dated January 24, 2018 Village 5 Small-Lot Vesting Tentative Subdivision Map, dated January 24, 2018 Village 5 Preliminary Utility Plan, dated January 24, 2018 Village 5 Preliminary Utility Plan, dated January 24, 2018 Village 5 Preliminary Utility Plan, dated January 24, 2018 Village 5 Preliminary Utility Plan, dated January 24, 2018 White Rock Road (Future Capital Southeast Connector, dated January 24, 2018 Minital Design for Empire Ranch Road/White Rock Road Interchange, dated January 24, 2018 White Rock Road (Future Capital Southeast Connector), dated January 24, 2018 White Rock Road (Future Capital Southeast Connector), dated January 24, 2018 White Rock Road (Future Capital Southeast Connector), dated January 24, 2018 White Rock Road (Future Capital Southeast Connector), dated January 24, 2018 Rosente W Open Space Exhibit, dated January 29, 2018 Russell Ranch Design Guidelines Addendum, dated January 29, 2018 Russell Ranch Design Guidelines Addendum, dated January 29, 2018 	G, I, M, B	CD (P)(E)
	The Large-Lot Vesting Tentative Subdivision Map, Small-Lot Vesting Tentative Subdivision Map and Design Guidelines Amendment (Russell Ranch Lots 24 through 32 Subdivision) are approved for the development of a 389-unit residential project Implementation of the project shall be consistent with the above referenced items and these conditions of approval.		

Page 1 of 109

		SMALL-LOT VESTING TENTATIVE SUBDIVISION MAP		
	Mitigation Measure	Condition / Mitigation Measure	When Required	Responsible Department
~		Plan Submittal All civil engineering, improvement, and landscape and irrigation plans, shall be submitted to the Community Development Department for review and approval to ensure conformance with this approval and with relevant codes, policies, standards and other requirements of the City of Folson	G, I, M,	CD (P)(E)(B)
с,		<i>Validity</i> <i>Validity</i> This approval of the Small-Lot Vesting Tentative Subdivision Map shall be valid for a period of sixty months pursuant to Section 16.16.110A of the Folsom Municipal Code and the Subdivision Map Act. The term of the approved Inclusionary Housing Plan shall track the term of the Small-Lot Vesting Tentative Subdivision Map, as may be extended from time to time pursuant to Section 16.16.110.A and 16.16.120 of the Folson Municipal Code folsom Municipal Code shall track the term of the Swidivision Map Act. The term of the Project Design Guidelines shall track the term of the Second Amended and Restated Tier 1 Development Agreement.	O, G	CD (P)
4.		<i>Street Names</i> The street names identified below shall be used for the Final Small-Lot Map: Empire Ranch Road, Elm Trail, Rosie Terrace, Highgate Terrace, Parasol, Garden Terrace, Hillgrass, Amaro, Harvest Gate, Crimson Leaf (to be changed to Folsom Heights), Silent Grove, Vidalia, Sky Gardens, Climbing Vine, Via Rancho, Pleasant Hill, Coneflower, Via Verona, Parkland.	Μ	CD (E)(P)
S.	Russell Ranch EIR and FPASP EIR/EIS	<i>Mitigation Monitoring</i> The owner/applicant shall be required to participate in a mitigation monitoring and reporting program pursuant to City Council Resolution No. 2634 and Public Resources Code 21081.6. The mitigation monitoring and reporting measures identified in the Folsom Plan Area Specific Plan FEIR/EIS have been incorporated into these conditions of approval in order to mitigate or avoid significant effects on the environment. These mitigation monitoring and reporting measures are identified in the mitigation measure column. Applicant shall fund on a Time and Materials basis all mitigation monitoring (e.g., staff and consultant time).	Ő	CD (P)

Page 2 of 109

Mitigation Measure	Condition / Mitigation Measure	When Required	Responsible Department	,
	Indemnity for City The owner/applicant shall protect, defend, indemnify, and hold harmless the City and its agents, officers and employees from any claim, action or proceeding against the City or			
	its agents, officers or employees to attack, set aside, void, or annul any approval by the City or any of its agencies, departments, commissions, agents, officers, employees, or			
	within the time period provided therefore in Government Code Section 66499.37 or other applicable statutes of limitation. The City will promotly notify the			
	owner/applicant of any such claim, action or proceeding, and will cooperate fully in the defense. If the City should fail to cooperate fully in the defense, the owner	ÐO	CD (P)(E)(B) PW, PR, FD,	
	owner/applicant shall not thereafter be responsible to defend, indemnify and hold harmless the City or its agents, officers, and employees, pursuant to this condition. The City may, within its unlimited discretion, participate in the defense of any such claim,		Gd	
	action or proceeding if both of the following occur:			
	 The City bears its own attorney's fees and costs; and The City defends the claim, action or proceeding in good faith 			
	The owner/applicant shall not be required to pay or perform any settlement of such claim, action or proceeding unless the settlement is approved by the owner/applicant			
	The owner/applicant's obligations under this condition shall apply regardless of whether a Final Map is ultimately recorded with respect to this project.			
	Small-Lot Vesting Tentative Subdivision Map			
	compliance with all environmental mitigation map is expressly conditioned upon Suppliance with all environmental mitigation measures in the Folsom Plan Area Specific Plan (FFIR/FIS) the Pussell Pouch FFIP and the Durocit Density Conditioned	OG	CD	_
	through 3? Subdivision Addendum			

	Mitioation	Condition / Mitigation Magazine	11/1-2	
	Measure		w nen Required	Kesponsible Department
% *		ARDA and AmendmentsThe owner/applicant shall comply with all provisions of Amendment No. 1 to the Tier 1Amended and Restated Development Agreement and the Second Amendment thereto,and any approved amendments by and between the City and the owner/applicant of theproject.	G, I, M, B	CD (E)
.6		Homeowners Association The owner/applicant shall form one or more Homeowners Associations for the ownership and maintenance of all private streets including the private street storm drainage systems, sewer and water lines within the I Courts in Village 5 _a and landscaped open spaces and common areas on hillsides, etc. (Lots 1A, 1B, 2A, 2B, 3A, 3B, 4A, 4B, 5A, 5B). The Homeowners Association shall also be responsible for monitoring and ensuring maintenance of the landscaping within the open.		
		The property owners of all created lots within Phases 1, 2 and 4 shall be age restricted communities limited to buyers who are 55 years of age or older as is permitted by law.	Μ	CD (P), PW
		In addition, CC&R's shall be prepared by the owner/applicant and shall be subject to review and approval by the Community Development Department for compliance with this approval and with the Folsom Municipal Code and adopted policies, prior to the recordation of the Final Map.		
		The owner/applicant shall propose a funding mechanism (including but not limited to Homeowner's Association or a Project Maintenance Community Facilities District) subject to the approval of the Community Development Department of the non-Measure W landscaped open spaces.		

	Mitigation	Condition / Mitigation Measure	When	Responsible
	Measure		Required	Department
		POLICE/SECURITY REQUIREMENT		
10.		The owner/applicant shall consult with the Police Department in order to incorporate all reasonable crime prevention measures. The following security/safety measures shall be considered:		
		• A security guard on-duty at all times at the site or a six-foot security fence shall be constructed around the perimeter of construction areas.	G, I, B	CIA
		• Security measures for the safety of all construction equipment and unit appliances.		
		Landscaping shall not cover exterior doors or windows, block line-of-sight at intersections or screen overhead lighting.		
		DEVELOPMENT COSTS AND FEE REQUIREMENTS		
11.		Taxes and Fees The owner/applicant shall pay all applicable taxes, fees and charges for the project at the rate and amount required by the Public Facilities Financing Plan and Amendment No. 1 to the Tier 1 Amended and Restated Development Agreement.	OG	CD (P)(E)
12.		Assessments If applicable, the owner/applicant shall pay off any existing assessments against the property, or file necessary segregation request and pay applicable fees.	DO	CD (E)

	Mitigation	Condition / Mitiastion Massure	11/1	
	Measure		wnen Required	Kesponsible Department
13.		<i>FPASP Development Impact Fees</i> The owner/applicant shall be subject to all Folsom Plan Area Specific Plan Area development impact fees in place at the time of approval or subsequently adopted development with the Public Facilities Financing Plan (PFFP), Development Agreement and amendments thereto, unless exempt by previous agreement. The owner/applicant shall be subject to all applicable Folsom Plan Area plan-wide development impact fees in effect at such time that a building permit is issued. These fees may include, but are not limited to, the Folsom Plan Area Specific Plan Fee, Specific Plan Infrastructure Fee (SPIF), Solid Waste Fee, Corporation Yard Fee, Transportation Management Fee, Transit Fee, Highway 50 Interchange Fee, General Park Equipment Fee, Housing Trust Fee, etc.	ß	CD (P), PW, PK
		Any protest to such for all fees, dedications, reservations or other exactions imposed on this project will begin on the date of final approval (February 27, 2018), or otherwise shall be governed by the terms of Amendment No. 1 to ARDA. The fees shall be calculated at the fee rate set forth in the PFFP and the ARDA.		
14.		<i>Legal Counsel</i> The City, at its sole discretion, may utilize the services of outside legal counsel to assist in the implementation of this project, including, but not limited to, drafting, reviewing and/or revising agreements and/or other documentation for the project. If the City utilizes the services of such outside legal counsel, the City shall provide notice to the owner/applicant of the outside counsel selected, the scope of work and hourly rates, and the owner/applicant shall reimburse the City for all outside legal fees and costs incurred and documented by the City Attorney, to submit a deposit to the City for these services prior to initiation of the services. The owner/applicant may be required, at the sole discretion of the services. The owner/applicant shall be responsible for reimbursement to the City for the services regardless of whether a denosit is remired	ğ	CD (P)(E)

	SMALL-LO	SMALL-LUI VESTING TENTATIVE SUBDIVISION MAP		
	Mitigation Measure	Condition / Mitigation Measure	When Required	Responsible Department
15.		Consultant Services If the City utilizes the services of consultants to prepare special studies or provide specialized design review or inspection services for the project, the City shall provide notice to the owner/applicant of the outside consultant selected, the scope of work and hourly rates, and the owner/applicant shall reimburse the City for actual costs incurred and documented in utilizing these services, including administrative costs for City personnel. A deposit for these services shall be provided prior to initiating review of the Grading Plan, Final Map, improvement plans, or beginning inspection, whichever is applicable.	G, I, M, B	CD (P)(E)
		GRADING PERMIT REQUIREMENTS		
16.		<i>Phasing Plan</i> The owner/applicant shall prepare a complete and comprehensive phasing plan and shall submit the phasing plan to the City for each proposed phase of development. The phasing plan shall include all required infrastructure for each proposed phase of development. The phasing plan shall include all required on-site and off-site improvements, but not pinn stations, water system improvements (distribution and transmission mains, booster pump stations, water reservoirs, PRV stations, etc.), recycled water mains, horoster pump stations, water reservoirs, PRV stations, etc.), recycled water mains, forced mains, etc.) roadway and transportation improvements (sever mains, lift stations, forced mains, etc.) roadway and transportion improvements, storm drainage improvements (detention/water quality basins, outfalls, etc.) and all other necessary improvements (detention/water quality basins, outfalls, etc.) and all other necessary improvements required for each phase of development. The phasing plan shall he reviewed and approved by the City prior to approval of grading and/or improvements plans. The City Engineer may condition the phasing to ensure that each phase functions independently and is consistent with the minimum utility and access standards of the City. All maps filed in phases will be required to have two points of access for vehicle access (except as approved by the Fire Department) and/or general traffic purposes for each phase and all off-site utilities deemed necessary as determined by the City Engineer.	G, I, M,	CD (E), EWR, PW, FD

	Mitication	Condition / Mittication Measure		
	Measure	Condition / Miligation Measure	When Required	Responsible Department
17.		Off-site improvements / Rights of Entry		
		For any improvements constructed on private property that are not under the ownership or control of the owner/applicant, all rights-of-entry, and if necessary a nermanent		
		easement shall be obtained and provided to the City. All rights of entry, construction	Ċ	CD (E)
		easements, either permanent or temporary and other easements shall be obtained as set		~
		and shall be recorded with the Sacramento County Recorder, where applicable, prior to		
		approval of grading and/or improvement plans.		
18.		Grading in Utility Easement		
		The owner/applicant shall obtain a consent agreement, letter of waiver and/or an		
		encroachment permit from Pacific Gas & Electric, SMUD, WAPA, etc. for any proposed		
		grading and/or construction in any existing tower line and/or underground facility	IJ	CD (E)
		easement. The owner/applicant shall provide the approved consent agreement, letter of		
		waiver and/or encroachment permit to the City prior to approval of any grading and/or		
		improvement plans.		
19.	3A 7-1a	Geotechnical Report		
		Prior to the issuance of any grading permit, the owner/applicant shall have a geotechnical		
	VI-1	report prepared by an appropriately licensed engineer that includes an analysis of site		
		preparation, soil bearing capacity, appropriate sources and types of fill, potential need for	IJ	CD (E)
		soil amendments, road, pavement and parking areas, structural foundations, including		
		retaining all designs, grading practices, soil corrosion of concrete and steel, erosion		
20.	3A 7-1a	/winterizations, seismic ground shaking, inquetaction and expansive/unstable soils. Geotechnical Recommendations		
		The owner/applicant shall submit to the Community Development Department. for	Ċ	CD (F)
	VI-1	review and approval, a grading plan for the project site which ensures that all)	
		geotechnical recommendations specified in the geotechnical report are properly		
		incompared and utilized in the design		

co	VDITIONS OF A WEST OF EL D	CONDITIONS OF APPROVAL FOR THE RUSSELL RANCH LOTS 24 THROUGH 32 SUBDIVISION PROJECT (PN 17-288) WEST OF EL DORADO COUNTY LINE, EAST OF PLACERVILLE ROAD, AND NORTH OF WHITE ROCK TOAD SMALL-LOT VESTING TENTATIVE SUBDIVISION MAP	SION PROJEC JF WHITE RO	CK TOAD CK TOAD
	Mitigation Measure	Condition / Mitigation Measure	When Required	Responsible Department
21.	3A 7-1b VI-3	<i>Geotechnical Monitoring Program</i> The owner/applicant shall contract with a geotechnical engineer who shall develop a program to monitor the sites during construction to ensure compliance with the recommendations presented in the geotechnical report(s) and conditions for performing such monitoring. The geotechnical monitoring program shall include a description of the improvements areas where geotechnical monitoring shall be required. The completed program shall be submitted to the City prior to approval of any grading and/or improvement plan.	IJ	CD (P)(E)(B)

ŝ

Mitigation Measure	ation Condition / Mitigation Measure	When Required	Responsible Department
22. 3B.7-1a	Prepare Geotechnical Report(s) for the Off-site Water Facilities and Implement	-	
	Required Measures.		
	The owner/applicant shall provide a comprehensive facility design for all proposed off-		
	site Water Facility improvements shall comply with the site-specific design		
	recommendations as provided by a licensed geotechnical or civil engineer. The final geotechnical and/or civil engineering report shall address and make recommendations		
	on the following:		
	• site preparation;		
	 soil bearing capacity; 		
	 appropriate sources and types of fill; 		
	 potential need for soil amendments; 	{	
	• road, pavement, and parking areas;	5	CD (P)(E)(B)
	 structural foundations, including retaining-wall design; 		
	• grading practices;		
	 soil corrosion of concrete and steel; erosion/winterization. 		
	seismic ground shaking:		
	• liquefaction; and		
	expansive/unstable soils.		
	In addition to the recommendations for the conditions listed above, the geotechnical		
	Investigation shall include subsurface testing of soil and groundwater conditions, and shall determine appropriate foundation designs that are consistent with the version of the		
	California Building Code that is applicable at the time building and grading permits are		
	applied for. All recommendations contained in the final geotechnical engineering report shall be immlemented by the owner/amilicant		

Page 10 of 109

		MAL THE POINT ADDITION TO THE SUBDIVISION MAL		
	Mitigation Measure	Condition / Mitigation Measure	When Required	Responsible Department
23.	3B.7-1b	Incorporate Pipeline Failure Contingency Measures Into Final Pipeline Design. Isolation valves or similar devices shall be incorporated into all pipeline facilities to prevent substantial losses of surface water in the event of pipeline rupture, as recommended by a licensed geotechnical or civil engineer. The specifications of the isolation valves shall conform to the California Building Code and American Water Works Association (AWWA) standards and shall be subject to review and approval by the City.	Ч	EWR, CD (E)
24.		<i>Mine Shaft Remediation</i> The owner/applicant shall locate and remediate all antiquated mine shafts, drifts, open cuts, tunnels, and water conveyance or impoundment structures existing on the project site, with specific recommendations for the sealing, filling, or removal of each that meet all applicable health, safety and engineering standards. Recommendations shall be prepared by an appropriately licensed engineer or geologist. All remedial plans shall be reviewed and approved by the City prior to approval of grading plans.	U	CD (E)
25.	3A1-4 4.1-1	<i>Material Storage Areas</i> The owner/applicant shall locate staging and material storage areas as far away from sensitive biological resources and sensitive land uses (e.g., residential areas, schools, parks) as feasible. Staging and material storage areas shall be screened from adjacent occupied land uses in earlier development phases to the maximum extent practicable. Screens may include, but are not limited to, the use of visual barriers such as berms or fences. Staging and material storage areas shall be shown on all grading and/or improvement plans prior to plan approval by the City.	J	CD (P)(E)(B)

	WEST OF EL D	WEST OF EL DORADO COUNTY LINE, EAST OF PLACERVILLE ROAD, AND NORTH OF WHITE ROCK TOAD SMALL-LOT VESTING TENTATIVE SUBDIVISION MAP	F WHITE RO	CK TOAD
	Mitigation Measure	Condition / Mitigation Measure	When Required	Responsible Department
26.	3A 7-4	Prepare a Seismic Refraction Survey and Obtain Appropriate Permits for All On-Site and Off-site Elements East of Old Placerville Road. Prior to the commencement of grading and construction activities east of Old Placerville Road, the owner/applicant(s) for any discretionary development application shall retain a licensed geotechnical engineer to perform a seismic refraction survey. Project-related excavation activities shall be carried out as recommended by the geotechnical engineer. Excavation may include the use of heavy-duty equipment such as large bulldozers or large excavators, and may include blasting. Appropriate permits for blasting operations shall be obtained from the relevant City or county jurisdiction prior to the start of any blasting activities.	Ċ	CD (P)(E)(B)

į

Mitigation	Condition / Mitigation Measure	When	Responsible
Measure		Required	Department
27. 3A 14-1 4.8-1	 <i>Traffic and Parking Management Plan</i> Prior to the approval of the grading plan and or construction, the owner/applicant shall prepare construction traffic and parking management plan to the satisfaction of the City. Traffic Engineer and subject to review by any affected agencies, if necessary. The plan shall ensure that acceptable operating conditions on local roadways and freeway facilities are maintained. Measures typically used in traffic control plans include advertising of planned lane closures, warming signage, a flag person to direct traffic flows when needed, and methods to ensure continued access by energency vehicles. During project construction, access to existing land uses shall be maintained at all times, with detours used as necessary during road closures. At a minimum, the plan shall include the following: Description of trucks including number and size of trucks per day (i.e., 85 trucks per day), expected arrival/departure times, and truck circulation patterns. The plan simultaneously permitted in staging area, use of traffic control personnel, and specific signage. Description of streaging area including location, maximum number of trucks imultaneously permitted in staging area, use of traffic control personnel, and specific signage. Description of streage businesses and or bicycle and pedestrian facility closures routes for existing businesses and emergency vehicles, and use of manual traffic control. Description of driveway access plan including provisions for safe vehicular, pedestrian, and bicycle travel, minimum distance from any open trench, special signage, and private vehicle accesses. 	Ċ	CD (E), PW

CONDITIONS OF APPROVAL FOR THE RUSSELL RANCH LOTS 24 THROUGH 32 SUBDIVISION PROJECT (PN 17-288)

	Mitigation	Condition / Mitigation Measure	Whon	Demonstrie
	Measure		Required	Department
28.		<i>Prepare Traffic Control Plan.</i> Prior to construction, a Traffic Control Plan for roadways and intersections affected by		
		construction shall be prepared. The Traffic Control Plan shall designate haul routes and comply with requirements in the encroachment permits issued by the City of Rancho Cordova Sarramento County and Coltenens and control according in the Lity of Rancho		
		not limited to the City, if applicable. The Traffic Control Plan to be prepared by the		
		 project construction contractor(s) shall, at minimum, include the following measures: Maintaining the maximum amount of travel lane capacity during non-construction 		
		periods, possible, and advanced notice to drivers through the provision of construction signage.	Ċ	CD (E)
		• Maintaining alternate one-way traffic flow past the lay down area and site access when feasible.		
		• Heavy trucks and other construction transport vehicles shall avoid the busiest commute hours (7 a.m. to 8 a.m. and 5 p.m. to 6 p.m. on weekdavs).		
		• A minimum 72-hour advance notice of access restrictions for residents, businesses,		
		alternative routes and detours to enable for the avoidance of the immediate		
		construction zone.		
		• A phone number and community contact for inquiries about the schedule of the construction throughout the construction period. This information will be nosted in		
		a local newspaper, via the City's web site, or at City Hall and will be updated on a monthly basis		

	WEST OF EL D	WEST OF EL DORADO COUNTY LINE, EAST OF PLACERVILLE ROAD, AND NORTH OF WHITE ROCK TOAD SMALL-LOT VESTING TENTATIVE SUBDIVISION MAP	F WHITE RO	CK TOAD
	Mitigation Measure	Condition / Mitigation Measure	When Required	Responsible Department
29.	3A.2-4a 3A.2-4b	Develop and Implement a Plan to Reduce Exposure of Sensitive Receptors to Construction-Generated Toxic Air Contaminant Emissions. The owner/applicant(s) shall develop a plan to reduce the exposure of sensitive receptors to TACs generated by project construction activity. Each plan shall be developed by the owner/applicant(s) in consultation with SMAQMD. The plan shall be submitted to the City for review and approval before the approval of any grading plans.		
		The plan may include such measures as scheduling activities when the residences are the least likely to be occupied, requiring equipment to be shut off when not in use, and prohibiting heavy trucks from idling for more than 3 minutes. Applicable measures shall be included in all project plans and specifications for all project phases.	Ċ	CD (E)
		Signs shall be posted at all truck loading areas which indicate that diesel-powered trucks must be shut off when not in use for longer than 3 minutes on the premises in order to reduce idling emissions.		
		The implementation and enforcement of all measures identified in each plan shall be funded by the owner/applicant for the respective phase of development.		
30.	3B.2-3b	Conduct Project-Level Diesel Particulate Matter (DPM) Screening and Implement Measures to Reduce Annual DPM to Acceptable Concentrations. Screening-level DPM assessments shall be conducted for diesel-powered pump operations proposed within 200 feet of residences or other sensitive receptors. These analyses should include exact distances between the receptors and operations, and include the actual DPM emissions for the engines proposed. If the analysis shows an annual average DPM concentration from project operations at residences within 200 feet of the DPM source to be greater than 0.024 μ g/m3, the engine location shall be moved to a location where the annual average DPM concentration from project emissions at the residences is less than 0.024 μ g/m3. The acceptable concentration of 0.024 μ g/m3 was determined using the current OEHHA cancer potency factor and methodology for diesel exhaust (OEHHA 2003). If diesel exhaust concentrations at the affected receptor would be below 0.024 μ g/m3, then the cancer health risk would be less than 9.9 cancers in a million population.	Ċ	CD (E)

	Mitigation	Condition / Mitiaation Moacuus	NV ZI	
	Measure	Common / minigation measure	w hen Required	Responsible Department
31.	3B 4-1a	<i>Implement Greenhouse Gas Reduction Measures during Construction.</i> Prior to approval of a grading permit, the owner/applicant(s) shall stipulate that these measures be implemented within the project notes.		
		• Construction vehicles and equipment will be properly maintained at all times in accordance with manufacturer's specifications, including proper tuning and timing of engines. Equipment maintenance records and equipment design specification data sheets shall be kept on-site during construction and demolition activities and subject to inspection by the Sacramento Metropolitan Air Quality Management District (SMAQMD).	22 -	
		• Operators will turn off all construction vehicles and equipment and all delivery vehicles when not in use, and not allow idling for more than 3 minutes or for such other more restrictive time as may be required in law or regulation.	IJ	CD (E)(P)
		• On-site construction vehicles and equipment will use Air Resources Board (ARB)- certified biodiesel fuel if available (a minimum of B20, or 20 percent of biodiesel) except for those with warranties that would be voided if B20 biodiesel fuel were used. Prior to issuance of grading or demolition permits, the contractor shall provide documentation to the City that verifies whether any equipment is exempt; that a biodiesel supply has been secured; and that the construction contractor is aware that the use of biodiesel is required.		
		• A Solid Waste Diversion and Recycling Plan (or such other documentation to the satisfaction of the City) shall be in place that demonstrates the diversion from landfills and recycling of all nonhazardous, salvageable and re-useable wood, metal, plastic and paper products during construction and demolition activities. The Plan or other documentation shall include the name of the waste hauler, their assumed destination for all waste and recycled materials, and the procedures that will be followed to ensure implementation of this measure.		

	SMALL-LC	SMALL-LOT VESTING TENTATIVE SUBDIVISION MAP		
	Mitigation Measure	Condition / Mitigation Measure	When Required	Responsible Department
31. Cont.	3B 4-1a	• For those areas that would be disturbed as part of the U.S. 50 interchange improvements, it is anticipated that Caltrans would coordinate with the development and implementation of the overall project SWPPP, or develop and implement its own SWPPP specific to the interchange improvements, to ensure that water quality degradation would be avoided or minimized to the maximum extent practicable.	G	CD (E)(P)
		Mitigation for the off-site elements outside of the City of Folsom's jurisdictional boundaries shall be coordinated by the owner/applicant of each applicable project phase with El Dorado County and Caltrans.		1
32.	3A 4-1	Implement Additional Measures to Control Construction-Generated Greenhouse Gas Emissions Emissions Prior to approval of a grading permit, the owner/applicant(s) shall obtain the most current list of greenhouse gas reduction measures that are recommended by Sacramento Metropolitan Air Quality Management District (SMAQMD) and stipulate how those measures be implemented within the project notes. The owner/ applicant(s) may submit to the City and SMAQMD a report that substantiates why specific measures are considered infeasible for construction of that particular development phase and/or at that point in time. The report, including the substantiation for not implementing particular greenhouse gas reduction measures, shall be approved by the City, in consultation with SMAQMD prior to approval of a grading permit. In addition to SMAQMD-	J	CD (E)(P)
		regulations established by SMAQMD and California Air Resources Board.		

Page 17 of 109

Mitigation Measure	Condition / Mitigation Measure	When Required	Responsible Department	
3A.2-1g	Pay Off-site Mitigation Fee to SMAQMD to Off-Set NOX Emissions Generated by Construction of Off and On-site Elements.			
2	The owner/applicant(s) shall pay Sacramento Metropolitan Air Quality Management District a mitigation fee for the purpose of reducing NOX emissions to a less-than- significant level (i.e., less than 85 lb/day). The specific fee amounts shall be calculated when the daily construction emissions can be more accurately determined: that is, the City and the owner/applicants shall establish the phasing by which development would occur, and the owner/applicants shall develop a detailed construction schedule.			
	Calculation of fees associated with each project development phase shall be conducted by the owner/applicant(s) in consultation with Sacramento Metropolitan Air Quality Management District staff before the approval of grading plans by the City. The owner/applicant(s)for all project phases shall pay into Sacramento Metropolitan Air Quality Management District 's mitigation fund to further mitigate construction- generated emissions of NOX that exceed Sacramento Metropolitan Air Ouality	J	Sacramento Metropolitan Air Quality Management District	
	Management District 's daily emission threshold of 85 lb/day. The calculation of daily NOX emissions shall be based on the cost rate established by Sacramento Metropolitan Air Quality Management District at the time the calculation and payment are made. The determination of the final mitigation fee shall be conducted in coordination with Sacramento Metropolitan Air Quality Management District before any ground disturbance occurs for any project phase.		CD (E) (P)	

e

	Mitigation Measure	Condition / Mitigation Measure	When Required	Responsible Department
34.	3B.2-1a	Develop and Implement a Construction NOX Reduction Plan. Consistent with SMAQMD requirements, the owner/applicant shall provide a plan for demonstrating that the heavy-duty (> 50 horsepower) off-road vehicles to be used in the construction project, including owned, leased and subcontractor vehicles, will achieve a project wide fleet-average 20% NOX reduction.		
		Prior to construction, the owner/applicant's contractor shall submit to the SMAQMD a comprehensive inventory of all off-road construction equipment, equal to or greater than 50 horsepower, that will be used an aggregate of 40 or more hours during any portion of the construction. The inventory shall include the horsepower rating, engine production year, and projected hours of use or fuel throughput for each piece of equipment. The inventory shall be updated and submitted quarterly throughout the duration of the project, except that an inventory shall not be required for any 30-day period in which no construction activity occurs. At least 48 hours prior to the use of subject heavy-duty off-road equipment, the owner/applicant shall provide SMAQMD with the anticipated construction timeline including start date, and name and phone number of the project manager and on-site foreman.	G, I	SMAQMD
				10

CONDITIONS OF APPROVAL FOR THE RUSSELL RANCH LOTS 24 THROUGH 32 SUBDIVISION PROJECT (PN 17-288)

Page 19 of 109

	Mitigation	Condition / Mitigation Measure	When	Resnonsihle
	Measure	D	Required	Department
35.	3B.2-1b	Conduct Visible Emissions Testing and if Non-Compliance, Repair Equipment Immediately. The owner/applicant shall ensure that emissions from all off-road diesel powered equipment used on the project site do not exceed 40% opacity for more than three minutes in any one hour. Any equipment found to exceed 40% opacity (or Ringelmann 2.0) shall be repaired immediately, and the City and SMAQMD shall be notified within 48 hours of identification of non-compliant equipment. A visual survey of all in-operation equipment shall be made at least monthly, and a quarterly summary of the visual survey results shall be submitted throughout the duration of the project, except that the monthly summary shall not be required for any 30-day period in which no construction activity occurs. The monthly summary shall include the quantity and type of vehicles surveved as well as the dates of each survey.	G, I	SMAQMD
36.	3A 2-2	 SMAQMD Air Quality Mitigation Plan The owner/applicant shall implement all applicable measures in the Sacramento Metropolitan Air Quality Management District approved Folsom Plan Area Specific Plan Air Quality Mitigation Plan. 	G, I, B	SMAQMD CD (E)(P)

Page 20 of 109

	Mitigation Measure	Condition / Mitigation Measure	When Required	Responsible Department	1
37.	3A2-5 4.2-3	Naturally Occurring Asbestos Prior to the commencement of any site-disturbing activities, the owner/applicant shall demonstrate to the satisfaction of the Sacramento Metrovolitan Air Ovality.			1
		Management District that Naturally Occurring Asbestos does not exist on site. To demonstrate the owner/applicant shall obtain the services of a California Certified Geologist to conduct a thorough site investigation of the development area per the			
		protocol outlined in the California Geological Survey Special Report 124 to determine whether and where Naturally Occurring Asbestos is present in the soil and rock on the project site and/or areas that would be disturbed by the project. The site investigation			
		shall include the collection of three soil and rock samples per acre to be analyzed via the California Air Resources Board 435 Method, or other acceptable method agreed upon by Sacramento Metropolitan Air Quality Management District and the City. If the	U	SMAQMD CD (F)(P)	
		investigation determines that Naturally Occurring Asbestos is not present on the project site, then the owner/applicant shall submit a Geologic Exemption to Sacramento Metropolitan Air Ouality Management District as allowed under Title 17. Section			
		93105, Asbestos Airborne Toxic Control Measure for Construction, Grading, Quarrying, and Surface Mining (Asbestos ATCM). The owner/applicant shall submit proof of compliance with the above to the Community Development Department for			
		review and approval prior to the commencement of any site-disturbing activities.			
		If the site investigation determines that Naturally Occurring Asbestos is present on the project site, or alternatively if the owner/applicant elects to assume presence of trace Naturally Occurring Asbestos, then, prior to commencement of any ground disturbance			
		activity, the owner/applicant shall submit to the Sacramento Metropolitan Air Quality Management District for review and approval an Asbestos Dust Mitigation Plan, including but not limited to control account and the for the Arrow of the			
		vehicle speed limitations, application of water prior to and during ground disturbance, keening storage niles wet or covered and track out merions and sourced			_

CONDITIONS OF APPROVAL FOR THE RUSSELL RANCH LOTS 24 THROUGH 32 SUBDIVISION PROJECT (PN 17-288)

WEST OF EL DORADO COUNTY LINE, EAST OF PLACERVILLE ROAD, AND NORTH OF WHITE ROCK TOAD SMALL-LOT VESTING TENTATIVE SUBDIVISION MAP	WEDI UF EL D	WEDT OF ELEDORADO COUNT FLIPE, EAST OF FLACEKVILLE KUAD, AND NOKTH OF WHITE ROCK TOAD SMALL-LOT VESTING TENTATIVE SUBDIVISION MAP		
	Mitigation Measure	Condition / Mitigation Measure	When Required	Responsible
37. Cont.		The owner/applicant shall submit proof of compliance with the above to the Community Development Department for review and approval prior to the commencement of any site-disturbing activities. Upon approval of the Asbestos Dust Control Plan by the Sacramento Metropolitan Air Quality Management District , the owner/applicant shall ensure that construction contractors implement the terms of the plan throughout the construction period. If Naturally Occurring Asbestos is determined to be located on the surface of the project site, all surface soil containing Naturally Occurring Asbestos shall be replaced with clean soil or capped with another material (e.g., cinder or rubber), subject to review and annoval hv the City Envineer	U U	SMAQMD CD (E)(P)

				And a second second
	Mitigation Measure	Condition / Mitigation Measure	When Required	Responsible Department
38.	3A 2-1a 3A 2-1d 3A 2-1f	Basic Construction Emission Control Practices The owner/applicant shall implement Sacramento Metropolitan Air Quality Management District 's list of Basic Construction Emission Control Practices, Enhanced Fugitive Particulate Matter Dust Control Practices (listed below), and Enhanced Exhaust Control Practices or whatever mitigation measures are recommended by Sacramento Metropolitan Air Quality Management District at the time individual portions of the site undergo construction. In addition to Sacramento Metropolitan Air Quality Management District –recommended measures, construction operations shall comply with all applicable Sacramento Metropolitan Air Quality Management		
		regulations. The following shall be noted on Grading Plans and building construction plans:	G, I, B	SMAQMD CD (E)(P)
	2	 Basic Construction Emission Control Practices Water all exposed surfaces two times daily. Exposed surfaces include, but are not limited to soil piles, graded areas, unpaved parking areas, staging areas, and access roads. The owner/applicant shall not be permitted to use potable water from the City of Folsom water system for grading and/or construction while the City is in a stage 3 (water warning), stage 4 (water crisis), or stage 5 (water emergency) conservation stage as determined by the City and in conformance with Chapter 13.26 Water Conservation of the Folsom Municipal Code (FMC). The City may prohibit the use of its own potable water for grading and/or construction purposes on the project in its sole discretion regardless of the Water Conservation Stage. Conservation Stage. Cover or maintain at least two feet of free board space on haul trucks transporting soil, sand, or other loose material on the site. Any haul trucks that would be 		

Mitigation	Condition / Mitigation Measure	When	Doenoneihlo	
Measure		Required	Department	
3A 2-1a 3A 2-1d 3A 2-1f	 Use wet power vacuum street sweepers to remove any visible trackout mud or dirt onto adjacent public roads at least once a day. Use of dry power sweeping is prohibited. 			
	 Limit vehicle speeds on unpaved roads to 15 miles per hour (mph). All roadwave drivewave sidewalks marking lots to be mored should be considered. 			
	as soon as possible. In addition, building foundations shall be laid as soon as noused and the addition of the sound of the soon as nossible after orading nulses seeding or soil hinders are used.			
	Minimize idling time either by shutting equipment off when not in use or reducing			
	the time of idling to 5 minutes (as required by the state airborne toxics control measure [Title 13, Section 2485 of the California Code of Regulations]). Provide			
	 Maintain all construction equipment in proper working condition according to manufacturer's energifications. The equipment shall be observed by a surfacturer's energifications. 	U, I, D	CD (E)(P)	
	mechanic and determine to be running in proper condition before it is operated.			
	Enhanced Fugitive Particulate Matter Dust Control Practices – Soil Disturbance Areas			
	• Water exposed soil with adequate frequency for continued moist soil. However, do			
	Suspend excavation, grading, and/or demolition activity when wind speeds exceed			
	20 mph.			
	• Install wind breaks (e.g., plant trees, solid fencing) on windward side(s) of			
	Plant vegetative ground cover (fast-germinating native grass seed) in disturbed areas			

Page 24 of 109

Mitigation Mitigation Moscue	Mitioation	Condition / Mitiration Money		
	Measure	COMMINDIN / INTILIZATION MEASURE	when Required	Responsible Department
38. Cont.	3A 2-1a 3A 2-1d 3A 2-1f	 Enhanced Fugitive Particulate Matter Dust Control Practices – Unpaved Roads Install wheel washers for all exiting trucks, or wash off all trucks and equipment leaving the site. Treat site accesses to a distance of 100 feet from the paved road with a 6 to 12-inch layer of wood chips, mulch, or gravel to reduce generation of road dust and road dust carryout onto public roads. Post a publicly visible sign with the telephone number and person to contact at the construction site regarding dust complaints. This person shall respond and take corrective action within 48 hours. The phone number of Sacramento Metropolitan Air Quality Management District and the City contact person shall also be posted to ensure compliance. 	G, I, B	SMAQMD CD (E)(P)
	ž	Enhanced Exhaust Control Practices The owner/applicant shall provide a plan, for approval by the City of Folsom Community Development Department and Sacramento Metropolitan Air Quality Management District , demonstrating that the heavy-duty (50 horsepower [hp] or more) offroad vehicles to be used in the construction project, including owned, leased, and subcontractor vehicles, will achieve a project wide fleet-average 20% NOX reduction and 45% particulate reduction compared to the most current California Air Resources Board (ARB) fleet average that exists at the time of construction. Acceptable options for reducing emissions may include use of late-model engines, low-emission diesel products, alternative fuels, engine retrofit technology, after-treatment products, and/or other options as they become available.		

Page 25 of 109

Mesure3A 2-1aThe owner/applicant shall submit to the City of Folsom Community Development3A 2-1dDepartment and Sacramento Metropolitan Air Quality Management District a3A 2-1fDepartment and Sacramento Metropolitan Air Quality Management District a3A 2-1fDepartment and Sacramento Metropolitan Air Quality Management District a3A 2-1fDepartment and Sacramento Metropolitan Air Quality Management District a3A 2-1fDopp that would be used an aggregate of 40 or more hours during any portion of the50 hp, that would be used an aggregate of a or more hours during any portion of the50 hp, that would be used an aggregate of a or more hours during any portion of the50 hp, that would be used an aggregate of a or more hours during any portion of the50 hp, that would be used an aggregate of any 30-day period in which no construction51 that an inventory shall not be required for any 30-day period in which no construction52 that an inventory shall not be required for any 30-day period in which no construction54 that an inventory shall not be required for any 30-day period in which no construction55 that an inventory shall not be required for any 30-day period in which no construction56 that an inventory shall not be required for any 30-day period in which another that an inventory shall period in which and
Measure 2-1a 2-1f
3A 3A 3A 3A

٩

	NDITIONS OF A WEST OF EL DO	CONDITIONS OF APPROVAL FOR THE RUSSELL RANCH LOTS 24 THROUGH 32 SUBDIVISION PROJECT (PN 17-288) WEST OF EL DORADO COUNTY LINE, EAST OF PLACERVILLE ROAD, AND NORTH OF WHITE ROCK TOAD SMALL-LOT VESTING TENTATIVE SUBDIVISION MAP	SION PROJEC F WHITE ROO	T (PN 17-288) CK TOAD
	Mitigation Measure	Condition / Mitigation Measure	When Required	Responsible
38. Cont.	38. 3A 2-1a Cont. 3A 2-1a 3A 2-1f	If at the time of grading and/or construction, Sacramento Metropolitan Air Quality Management District has adopted a regulation or new guidance applicable to construction emissions, compliance with the regulation or new guidance may completely or partially replace this mitigation if it is equal to or more effective than the mitigation contained herein, and if Sacramento Metropolitan Air Quality Management District so permits. Such a determination shall be supported by a project-level analysis and be approved by Sacramento Metropolitan Air Quality Management District	G, I, B	SMAQMD CD (E)(P)

• • • • • •			
Mitigation Measure	Condition / Mitigation Measure	When Required	Responsible Department
39. 3A 2-1h	Analyze and Disclose Projected PM10 Emission Concentrations at Nearby Sensitive Receptors Resulting from Construction of Off-site Elements. Prior to construction of each off-site element located in Sacramento County that would involve site grading or earth disturbance activity that would exceed 15 acres in one day, the responsible agency or its selected consultant shall conduct detailed dispersion modeling of construction-generated PM10 emissions pursuant to Sacramento Metropolitan Air Quality Management District guidance that is in place at the time the analysis is performed.		
	Sacramento Metropolitan Air Quality Management District emphasizes that PM10 emission concentrations at nearby sensitive receptors be disclosed in project-level CEQA analysis. Each project-level analysis shall incorporate detailed parameters of the CEQA analysis. Each project-level analysis shall incorporate detailed parameters of the CEQA analysis. Each project-level analysis shall incorporate detailed parameters of the construction equipment and activities, including the year during which construction activity would construction equipment and activities, including the year during which construction would be performed, as well as the proximity of potentially affected receptors, including receptors proposed by the project that exist at the time the construction activity would concur. If the modeling analysis determines that construction activity would result in an exceedance or substantial contribution to the CAAQS and NAAQS at a nearby receptor, then the owner/applicant(s)shall require their respective contractors to implement additional measures for controlling construction-generated PM10 exhaust emission and fugitive PM10 dust emissions in accordance with Sacramento Metropolitan Air Quality Management District guidance, requirements, and/or rules that apply at the time the project-level analysis is performed. It is likely that these measures would be the same or similar to those listed as Enhanced Fugitive PM Dust Control Practices for Soil Disturbance Areas and Unpaved Roads and Enhanced Exhaust Control Practices. Disturbance Areas and Unpaved Roads and Enhanced Exhaust Control Practices for Soil Disturbance Areas and Unpaved Roads and Enhanced Exhaust Control Practices. Disturbance Areas and Unpaved Roads and Enhanced Exhaust Control Practices. Disturbance Areas and Unpaved Roads and Enhanced Exhaust Control Practices. Disturbance Areas and Unpaved Roads and Enhanced Exhaust Control Practices. Disturbance Areas and Unpaved Roads and Enhanced Exhaust Control Practices. Disturbance Areas and Unpaved Roads an	G, I, B	SMAQMD CD (E)(P)
	in consultation with the affected oversight agency(ies) (i.e., Sacramento County or Caltrans).		

		SMALL-LOT VESTING TENTATIVE SUBDIVISION MAP		
	Mitigation Measure	Condition / Mitigation Measure	When Required	Responsible Department
40.	3B.2-1c	 Implement Fugitive Dust Control Measures and a Particulate Matter Monitoring Program during Construction. The owner/applicant shall implement fugitive dust control measures and a particulate matter monitoring program during construction. The owner/applicant shall ensure implementation of dust control measures and a particulate matter monitoring program during each phase of construction. Dust control measures may include, but are not limited to, the following: minimize on-site construction vehicle speeds on unpaved surfaces; post speed limits; suspend grading operations when wind is sufficient to generate visible dust clouds; post speed limits; suspend grading operations when wind is sufficient to generate visible dust clouds; post speed limits; enter, use gravel, cover, or spray a dust-control agent on all haul roads; prohibit no open burning of vegetation during project construction; clip or deliver vegetative material to waste-to-energy facilities; recestablish vegetation as soon as possible after construction and maintain vegetation consistent with the parameters established in Mitigation Measure 3B.2.1 a; clean earthmoving construction equipment with water once daily and clean all haul trucks leaving the site; and water and keep moist exposed earth surfaces, graded areas, storage piles, and haul roads as needed to prevent fugitive dust. 	G, I, B	SMAQMD CD (E)(P)
41.	3B.11-1a	<i>Limit Construction Hours.</i> Construction activities shall be limited to daylight hours between 7:00 a.m. and 6:00 p.m. Monday through Friday, and 9:00 a.m. and 5:00 p.m. on Saturday. No construction shall be allowed on Sundays or holidays.	G, I, B	CD (E)(P)
42.	3B.11-1b	<i>Minimize Noise from Construction Equipment and Staging.</i> Construction equipment noise shall be minimized during project construction by muffling and shielding intakes and exhaust on construction equipment (per the manufacturer's specifications) and by shrouding or shielding impact tools, where used. The City's construction specifications shall also require that the contractor select staging areas as far as feasibly possible from sensitive receptors.	G, I, B	CD (E)(P)

	Mitimation			
	Measure	Condition / Mitugation Measure	When Required	Responsible Department
43.	3B.11-1c	<i>Maximize the Use of Noise Barriers.</i> Construction contractors shall locate fixed construction equipment (such as compressors and generators) and construction staging areas as far as possible from nearby residences. If feasible, noise barriers shall be used at the construction site and staging area. Temporary walls, stockpiles of excavated materials, or moveable sound barrier curtains would be appropriate in instances where construction noise would exceed 90 dBA and occur within less than 50 feet from a sensitive receptor. The final selection of noise barriers will be subject to the City's approval and shall provide a minimum 10 dBA reduction in construction noise levels.	G, I, B	CD (E)(P)
44.	3B.11-1d	Prohibit Non-Essential Noise Sources During Construction. No amplified sources (e.g., stereo "boom boxes") shall be used in the vicinity of residences during project construction.	G, I, B	CD (E)(P)
45.	3B.11-1e	<i>Monitor Construction Noise and Provide a Mechanism for Filing Noise Complaints.</i> The owner/applicant shall provide an on-site complaint and enforcement manager that shall track and respond to noise complaints during grading and construction. The City shall also provide a mechanism for residents, businesses, and agencies to register complaints with the City if construction noise levels are overly intrusive or construction occurs outside the required hours.	G, I, B	CD (E)(P)

Page 30 of 109

	Mitigation Measure	Condition / Mitigation Measure	When Required	Responsible Department
46.	3A 11-1 3B 1-3a	<i>Implement Noise-Reducing Construction Practices, Prepare and Implement a Noise Control Plan, and Monitor and Record Construction Noise near Sensitive Receptors.</i> The owner/applicant shall prepare and implement a construction noise management plan. This plan shall identify specific measures to ensure compliance with the noise control measures specified below. The noise control plan shall be submitted to the City of Folsom before any noise-generating construction activity begins and shall be noted on Grading Plans and building construction plans. Grading and construction shall not commence until the construction noise management plan is approved by the City of Folsom.		
		 Noise-generating construction operations shall be limited to the hours between 7 a.m. and 7 p.m. Monday through Friday, and between 8 a.m. and 5 p.m. on Saturdays. No construction is allowed on Sundays. These hours may be expanded to include Saturday and Sunday between 8 a.m. and 6 p.m. provided there are no sensitive receptors within 1500 feet, subject to the sole discretion of the city. All construction equipment and equipment staging areas (including rock crushing operations) shall be located as far as possible from nearby noise-sensitive land uses. All construction equipment shall be properly maintained and equipped with noise-reduction intake and exhaust mufflers and engine shrouds, in accordance with manufacturers' recommendations. Equipment engine shrouds shall be closed during equipment operation. 	G, I, B	CD (P)(E)(B)
		 idling. Individual operations and techniques shall be replaced with quieter procedures (e.g., using welding instead of riveting, mixing concrete off- site instead of on-site). 	E I	

	Mitigation Measure		Condition / Mitigation Measure	When	Responsible
	AINCRATH			Kequired	Department
46. Cont.	3A 11-1 3B1-3a	•	Noise-reducing enclosures shall be used around stationary noise-generating equipment (e.g., compressors and generators) as planned phases are built out and future noise sensitive receptors are located within close proximity to future construction activities.		
		•	Written notification of construction activities shall be provided to all noise-sensitive receptors located within 850 feet of construction activities. Notification shall include anticipated dates and hours during which construction activities are anticipated to occur and contact information, including a daytime telephone number, for the project representative to be contacted in the event that noise levels are deemed excessive. Recommendations to assist noise-sensitive land uses in reducing interior noise levels (e.g., closing windows and doors) shall also be included in the notification.	G, I, B	CD (P)(E)(B)
		•	To the extent feasible, acoustic barriers (e.g., lead curtains, sound barriers) shall be constructed to reduce construction-generated noise levels at affected noise-sensitive land uses. The barriers shall be designed to obstruct the line of sight between the noise-sensitive land use and on-site construction equipment. When installed properly, acoustic barriers can reduce construction noise levels by approximately 8–10 dB (EPA 1971).		
		•	When future noise sensitive uses are within close proximity to prolonged construction noise, noise-attenuating buffers such as structures, truck trailers, or soil piles shall be located between noise sources and future residences to shield sensitive receptors from construction noise.		
47.	3B.16-3a	Min Un Un Un Un Un Un Un Un Un Un Un Un Un	<i>Minimize Utility Conflicts by Implementing an Underground Services Alert.</i> Underground utilities and service connections shall be identified prior to commencing any excavation work through the implementation of an Underground Services Alert (USA). The exact utility locations will be determined by hand-excavated test pits dug at locations determined and approved by the construction manager (also referred to as "pot-holing"). Temporary disruption of service may be required to allow for construction. No service on such lines would be disrupted until prior approval is received from the construction manager (and the construction manager).	U	CD (E)

Page 32 of 109

<i>Prepare and Implement the Appropriate Grading and Erosion Control Plan.</i> Prior to issuance of a grading permit, the owner/applicant shall retain a California Registered Civil Engineer to prepare a grading and erosion and sedimentation control plan. The grading and erosion and sedimentation control plan shall be submitted to the Community Development Department prior to issuance of a grading permit. The plan shall be consistent with the Folsom Plan Area Grading Specifications, the City's Grading Ordinance, the state's NPDES permit, the FPASP preliminary grading plans and shall include the site-specific grading associated with development for all project
The plans referenced above shall include the location, implementation schedule, and maintenance schedule of all erosion and sediment control measures, a description of measures designed to control dust and stabilize the construction-site road and entrance, and a description of the location and methods of storage and disposal of construction materials. Erosion and sediment control measures could include the use of temporary detention basins, berms, swales, wattles, and silt fencing, and covering or watering of stockpiled soils to reduce wind erosion. Stabilization on steep slopes could include construction of retaining walls and reseeding with vegetation after construction. Stabilization of construction entrances to minimize trackout (control dust) is commonly achieved by installing filter fabric and crushed rock to a depth of approximately 1 foot.
The owner/applicant(s) shall ensure that the construction contractor is responsible for securing a source for transportation and deposition of excavated materials.
<i>Erosion Control Plan</i> Prior to the approval of the final facilities design, commencement of grading and/or construction activities, the owner/applicant shall submit an erosion control plan to the City for review and approval. The plan shall identify protective measures to be taken during excavation, temporary stockpiling, any reuse or disposal, and revegetation. Specific techniques may be based upon geotechnical reports, the Erosion and Sediment Control Handbook of the State of California Department of Conservation, and shall comply with all updated City standards.

		SMALL-LOT VESTING TENTATIVE SUBDIVISION MAP		
	Mitigation Measure	Condition / Mitigation Measure	When Required	Responsible Department
50.	3A7-3	<i>Erosion and sedimentation control measures</i> Erosion and sedimentation control measures shall be incorporated into all grading and/or construction plans. These measures shall conform to the City of Folsom requirements and the County of Sacramento <i>Erosion and Sedimentation Control</i> <i>Standards and Specifications</i> -current edition and as directed by the Community Development Department.	Ċ	CD (E)
51.	3A 9-1	 Acquire Appropriate Regulatory Permits and Prepare and Implement Stormwater Pollution Prevention Plan (SWPPP) and Best Management Practices (BMPs). The owner/applicant(s) of all projects disturbing one or more acres (including phased construction of smaller areas which are part of a larger project) shall obtain coverage under the State Water Resources Control Board's National Pollution Discharge Elimination System stormwater permit for general construction activity (Order 2009-0009-DWQ), including preparation and submittal of a project-specific Storm Water Pollution Prevention Permit at the time the Notice of Intent is filed. The Storm Water Pollution Prevention Permit and other appropriate plans shall identify and specify: 0009-DWQ), including preparation and submittal of a project-specific Storm Water Pollution Prevention Permit and other appropriate plans shall identify and specify: the use of an effective combination of robust erosion and sediment control BMPs and construction techniques accepted by the local jurisdictions for use in the project area at the time of construction, that shall reduce the potential for runoff and the release, mobilization, and exposure of pollutants, including legacy sources of mercury from project-related construction sites. These may include but would not be limited to temporary erosion control and soil stabilization measures, sedimentation pode, inlet protection, perforated riser pipes, check dams, and slit fences the implementation of approved local plans, non-stormwater management controls, responsibilities; the polluting fuels to be used during construction and maintenance responsibilities; the pollutants that are likely to be used during construction and contingers, including the spills of hazardous wate and orbitary toperation; spill prevention and contingency measures, including fuels, lubricants, and other types of materials used for equipment operation; spills of hazardous wate and of hazardous materials used for e	J	CD (E)

Page 34 of 109

Mitigation Measure	Condition / Mitigation Measure	When Required	Responsible Department
51. 3A 9-1 Cont.	 personnel training requirements and procedures that shall be used to ensure that workers are aware of permit requirements and proper installation methods for BMPs specified in the Storm Water Pollution Prevention Permit; and the appropriate personnel responsible for supervisory duties related to implementation of the Storm Water Pollution Prevention Permit. 		
	Where applicable, Best Management Practices identified in the Storm Water Pollution Prevention Permit shall be in place throughout all site work and construction/demolition activities and shall be used in all subsequent site development activities. Best Management Practices may include, but are not limited to, such measures as those listed below:		
	 Implementing temporary erosion and sediment control measures in disturbed areas to minimize discharge of sediment into nearby drainage conveyances, in compliance with state and local standards in effect at the time of construction. These measures may include silt fences, staked straw bales or wattles, sediment/silt basins and traps, geofabric, sandbag dikes, and temporary vegetation. Establishing permanent vegetative cover to reduce erosion in areas disturbed by construction by slowing runoff velocities, trapping sediment, and enhancing filtration and transpiration. Using drainage swales, ditches, and earth dikes to control erosion and runoff by conveying surface runoff down sloping land, intercepting and diverting runoff to a watercourse or channel, preventing sheet flow over sloped surfaces, preventing runoff accumulation at the base of a grade, and avoiding flood damage along roadways and facility infrastructure. 	Ċ	CD (E)
	A copy of the approved Storm Water Pollution Prevention Permit shall be maintained and available at all times on the construction site		

	A CONTRACT TO A TRANSPORTATION FOR THE SUBDIVISION INTER			
Mitigation Measure	Condition / Mitigation Measure	When Required	Responsible Department	
3A-9.2	 <i>Prepare and Submit Final Drainage Plans and Implement Requirements Contained in Those Plans.</i> The owner/applicant(s) shall submit final drainage plans to the City demonstrating that off-site upstream runoff will be appropriately conveyed through the Folsom Plan Arca, and that project-related on-site runoff will be appropriately conveyed and contained in detention basins or managed through other improvements (e.g., source controls, biotechnical stream stabilization) to reduce flooding and hydromodification impacts and provide water quality treatment. The plans shall include, but not be limited to, the following items: an accurate calculation of pre-project and post-project runoff scenarios, obtained using appropriate engineering methods, that accurately evaluates potential changes to runoff, including increased surface montf; nuoff calculations for the 10-year and 100-year (0.01 AEP) storm events (and other, smaller storm events as required) shall be performed and the trunk drainage pipeline sizes confirmed based on alignments and detention facility locations finalized in the design phase; a description of the proposed maintenance program for the on-site drainage system; project-specific standards for installing damage systems; City flood control design requirements and measures designed to comply with them, hydromodification and maintain current stream geomorphology. These Best Management Practices will be designed and contructed in accordance with the forthcoming Stormwater Quality Partnership Hydromodification Management Plan (to be adopted by the Regional Water Quality Control Board) and may include, but are not limited to, the following: 	Э Э	CD (E)	

	Mitigation Measure	Condition / Mitigation Measure	When Required	Responsible
			namhaar	
52.	3A-9.2	Use of Low Impact Development (LID) techniques to limit increases in stormwater		
Cont.		runoff at the point of origination (these may include, but are not limited to: surface		
		[e.g., porous pavement]; impervious surfaces disconnection; and trees planted to		
		intercept stormwater);		
		Enlarged detention basins to minimize flow changes and changes to flow duration characteristics;		
		Bioengineered stream stabilization to minimize bank erosion, utilizing vegetative		
		enhancement of riparian habitat and maintenance of natural hydrologic and channel		
		 Minimize slope differences between any stormwater or detention facility 	IJ	CD (E), PW
		outfall channel with the existing receiving channel gradient to reduce flow velocity; and		
		Minimize to the extent possible detention basin, bridge embankment, and other		
		encroachments into the channel and floodplain corridor, and utilize open bottom box culverts to allow sediment passage on smaller drainage courses.		
		The final drainance alon choll demonstrate to the orthogonal model of the final drainance of the second		
		Community Development and Public Works Denartments that 100-year (0.01 AFP)		
		flood flows would be appropriately channeled and contained, such that the risk to		
		people or damage to structures within or down gradient of the Folsom Plan Area would		
		live occur, and that injunctineation would not be increased from pre-development levels such that existing stream geomorphology would be changed (the range of		
		conditions should be calculated for each receiving water if feasible, or a conservative		
		estimate should be used, e.g., an Ep of $1 \pm 10\%$ or other as approved by the Sacramento Stormwater Onolity Boutmondy of C_{141} , c_{151} , c_{251} ,		

Page 37 of 109

	DIVERSION AND A PARTING LENIATIVE SUBDIVISION MAP	a martine and		
Mitigation Measure	Condition / Mitigation Measure	When Required	Responsible Department	
3A 9-3	 <i>Develop and Implement a BMP and Water Quality Maintenance Plan.</i> A detailed BMP and water quality maintenance plan shall be prepared by a qualified engineer retained by the owner/applicant(s) for the project. The plan shall finalize the water quality improvements and further detail the structural and nonstructural BMPs proposed for the project. The plan shall include the elements described below. A quantitative hydrologic and water quality analysis of proposed conditions 			
	 incorporating the proposed drainage design features. Predevelopment and post development calculations demonstrating that the proposed water quality BMPs meet or exceed requirements established by the City of Folsom and including details regarding the size, geometry, and functional timing of storage and release pursuant to the latest edition of the "Stormwater Quality Design Manual for Sacramento and South Placer Regions" (the City's MS4NPDES permit, page 46) and El Dorado County's NPDES SWMP (County of El Dorado 2004). Source control programs to control water quality pollutants on the SPA, which may 	IJ	CD (E)	
	 include but are not limited to recycling, street sweeping, storm drain cleaning, household hazardous waste collection, waste minimization, prevention of spills and illegal dumping, and effective management of public trash collection areas. A pond management component for the proposed basins that shall include management and maintenance requirements for the design features and BMPs, and responsible parties for maintenance and funding. LID control measures shall be integrated into the BMP and water quality 			
	 maintenance plan. These may include, but are not limited to: surface swales; replacement of conventional impervious surfaces with pervious surfaces (e.g., porous pavement); impervious surfaces disconnection; and trees planted to intercept stormwater. 			

Mitigation	Condition / Mitigation Measure	When	Responsible
Measure		Required	Department
	 New stormwater facilities shall be placed along the natural drainage courses within the SPA to the extent practicable so as to mimic the natural drainage patterns. The reduction in runoff as a result of the LID configurations shall be quantified based on the runoff reduction credit system methodology described in "Stormwater Quality Design Manual for the Sacramento and South Placer Regions, Chapter 5 and Appendix D4" (SSQP 2007b) and proposed detention basins and other water quality BMPs shall be sized to handle these runoff volumes. 	Ċ	CD (E)
	For those areas that would be disturbed as part of the U.S. 50 interchange improvements, it is anticipated that Caltrans would coordinate with the development and implementation of the overall project SWPPP, or develop and implement its own SWPPP specific to the interchange improvements, to ensure that water quality degradation would be avoided or minimized to the maximum extent practicable. Mitigation for the off-site improvements outside of the City of Folsom's jurisdictional boundaries shall be coordinated by the owner/applicant of each applicable project phase with El Dorado County and Caltrans.		

	Mitioation	Condition / Mitication Manual		
	Measure		w nen Required	Responsible Department
54.	3A 8.7	Prepare and Implement a Vector Control Plan in Consultation with the Sacramento- Yolo Mosquito and Vector Control District. To ensure that the operation and design of the stormwater system, including multiple planned detention hasing is consistent with the recommendations of the Sommatch		
		Yolo Mosquito and Vector Control District regarding mosquito control, the owner/applicant shall prepare and implement a Vector Control Plan. This plan shall be prepared in coordination with the Sacramento-Yolo Mosquito and Vector Control District and shall be submitted to the City for approval prior to issuance of the grading permit for the proposed detention basins under the City's jurisdiction.		
		The plan shall incorporate specific measures deemed sufficient by the City to minimize public health risks from mosquitoes, and as contained within the Sacramento-Yolo Mosquito and Vector Control District BMP Manual (Sacramento-Yolo Mosquito and Vector Control District 2008). The plan shall include, but is not limited to, the following components:	C	CD (E) Sacramento County
		 Description of the project. Description of detention basins and all water features and facilities that would control on-site water levels. Goals of the plan. 		
		 II. public concation and awareness; iii. sanitary methods used (e.g., disposal of garbage); iv. mosquito control methods used (e.g., fluctuating water levels, biological agents, pesticides, larvacides, circulating water); and v. stormwater management 		

Mitigation			
Measure	e Condition / Mitigation Measure	When Required	Responsible Department
54. 3A 8.7 Cont.	• Long-term maintenance of the detention basins and all related facilities (e.g., specific ongoing enforceable conditions or maintenance by a homeowner's association).		
	To reduce the potential for mosquitoes to reproduce in the detention basins, the owner/applicant(s) shall coordinate with the Sacramento-Yolo Mosquito and Vector Control District to identify and implement BMPs based on their potential effectiveness for the site conditions. Potential BMPs could include, but are not limited to, the following:		
	 build shoreline perimeters as steep and uniform as practicable to discourage dense plant growth; 		
	• perform routine maintenance to reduce emergent plant densities to facilitate the ability of mosquito predators (i.e., fish) to move throughout vegetated area;	Ċ	CD (E) Sacramento
	• design distribution piping and containment basins with adequate slopes to drain fully and prevent standing water. The design slope should take into consideration buildup of sediment between maintenance periods. Compaction during grading may also be needed to social chaming and continue.		County
	 coordinate cleaning of catch basins, drop inlets, or storm drains with mosquito treatment operations; 		
	 enforce the prompt removal of silt screens installed during construction when no longer needed to protect water quality; 		
	• if the sump, vault, or basin is sealed against mosquitoes, with the exception of the inlet and outlet, submerge the inlet and outlet completely to reduce the available surface area of water for mosquito evolution (female mosquitoes can fluctuated)		
	pipes); and		
	• design structures with the appropriate pumping, piping, valves, or other necessary equipment to allow for easy dewatering of the unit if necessary (Sacramento Yolo		

Page 41 of 109

CO	NDITIONS OF A WEST OF EL D	CONDITIONS OF APPROVAL FOR THE RUSSELL RANCH LOTS 24 THROUGH 32 SUBDIVISION PROJECT (PN 17-288) WEST OF EL DORADO COUNTY LINE, EAST OF PLACERVILLE ROAD, AND NORTH OF WHITE ROCK TOAD SMALL-LOT VESTING TENTATIVE SUBDIVISION MAP	SION PROJEC F WHITE RO	CT (PN 17-288) CK TOAD
	Mitigation Measure	Condition / Mitigation Measure	When Required	Responsible Department
55.	3B.9-1b	<i>Properly Dispose of Hydrostatic Test Water and Construction Dewatering in</i> <i>Accordance with the Central Valley Regional Water Quality Control Board</i> All hydrostatic test water and construction dewatering shall be discharged to an approved land disposal area or drainage facility in accordance with Central Valley RWCQB requirements. The City or its construction contractor shall provide the Central Valley RWQCB with the location, type of discharge, and methods of treatment and monitoring for all hydrostatic test water discharges. Emphasis shall be placed on those discharges that would occur directly to surface water bodies.	U	CD (E)
56.		State and Federal Permits The owner/applicant shall obtain all required State and Federal permits and provide evidence that said permits have been obtained, or that the permit is not required, subject to staff review prior to approval of any grading or improvement plan.	G, I	CD (P)(E)

Page 42 of 109

Mi	Mitigation Measure	Condition / Mitigation Measure	When Required	Responsible Department
57. 3A 3-1a		Clean Water Act Sections 401 and 404 Permits		
3A 3-1b		Prior to the approval of grading and improvement plans and before any groundbreaking activity associated with each distinct project phase the owner/amplicant shall secure all		
- - - -	_	necessary permits obtained under Sections 401 and 404 of the Clean Water Act or the		
4.3-11(a)		State's Porter-Cologne Act and implement all permit conditions for the proposed project. All permits, regulatory approvals, and permit conditions for effects on wetland		
	ц.	habitats shall be secured and conditions implemented before implementation of any		
		grading activities within 250 feet of Waters of the U.S, or wetland habitats, including Waters of the State, that potentially support federally-listed species. or within 100 feet		
	0	of any other Waters of the U.S. or wetland habitats, including Waters of the State. The		
		owner/applicant shall adhere to all conditions outlined in the permits. The	, (
	5 C	accordance with United States Army Corps Of Engineers and the Central Valley	<u>ر</u> , ۱	UD(P)(E) United States
	Ц Ц	Regional Water Quality Control Board) the acreage of all wetlands and other Waters of the TIS that would be removed lost and/or decoded with invaluants of the test.		Army Corps.
		project. Wetland habitat shall be restored, enhanced, and/or replaced at an acreage and		Ut Engineers Central Vallev
	<u> </u>	location and by methods agreeable to United States Army Corps Of Engineers, the		Regional
	קר	Central Valley Kegional Water Quality Control Board, and the City, as appropriate, depending on agency jurisdiction, and as determined during the Section 401 and Section		Water Quality
	4	404 permitting processes. The boundaries of the 404 permit, including required buffers		
	ζαί Π	shall be shown on the grading plans.		
		All mitigation requirements to satisfy the requirements of the City and the Central Valley Regional Water Ouslity Control Board for immore on the unit installed		
	ت ¤ `	wetlands beyond the jurisdiction of United States Army Corps Of Engineers, shall be determined and implemented before grading plans are survived		
	2	www		
	A [S	All wetland mitigation compliance reports submitted to the Army Corps of Engineers shall also be conied concurrently to the City		

	Mitigation	Condition / Mitigation Measure	When	Responsible
	Measure		Required	Department
58.	4.3-11	<i>Water Quality Certification</i> A water quality certification pursuant to Section 401 of the Clean Water Act is required before issuance of the record of decision and before issuance of the Section 404 permit. Before construction in any areas containing wetland features, the owner/applicant shall	Ċ	CD (E)
		obtain water quality certification for the project. Any measures required as part of the issuance of water quality certification shall be implemented pursuant to the permit conditions.		
59.	3A3-4a.	Master Streambed Alteration Agreement The owner/annlicant shall amend if necessary and implement the original Section 1400		
	4.3-11 (b)	Master Streambed Alteration Agreement received from California Department of Fish and Wildlife for all construction activities that would occur in the bed and bank of		
		California Department of Fish and Wildlife jurisdictional features within the project site. As outlined in the Master Streambed Alteration Agreement the owner/annicont		
		shall submit a Sub-Notification Form (SNF) to California Department of Fish and		
		Wildlife 60 days prior to grading and/or the commencement of construction to notify California Department of Fish and Wildlife of the project.	IJ	CD(P)(E)
		Any conditions of issuance of the Master Streambed Alteration Agreement shall be	÷	California Department of
		Implemented as part of those project construction activities that would adversely affect the bed and bank within on-site drainage channels subject to California Department of		Fish and Wildlife
		Fish and Wildlife jurisdiction. The agreement shall be executed by the owner/applicant and California Department of Fish and Wildlife before the approval of any grading or		
		improvement plans or any construction activities in any project phase that could potentially affect the bed and bank of on-site drainage channels under California		
		Department of Fish and Wildlife jurisdiction.		

Page 44 of 109

	SMALL-LC	SMALL-LOT VESTING TENTATIVE SUBDIVISION MAP		
	Mitigation Measure	Condition / Mitigation Measure	When Required	Responsible Department
60.	3B 3-1c	 Restore All Waters Impacted by Trenching and Temporary Construction Staging For all crossings of waters of the U.S. or State in which the use of trenchless technologies are not feasible, the City shall ensure that all waters impacted by trenching activities are restored to pre-project conditions. In addition, within 30 days following project construction, the owner/applicant shall ensure that all temporary construction staging areas within waters of the U.S. or State are restored to preproject conditions. At minimum, the City shall ensure that the following measures are implemented during construction: Conduct trenching and construction activities across drainages during low-flow (e.g., <1 to 2 cfs) or dry periods as feasible; If working in active channels, install cofferdam upstream and downstream of stream crossing to separate construction area from flowing waterway; Place sediment curtains upstream and downstream of the construction zone to prevent sediment disturbed during trenching activities from being transported and deposited outside of the construction zone; Locate spoil sites such that they do not drain directly into the drainages or seasonal wetlands; Store equipment and materials away from the drainages and wetland areas; Prepare and implement a revegetation plan to restore vegetation in all temporarily disturbed wetlands and other waters using native species seed mixes and container plant material that are appropriate for existing hydrological conditions. 	J	CD (E)

	Mitigation	Condition / Mitigation Measure	When	Denoneihle	
	Measure		Required	Department	
60. Cont.	3B 3-1c	Prior to the approval of grading and improvement plans and before any groundbreaking activity associated with grading and construction requiring fill of wetlands or other waters of the U.S. or waters of the state, the owner/applicant shall submit a wetland mitigation and monitoring plan (MMP) for the restoration of these waters within the selected water alignment to the US Army Corps of Engineers (USACE) and Central Valley Regional Water Quality Control Board (RWQCB) for review and approval of those portions of the plan over which they have jurisdiction. The Mitigation and Monitoring Plan (MMP) would have to be approved prior to issuance of a Section 404 permit. Once the final MMP is approved and implemented, mitigation monitoring shall continue for a minimum of 5 years from completion of restoration activities, or human intervention (including recontouring and grading), or until the performance standards identified in the approved MMP have been met, whichever is longer.	U	CD (E)	1
1		 At minimum, the MMP shall provide the following information: A description and drawings showing the existing contours (elevation) and existing vegetation of the waters of the U.S. and State that would be impacted through trenching activities. This information shall include site photographs taken at each impacted water. 			
		 Methods used to ensure that trenching within waters of the U.S. and State do not adversely alter existing hydrology, including the draining of the waters (e.g., use of cut-off walls). The methods used to restore the site to the original contour and condition, as well as a plan for the revegetation of the site following installation of the improvements. 			

WEST OF EL	DORADO COUNTY LIN		
Mitigation Measure	1 Condition / Mitigation Measure	When Required	Responsible Department
61. 4.3-3(a)	Conduct Environmental Awareness Training for Construction Employees		
	Prior to initiation of grading and construction activities, the owner/applicant shall employ a qualified biologist to conduct environmental awareness training for construction employees. The training will describe the importance of on-site biological resources, including special-status wildlife habitats; potential nests of special-status birds; and roosting habitat for special-status bats. The biologist will also explain the importance of other responsibilities related to the protection of wildlife during construction, such as inspecting open trenches and looking under vehicles and machinery prior to moving them to ensure there are no lizards, snakes, small mammals, or other wildlife that could become trapped, injured, or killed in construction areas or under equipment.	Ċ	CD (E)
	The environmental awareness program shall be provided to all construction personnel to brief them on the life history of special-status species in or adjacent to the project area, the need to avoid impacts on sensitive biological resources, any terms and conditions required by state and federal agencies, and the penalties for not complying with biological mitigation requirements. If new construction personnel are added to the project, the contractor's superintendent shall ensure that the personnel receive the mandatory training before starting work. An environmental awareness handout that describes and illustrates sensitive resources to be avoided during project construction and identifies all relevant permit conditions shall be provided to each person.		

		WEDI UF EL DUKADU CUUNTY LINE, EAST OF PLACERVILLE ROAD, AND NORTH OF WHITE ROCK TOAD SMALL-LOT VESTING TENTATIVE SUBDIVISION MAP		CK TOAD
	Mitigation Measure	Condition / Mitigation Measure	When Required	Responsible Department
62.	4.3-4	 Western Spadefoot Toad The owner/applicant shall retain a qualified biologist to conduct a preconstruction survey for Western spadefoot toad within 48 hours of the initiation of construction surveys for Western spadefoot toad within 48 hours of the initiation of construction activities for each phase of development. The preconstruction surveys shall evaluate suitable habitats for this species, as determined by the qualified biologist. If no Western spadefoot toad individuals are found during the preconstruction survey, the biologist shall document the findings in a letter report to California Department of Fish and Wildlife and the City of Folsom, and no further mitigation shall be required. If Western spadefoot toad individuals are found, the qualified biologist shall consult with California Department of Fish and Wildlife to determine appropriate avoidances measures. Mitigation measures may include relocation of aquatic larvae, construction monitoring or preserving and enhancing to the relocation of aquatic larvae, construction 	Ċ,	CD(P)(E) California Department of Fish and Wildlife

	Mitigation Measure	Condition / Mitigation Measure	When Required	Responsible Department	
12	4.3-1	<i>Plant Surveys</i> The owner/applicant shall retain a qualified biologist/botanist to consult with the appropriate regulatory agencies (California Department of Fish and Wildlife and United States Fish and Wildlife Service) to determine if additional plant surveys are required. Written results of the consultation efforts shall be provided to the Folsom Community Development Department. If the regulatory agencies (California Department of Fish and Wildlife and United States Fish and Wildlife Service) determine additional plant surveys are required, the following shall be implemented;			
		 The owner/applicant shall retain a qualified botanist to conduct protocol-level preconstruction special-status plant surveys for all potentially occurring species in all areas that have not previously been surveyed for special-status plants. If special-status plants are not found during focused surveys, the botanist shall document the findings in a letter report to California Department of Fish and Wildlife, United States Fish and Wildlife Service and the City of Folsom, and no further mitigation shall be required. If special-status plant populations are found, the owner/applicant shall consult with California Department of Fish and Wildlife Service, as appropriate, depending on species status. to determine the 	U	CD (E) (P) California Dept. of Fish and Wildlife	
		 appropriate mitigation measures for direct and indirect impacts on any special-status plant population that could occur as a result of project implementation. Mitigation measures may include preserving and enhancing existing populations, creation of off-site populations on project mitigation sites through seed collection or transplantation, and/or restoring or creating suitable habitat in sufficient quantities to achieve no net loss of occupied habitat or individuals. If potential impacts on special-status plant species are likely, a mitigation and monitoring plan shall be developed before the approval of grading plans by the City or any ground-breaking activity within 250 feet of a special-status plant population. The mitigation plan shall be submitted to the City of Folsom for review and approval prior to the issuance of a grading permit. It shall be submitted concurrently to California Department of Fish and Wildlife and 		United States Fish and Wildlife Service	

Measure 63. United Sta 63. United Sta Cont. review and sh and compe and compe neasures i and compe activities fi to keep con include mc protected c 64. 3A 3-2a Swainson' 64. 3A 3-30 davi 0.5-mile of grading and than 30 davi	United States Fish and Wildlife Service, as appropriate, depending on species status, for review and comment. The plan shall require maintaining viable plant populations on-site and shall identify avoidance measures for any existing population(s) to be retained and compensatory measures for any populations directly affected. Possible avoidance measures include fencing populations before construction and exclusion of project activities from the fenced-off areas, and construction monitoring by a qualified botanist to keep construction crews away from the population. The mitigation plan shall also include monitoring and reporting requirements for populations to be preserved on site or	w nen Required G	Colifornia Colifornia
3A 3-2a 4.3-5(a)	tates Fish and Wildlife Service, as appropriate, depending on species status, for nd comment. The plan shall require maintaining viable plant populations on- shall identify avoidance measures for any existing population(s) to be retained pensatory measures for any populations directly affected. Possible avoidance include fencing populations before construction and exclusion of project from the fenced-off areas, and construction monitoring by a qualified botanist construction crews away from the population. The mitigation plan shall also	J	CD (E) (P) California
3A 3-2a 4.3-5(a)	ind comment. The plan shall require maintaining viable plant populations on- shall identify avoidance measures for any existing population(s) to be retained pensatory measures for any populations directly affected. Possible avoidance is include fencing populations before construction and exclusion of project is from the fenced-off areas, and construction monitoring by a qualified botanist construction crews away from the population. The mitigation plan shall also monitoring and reporting requirements for populations to be preserved on site or	Ċ	CD (E) (P)
3A 3-2a 4.3-5(a)	pensatory measures for any populations directly affected. Possible avoidance include fencing populations before construction and exclusion of project from the fenced-off areas, and construction monitoring by a qualified botanist construction crews away from the population. The mitigation plan shall also nonitoring and reporting requirements for populations to be preserved on site or	0	California
3A 3-2a 4.3-5(a)	s include fencing populations before construction and exclusion of project from the fenced-off areas, and construction monitoring by a qualified botamist construction crews away from the population. The mitigation plan shall also monitoring and reporting requirements for populations to be preserved on site or		Calillullia
3A 3-2a 4.3-5(a)	trom the fenced-off areas, and construction monitoring by a qualified botanist construction crews away from the population. The mitigation plan shall also nonitoring and reporting requirements for populations to be preserved on site or		Dept. of Fish
3A 3-2a 4.3-5(a)	nonitoring and reporting requirements for populations to be preserved on site or		and Wildlife
3A 3-2a 4.3-5(a)			United States
3A 3-2a 4.3-5(a)	protected or enhanced off-site.		Fish and
3A 3-2a 4.3-5(a)			Service
	Swainson's Hawk Nesting Habitat A qualified biologist shall be retained by the owner/annlicant to conduct		
0.5-mile of grading an than 30 day	preconstruction surveys and to identify active Swainson's Hawk nests on and within		
than 30 day	0.3-mile of the project area. The surveys shall be conducted before the approval of orading and/or immrovement plans (as anninghed) and no less than 14 days and no more		
-	than 30 days before the beginning of grading and construction. To the extent feasible,		
guidelines	guidelines provided in Recommended Timing and Methodology for Swainson's Hawk		
2000) shall	2000) shall be followed for surveys for Swainson's hawk. If no nests are found, no	IJ	CD(P)(E)
further mit	further mitigation is required.)	California
If active ne	If active nests are found, impacts on nesting Swainson's Hawks shall be avoided by		Department of Fish and
establishin the	establishing appropriate buffers around the nests. No project activity shall commence		Wildlife
a qualified	a qualified biologist has determined in coordination with California Department of Fish		
and Wildli	and Wildlife that reducing the buffer would not result in nest abandonment. California		
Departmen	Department of Fish and Wildlife guidelines recommend implementation of 0.25- or 0.5-		
the City in	the City in consultation with California Danatment of Eich and Withhite diologist and		
that such a	that such an adjustment would not be likely to adversely affect the nest. Monitoring of		
the nest by	the nest by a qualified biologist during and after construction activities will be required		

		TEN NOTAL TAROA TATIVITAL ANTIAL ANTIAL			
	Mitigation Measure	Condition / Mitigation Measure	When Required	Responsible Department	e t
65.	3A 3-2b	Swainson's Hawk Habitat			
	4.3-5 (b)	Wildlife and a qualified biologist.			
		The habitat value or shall be based on Swainson's Hawk nesting distribution and an assessment of habitat quality, availability, and use within the project area. The mitigation ratio shall be consistent with the 1994 DFG Swainson's Hawk Guidelines included in the Staff Report Regarding Mitigation for Impacts to Swainson's Hawks			
		(Buteo swainsoni) in the Central Valley of California. If such mitigation shall be accomplished through purchase of credits at an approved mitigation bank, the transfer of fee title, or perpetual conservation easement, the ratio for habitat value shall be 0.5:1. If non-bank mitigation is proposed, the mitigation land shall be located within the	IJ	CD (P) California Department of Fish and	Jf
		known foraging area and within Sacramento County and the habitat value shall be 1:1. The City, after consultation with California Department of Fish and Wildlife, will determine the appropriateness of the mitigation land.		Wildlife	
		The owner/applicant shall transfer said Swainson's Hawk mitigation land, through either conservation easement or fee title, to a third-party, nonprofit conservation organization (Conservation Operator), with the City and California Department of Fish			
		qualified conservation easement land manager that manages land as its primary function. Additionally, the Conservation Operator shall be a tax-exempt nonprofit conservation prognization that meets the oritorial Code Society 0.5 2(2) and			
		of Fish and Wildlife. After consultation with California Department of Fish and Wildlife and the Conservation Omerator the City shall annove the content and form			

Mitigation	Condition / Mitigation Measure	When	Responsible
Measure		Required	Department
3A 3-2b	of the conservation easement. The City, California Department of Fish and Wildlife, and the Conservation Operator shall each have the power to enforce the terms of the conservation easement. The Conservation Operator shall monitor the easement in perpetuity to assure compliance with the terms of the easement.		
	After consultation with the City, The owner/applicant, California Department of Fish and Wildlife, and the Conservation Operator, shall establish an endowment or some other financial mechanism that is sufficient to fund in perpetuity the operation, maintenance, management, and enforcement of the conservation easement. If an endowment is used, either the endowment funds shall be submitted to the City for impacts on lands within the City's jurisdiction to an appropriate third-party nonprofit conservation agency in exchange for an agreement to manage and maintain the lands in perpetuity. The Conservation Operator shall not sell, lease, or transfer any interest of any conservation easement or mitigation land it acquires without prior written approval of the City and California Department of Fish and Wildlife.	J	CD(P)(E) California Department of Fish and Wildlife
â	If the Conservation Operator ceases to exist, the duty to hold, administer, manage, maintain, and enforce the interest shall be transferred to another entity acceptable to the City and California Department of Fish and Wildlife. The City Planning Department shall ensure that mitigation habitat established for impacts on habitat within the City's planning area is properly established and is functioning as habitat by conducting regular monitoring of the mitigation site(s) for the first ten years after establishment of the easement.		

Required Required			SMALL-LOT VESTING TENTATIVE SUBDIVISION MAP		
3A 3-2aBurrowing Owl3.4.3-6 (a&b)A qualified biologist shall be retained by the owner/applicant to conduct a preconstruction survey to identify active Burrowing Owl burrows within the project area. The surveys shall be conducted no less than 14 days and no more than 30 days before the beginning of grading and construction activities for each phase of development. The preconstruction survey shall follow the protocols outlined in the Staff Report on Burrowing Owl Mitigation (CDFG 2012).If active burrows are found, a mitigation plan shall be submitted to the City for review and approval before any ground-disturbing activities. The City shall consult with California Department of Fish and Wildlife. The mitigation plan may consist of installation of one-way doors on all burrows to allow owls to exit, but not reenter, and construction shall occur within 50 feet of the burrows, these burrows may young, no construction shall occur within 50 feet of the burrows, these burrows may		Mitigation Measure	Condition / Mitigation Measure	When Required	Responsible Department
 4.3-6 (a&b) A qualified biologist shall be retained by the owner/applicant to conduct a preconstruction survey to identify active Burrowing Owl burrows within the project area. The surveys shall be conducted no less than 14 days and no more than 30 days before the beginning of grading and construction activities for each phase of development. The preconstruction survey shall follow the protocols outlined in the Staff Report on Burrowing Owl Mitigation (CDFG 2012). If active burrows are found, a mitigation plan shall be submitted to the City for review and approval before any ground-distrubing activities. The City shall consult with California Department of Fish and Wildlife. The mitigation plan may consist of installation of artificial burrows within the project vicinity, as needed; however, burrowing owl exclusions may only be used if a qualified biologist verifies that the burrow does not contain eggs or dependent young. If active burrows contain eggs and/or young, no construction shall occur within 50 feet of the burrow until young have fledged. Once it is confirmed that there are no owls inside burrows, these burrows may 	66	3A 3-7a	Ruwouina Oul	-	
sview G ; and he sand/or s may		4.3-6 (a&b)	A qualified biologist shall be retained by the owner/applicant to conduct a preconstruction survey to identify active Burrowing Owl burrows within the project area. The surveys shall be conducted no less than 14 days and no more than 30 days before the beginning of grading and construction activities for each phase of development. The preconstruction survey shall follow the protocols outlined in the Staff Report on Burrowing Owl Mitigation (CDFG 2012).		
		:+	If active burrows are found, a mitigation plan shall be submitted to the City for review and approval before any ground-disturbing activities. The City shall consult with California Department of Fish and Wildlife. The mitigation plan may consist of installation of one-way doors on all burrows to allow owls to exit, but not reenter, and construction of artificial burrows within the project vicinity, as needed; however, burrowing owl exclusions may only be used if a qualified biologist verifies that the burrow does not contain eggs or dependent young. If active burrows contain eggs and/or young, no construction shall occur within 50 feet of the burrow until young have fledged. Once it is confirmed that there are no owls inside burrows, these burrows may	J.	CD(P)(E) California Department of Fish and Wildlife

R.

SMALL-LOT VESTING TENTATIVE SUBDIVISION MAP Mitigation Condition / Mitigation Measure When Response	Mitigation	Condition / Mitigation Measure	When	Responsible
	AIRCHAIL		Required	Department
67.	4.3-8(a)	<i>Nesting Raptors</i> To mitigate impacts on nesting raptors, a qualified biologist shall be retained by the owner/applicant to conduct a preconstruction survey to identify active nests on and within 0.5 miles of the project area. The surveys shall be conducted no less than 14 days and no more than 30 days before the beginning of construction activities for each phase of development	8	
		If active nests are found, impacts on nesting raptors shall be avoided by establishing appropriate buffers around the nests. No project activity shall commence within the buffer area until the young have fledged, the nest is no longer active, or until a qualified biologist has determined in coordination with California Department of Fish and Wildlife that reducing the buffer would not result in nest abandonment. The buffer may be adjusted if a qualified biologist and the City, in consultation with California Department of Fish and Wildlife, determine that such an adjustment would not be likely to adversely affect the nest. Monitoring of the nest by a qualified biologist during and after construction activities will be required if the activity has potential to adversely	U	CD(P)(E) California Department of Fish and Wildlife
60	3 4 3 72	attect the nest.		
68.	3A.3-2c 4.3-7	 Avoid and Minimize Impacts to Tricolored Blackbird Nesting Colonies. To avoid and minimize impacts to tricolored blackbird, the owner/applicant of all project phases shall conduct a preconstruction survey for any project activity that would occur during the tricolored blackbird's nesting season (March 1–August 31). The project phases shall conduct a preconstruction survey shall be conducted by a qualified biologist before any activity occurring within 500 feet of suitable nesting habitat, including freshwater marsh and areas of riparian scrub vegetation. The survey shall be conducted within 14 days before project activity begins. If no tricolored blackbird colony is present, no further mitigation is required. If a colony is found, the qualified biologist shall establish a buffer around the nesting colony. No project activity shall commence within the buffer area until a qualified biologist colony is no project activity, the extent of existing disturbance in the area, and other relevant circumstances. 	J	CD(P)(E) California Department of Fish and Wildlife

ŝ

When Required Required G G G C C C C C C C C C C C C C C C C			SMALL-LOT VESTING TENTATIVE SUBDIVISION MAP	WHILE KU	CK LUAD
4.3-8(a&b) Other Nesting Special-Status and Migratory Birds 4.3-8(a&b) The owner/applicant shall retain a qualified biologist to conduct a preconstruction survey for any project activity that would occur in suitable nesting habitat during the avian nesting season (approximately March 1-Augus 13). The preconstruction survey shall be conducted within 14 days before any activity occurring within 100 feet of suitable nesting habitat within 14 days before any activity occurring within 100 feet of suitable nesting habitat victure and the area qualified biologist shall exactly march project activity that multigation is required. If an active nest is found, the qualified biologist shall establish a buffer and intermittent drainage habitat within the project site. G If no active special-status or other migratory bird nests are present, no further mitigation is required. If an active nest is found, the qualified biologist shall establish a buffer shall be determined in consultation with California Department of Fish and Wildlife. Buffer area until to exist and project site. G Attimed Barrier Attimed Barrier and parts the extent of existing disturbance in the area, and other relevant circumstances. G Attimed Barrier To discourage the migration of undesirable small animals (including smakes) into advisory and parts of the project activity the barrier along all areas adjacent to developed properties during the evelopment of the project the consistent with a qualified biologist's recommendations. In general, the barrier may consistent with a qualified biologist's recommendations. In general, the barrier and parts of the broyect developed properties during the evelopment of the project activivy the extent of evelopment bepartment of the project		Mitigation Measure	Condition / Mitigation Measure	When Required	Responsible Department
If no active special-status or other migratory bird nests are present, no further mitigation is required. If an active nest is found, the qualified biologist shall establish a buffer around the nest. No project activity shall commence within the buffer area until a qualified biologist confirms that the nest is no longer active. The size of the buffer shall be determined in consultation with California Department of Fish and Wildlife. Buffer size is anticipated to range from 50 to 100 feet, depending on the nature of the project activity, the extent of existing disturbance in the area, and other relevant circumstances. <i>Animal Barrier</i> To discourage the migration of undesirable small animals (including snakes) into adjacent developed properties during the development of the project, the owner/applicant shall install a barrier along all areas adjacent, the barrier may consistent with a qualified biologist's recommendations. In general, the barrier may consistent with a qualified biologist's recommendations. In general, the barrier may consistent with a qualified biologist's recommendations. In general, the barrier may consistent with a qualified biologist's recommendations. In general, the barrier may consistent with a gualified biologist's recommendations in ground surface), and may be buried into the ground at least 18 inches (above the ground surface), and may be buried into the ground at least twelve inches. The barrier shall be installed by the owner/applicant, as approved by the Community Development Department and a qualified biologist, prior to any construction disturbance on the site including clearing and a qualified biologist, prior to any construction disturbance on the site including the owner/applicant, as	69.	4.3-8(a&b)	<i>Other Nesting Special-Status and Migratory Birds</i> The owner/applicant shall retain a qualified biologist to conduct a preconstruction survey for any project activity that would occur in suitable nesting habitat during the avian nesting season (approximately March 1–August 31). The preconstruction survey shall be conducted within 14 days before any activity occurring within 100 feet of suitable nesting habitat. Suitable habitat includes annual grassland, valley needlegrass grassland, freshwater seep, vernal pool, seasonal wetland, and intermittent drainage habitat within the project site.	U	CD(P)(E) California
Animal Barrier To discourage the migration of undesirable small animals (including snakes) into adjacent developed properties during the development of the project, the owner/applicant shall install a barrier along all areas adjacent to developed residential properties and parks to the satisfaction of the Community Development Department and consistent with a qualified biologist's recommendations. In general, the barrier may consistent with a qualified biologist's recommendations. In general, the barrier may consist of wire-mesh fabric with openings not exceeding ½-inch width. The height of the barrier shall be at least 18 inches (above the ground surface), and may be buried into the ground at least twelve inches. The barrier shall be supported with metal stakes at no more than 10-foot spacing. The barrier shall be installed by the owner/applicant, as approved by the Community Development Department and a qualified biologist, prior to any construction disturbance on the site, including clearing and grading onerations			If no active special-status or other migratory bird nests are present, no further mitigation is required. If an active nest is found, the qualified biologist shall establish a buffer around the nest. No project activity shall commence within the buffer area until a qualified biologist confirms that the nest is no longer active. The size of the buffer shall be determined in consultation with California Department of Fish and Wildlife. Buffer size is anticipated to range from 50 to 100 feet, depending on the nature of the project activity, the extent of existing disturbance in the area, and other relevant circumstances.		Department of Fish and Wildlife
	70.		<i>Animal Barrier</i> To discourage the migration of undesirable small animals (including snakes) into adjacent developed properties during the development of the project, the owner/applicant shall install a barrier along all areas adjacent to developed residential properties and parks to the satisfaction of the Community Development Department and consistent with a qualified biologist's recommendations. In general, the barrier may consist of wire-mesh fabric with openings not exceeding ½-inch width. The height of the barrier shall be at least 18 inches (above the ground surface), and may be buried into the ground at least twelve inches. The barrier shall be supported with metal stakes at no more than 10-foot spacing. The barrier shall be installed by the owner/applicant, as approved by the Community Development Department and a qualified biologist, prior to any construction disturbance on the site, including clearing and orading one-stions	Ċ	CD (E)(P)

		WEST OF EL DORADO COUNTY LINE, EAST OF PLACERVILLE ROAD, AND NORTH OF WHITE ROCK TOAD SMALL-LOT VESTING TENTATIVE SUBDIVISION MAP	F WHITE RO	
	Mitigation Measure	Condition / Mitigation Measure	When Required	Responsible Department
71. 4	4.3-10	American Badger The owner/applicant(s) shall retain a qualified biologist to conduct preconstruction	U	CD (E)(P)
		American badger burrow surveys within 48 hours of the initiation of construction activity. If no American badger burrows are found during the preconstruction survey, the biologist shall document the findings in a letter report to California Department of Fish and Wildlife and the City of Folsom, and no further mitigation shall be required. If potential American badger burrows are found, the qualified biologist shall consult with California Denartment of Fish and Wildlife to Attenning amounting amounted		

	Mitication			
	Measure	Condition / Mittgation Measure	When Required	Responsible Department
72.	3 A 5-1a 3A 5-2 3A 5-3 4.4-2(a)	Conduct Construction Worker Awareness Training, Conduct On-Site Monitoring if Required, Stop Work if Cultural Resources are Discovered, Assess the Significance of the Find, and Perform Treatment or Avoidance as Required. The owner/applicant(s) shall retain a qualified archaeologist to prepare and disseminate a contractor awareness training program for all construction supervisors. Construction supervisors shall inform the workers about the possibility of encountering buried cultural resources and inform the workers of the proper procedures should cultural resources be found. Proof of the contractor awareness training shall be submitted the City's Community Development Department in the form of a copy of training materials and the completed training attendance roster prior to approval of grading and/or	U	CD (E) USACE
		Should any cultural resources, such as structural features, hone or shell, artifacts, or architectural remains be encountered during any construction activities, work shall be suspended within 200 feet of the find and the City of Folsom and US Army Corps of Engineers (USACE) shall be notified immediately. The City shall retain a qualified archaeologist who shall conduct a field investigation of the specific site and shall evaluate the significance of the find by evaluating the resource for eligibility for listing on the California Register of Historic Resources (CRHR) and the National Register of Historic Places (NRHP). If the resource is eligible for listing on the CRHR or NRHP and would be subject to disturbance or destruction, the actions required by the First Armended Programatic Agreement (FAPA) and subsequent documentation shall be implemented. The City of Folsom Community Development Department and USACE shall be responsible for approval of recommended mitigation if it is determined to be feasible in light of the approval on mitigation documentation before resuming construction activities at the archaeological site.		

2 Mere 10				
Mitigation Measure	Condition / Mitigation Measure	When Required	Responsible Department	
4.4-1	<i>Comply with the First Amended Programmatic Agreement and Carry Out Mitigation</i> Proof of compliance with the applicable procedures in the FAPA and implementation of applicable historic property treatment plan (HPTP) (Westwood and Knapp 2013b and 2013c) with regard to mitigation for the Keefe-McDerby Mine Ditch and Brooks Hotel Site shall be provided to the City's Community Development Department prior to authorization of any ground disturbing activities in any given segment of the project area. Proof of compliance is defined as written approval from the USACE of all applicable mitigation documentation generated from implementation of an approved HPTP and includes the following mitigation actions:			
	Historic American Engineering Record Documentation of the Keefe-McDerby Mine Ditch (P-34-1475):	(
	In order to determine the appropriate level of documentation necessary, the USACE shall first consult with the National Park Service (NPS), which administers the Historic American Engineering Record (HAER) program. Consultation with the NPS will be initiated through the submission of the Department of Parks and Recreation (DPR) site record and copies of applicable technical reports with a request for review and issuance of a stipulation letter. Unless an objection to the requirements of the stipulation letter is expressed and resolved through the process outlined in the FAPA, the level of documentation stipulated by the NPS shall be implemented and all documentation will be approved by the USACE and NPS prior to ground-disturbing activities affecting the resource, or as governed by the permit conditions. Focused archival research conducted as part of the HAER documentation shall be incorporated into the revised cultural context statement for the SPA through the Historic Property Management Plan. A non-archival set of the final documentation shall be submitted to the City's Community Development Department.	Ċ	CD (E) USACE	

Measure		Condition / Mitigation Measure	When	Responsible
			no limbour	nepar unent
73.	•	Data Recovery Excavations of the Brooks Hotel Site (P-34-2166):		
Cont.		1. Data recovery shall follow the standards and guidelines in the HPTP and shall include at least four one meter by one meter excavation units		
		The results of the data recovery, including results of excavation.		
		laboratory analysis, artifact analysis, and archival research, shall be		
		documented in a confidential data recovery technical report, which shall be submitted to the City's Community Development Deportment		
		a commence to the out of the community of the property of the commence.	Ū	CD (E)
	•	Geoarchaeological Monitoring:)	USACE
		ii. Due to a potential for deeply buried archaeological resources down to a		
		depth of 1.5 meters (approximately five feet) below soil formations		
		known as the 1-2 terrace, where colluvial deposits grade onto the T-2		
		terrace, and along the distal edge of tributary alluvial fans, all ground		
		uisturbung activity in those areas shall be monitored by a qualified		
		protessional archaeorogist with a specialization in geoarchaeorogy. Once subsurface disturbance extends beyond 1.5 meters helow surface		
		monitoring is no longer needed.		

	Condition / Mitigation Measure	When Required	Responsible Department
oend G	Suspend Ground-Disturbing Activities if Human Remains are Encountered and County with California Haalth and Safety Code Decondrums		
ie event	In the event that human remains are discovered, construction activities within 150 feet		
ne disco nticipat	of the discovery shall be halted or diverted and the requirements for managing unanticipated discoveries in Mitigation Measure 4.4-2(a) shall be immlemented In		
tion, th ion 509	addition, the provisions of Section 7050.5 of the California Health and Safety Code, Section 5097.98 of the California Public Resources Code, and Assembly Bill 2641 shall		
npleme	be implemented. When human remains are discovered, state law requires that the		
e) and t	Code) and that reasonable protection measures be taken during construction to protect		
liscover	the discovery from disturbance (AB 2641).	OG	CD (P)(E) Sacramento
e Coron ve Ame	If the Coroner determines the remains are Native American, the Coroner shall notify the Native American Heritage Commission (NAHC) which then designates a Native		County
srican M	American Most Likely Descendant for the project (Section 5097.98 of the Public		Native
ources C s from t	Kesources Code). The designated Native American Most Likely Descendant then has 48 hours from the time access to the property is granted to make recommendations		American Heritage
cerning tr	concerning treatment of the remains (AB 2641).		Commission
e owner/ t Likelv	If the owner/applicant does not agree with the recommendations of the Native American Most Likely Descendant the NAHC can mediate (Section 5007 04 of the Dublic		
ources C	Resources Code). If no agreement is reached, the owner/applicant shall rebury the remains where they will not be further disturbed (Section 5007 08 of the Dublic		
ources C	Resources Code). This will also include either recording the site with the NAHC or the		
opriate	appropriate Information Center; using an open space or conservation zoning designation		
located (AB 2641)			

Page 60 of 109

CO	VDITIONS OF A WEST OF EL D	CONDITIONS OF APPROVAL FOR THE RUSSELL RANCH LOTS 24 THROUGH 32 SUBDIVISION PROJECT (PN 17-288) WEST OF EL DORADO COUNTY LINE, EAST OF PLACERVILLE ROAD, AND NORTH OF WHITE ROCK TOAD SMALL-LOT VESTING TENTATIVE SUBDIVISION MAP	SION PROJEC F WHITE ROC	T (PN 17-288) CK TOAD
	Mitigation Measure	Condition / Mitigation Measure	When Required	Responsible Department
75.	3A5-2 4.4-3	Conduct Construction Worker Awareness Training, Stop Work if Paleontological Resources are Discovered, Assess the Significance of the Find, and Prepare and Implement a Recovery Plan as Required. Before the start of any earthmoving activities, the owner/applicant shall retain a qualified professional to train all construction personnel involved with earthmoving activities, including the site superintendent, regarding the possibility of encountering fossils, the appearance and types of fossils likely to be seen during construction, and proper notification procedures should fossils be encountered. The training shall be included in the archaeological contractor awareness training program. If paleontological resources are discovered during earthmoving activities, the construction crew shall immediately cease work in the vicinity of the find and notify the City of Folsom's Community Development Department. The owner/applicant shall retain a qualified paleontologist to evaluate the resource and prepare a recovery plan in accordance with Society of Vertebrate Paleontology guidelines (1996). The recovery plan may include, but is not limited to, a field survey, construction monitoring, sampling and data recovery procedures, museum storage coordination for any specimen recovered, and a report of findings. Recommendations in the recovery plan that are determined by the lead agency to be necessary and feasible shall be implemented before construction activities can resume at the site where the paleontological resources were	Ċ	CD (E)(P)
76.	3A 5-1a 4.4-1	discovered. <i>Geoarcheological Monitoring</i> In the event that any grading will occur within areas determined to require geoarcheological monitoring, the owner/applicant shall retain a qualified professional geoarcheologist who has a graduate degree in the specialized discipline, possesses a demonstrated ability to carry research to completion, and has at least 24 months of professional experience and/or specialized training in geoarcheology. The geoarcheologist shall monitor the ground disturbing activities in the affected areas down to 1.5 meters below the surface. The monitoring geoarcheologist shall submit proof of monitoring in the form of daily field monitoring logs to the City and the US Army Corps of Engineers within 48 hours of completion of monitoring activities.	Ċ	CD (E)(P)

Page 61 of 109

Mitication			
Measure	Condition / Mitigation Measure	When Required	Responsible Department
77. 3B.8-1a	Transport, Store, and Handle Construction-Related Hazardous Materials in Compliance with Relevant Regulations and Guidelines. The City shall ensure, through the enforcement of contractual obligations, that all contractors transport, store, and handle construction-related hazardous materials in a manner consistent with relevant regulations and guidelines, including those recommended and enforced by Caltrans, Central Valley RWQCB, local fire departments, and the County environmental health department.		
	Recommendations shall include as appropriate transporting and storing materials in appropriate and approved containers, maintaining required clearances, and handling materials using applicable Federal, state and/or local regulatory agency protocols. In addition, all precautions required by the Central Valley RWQCB-issued NPDES construction activity stormwater permits shall be taken to ensure that no hazardous materials enter any nearby waterways.	J	CD (E)(P)
	In the event of a spill, the City shall ensure, through the enforcement of contractual obligations, that all contractors immediately control the source of any leak and immediately contain any spill utilizing appropriate spill containment and countermeasures. If required by the local fire departments, the local environmental health department, or any other regulatory agency, contaminated media shall be collected and disposed of at an off-site facility approved to accept such media. The storage, handling, and use of the construction-related hazardous materials shall be in accordance with applicable Federal, state, and local laws. Construction-related hazardous materials and hazardous mastes (e.g., fuels and waste oils) shall be stored away from stream channels and steep banks to prevent these materials from entering surface waters in the event of an accidental release. These materials shall be kept at sufficient distance (at least 500 feet) from nearby residences or other sensitive land uses. This includes materials stored dor expected use, materials in equipment and		

		SMALL-LOT VESTING TENTATIVE SUBDIVISION MAP		
	Mitigation Measure	Condition / Mitigation Measure	When Required	Responsible Department
78.		Landslide /Slope Failure The owner/applicant shall retain an appropriately licensed engineer during the grading activities to identify existing landslides and potential slope failure hazards. The said engineer shall be notified a minimum of two days prior to any site clearing or grading to facility the meding with the meding contracted and the contracted states.	U	CD (E) PW
79.	3B.16-3a	Minimize Utility Conflicts by Implementing an Underground Services Alert. Underground utilities and service connections shall be identified prior to commencing any excavation work through the implementation of an Underground Services Alert (USA). The exact utility locations will be determined by hand-excavated test pits dug at locations determined and approved by the construction manager (also referred to as "pot-holing"). Temporary disruption of service may be required to allow for construction. No service on such lines would be disrupted until prior approval is received from the construction manager and the service provider.	U	CD (E) PW
80.	3B.16-3b	Coordinate with Utility Providers and Implement Appropriate Installation Methods to Minimize Potential Utility Service Disruptions. Prior to installation, the City shall consult with SMUD, PG&E, etc., to determine proper installation methods and final design criteria to minimize the potential for disruptions to existing and planned utilities.	IJ	CD (E) PW
		IMPROVEMENT PLAN REQUIREMENTS		
81.		<i>Improvement Plans</i> The improvement plans for the required public and private subdivision improvements necessary to serve any and all phases of development shall be reviewed and approved by the Community Development Department prior to approval of a Final Map.	W	CD (E)
82.		The owner/applicant shall include all record information for rights of entry, easements, temporary and permanent construction easements, slope easements, etc. for all proposed improvements on adjoining properties not owned by the owner/applicant and impacted by the owner/applicants improvements. The record information and the recorded boundaries of all work on adjoining properties shall be included on all grading and/or improvement plans prior to plan approval.	G, I	CD (E)

Page 63 of 109

		WEST OF ELEDURADU CUUNTY LINE, EAST OF FLACEKVILLE KOAD, AND NORTH OF WHITE ROCK TOAD SMALL-LOT VESTING TENTATIVE SUBDIVISION MAP	F WHITE ROC	CK TOAD
	Mitigation Measure	Condition / Mitigation Measure	When Required	Responsible Department
83.		Improvements in the PFFP The owner/applicant shall be subject to all thresholds, timelines and deadlines for the construction and final completion of various improvements for the entire Folsom Plan Area. The various improvements are outlined and detailed in the Folsom Plan Area. The various improvements are outlined and detailed in the Folsom Plan Area. The various improvements are outlined and detailed in the Folsom Plan Area. The various improvements are outlined and detailed in the Folsom Plan Area. The various improvements are outlined and detailed in the Folsom Plan Area. The various improvements are outlined and detailed in the Folsom Plan Area. Specific Plan Public Facilities Financing Plan (PFFP) dated January 28, 2014 and adopted by City of Folsom Resolution No. 9298. These improvements in the PFFP include, but are not limited to, the backbone infrastructure water (water reservoirs, water transmission mains, booster pump stations, pressure reducing valve stations, etc.), sanitary sewer (lift stations and forced mains) systems, recycled water mains and associated infrastructure, roadway and transportation (future interchanges, major arterial roadways, etc.) improvements, aquatic center (community pool), parks, fire stations, municipal services center, community library, etc The thresholds and timelines included in the PFFP require facilities to be constructed and completed based on number of building permits issued and in some cases, number of residential units that are occupied. The owner/applicant shall be required to address these thresholds and timelines as the project moves forward through the various developments stages and shall be subject to the various fair share requirements, subject to the provisions of the PFFP, the ARDA and any amendment thereto.	G, I	CD(E)(P)(B), PW, FD, EWR, PR
84.	3A.9-4:	Inspect and Evaluate Existing Dams Within and Upstream of the Project Site and Make Improvements if Necessary. Prior to submittal to the City of tentative maps or improvement plans the owner/applicants shall conduct studies to determine the extent of inundation in the case of dam failure. If the studies determine potential exposure of people or structures to a significant risk of flooding as a result of the failure of a dam, the owner/applicants shall implement of any feasible recommendations provided in that study, potentially through drainage improvements, subject to the approval of the City.	Ч	CD (P)(E)
85.		<i>Standard Construction Specifications and Details</i> Public and private improvements, including roadways, curbs, gutters, sidewalks, bicycle lanes and trails, streetlights, underground infrastructure and all other improvements shall be provided in accordance with the latest edition of the City of Folsom <u>Standard</u> <u>Construction Specifications and Details</u> and the <u>Design and Procedures Manual and</u> <u>Improvement Standards</u> .	Ц	CD (P)(E)

		SMALL-LOT VESTING TENTATIVE SUBDIVISION MAP		
	Mitigation Measure	Condition / Mitigation Measure	When Required	Responsible Department
86.	Wi AI wa wa suc mu	<i>Water and Sewer Infrastructure</i> All City-owned water and sewer infrastructure shall be placed within the street right of way unless otherwise approved by the City. In the event that a City-maintained public water or sewer main needs to be placed in an area other than the public right of way, such as through an open space corridor, landscaped area, etc., the following criteria must be met;		
		 The owner/applicant shall provide public sewer and water main easements An access road shall be designed and constructed to allow for the operations, maintenance and replacement of the public water or sewer line by the City along the entire water and/or sewer line alignment. In no case shall a City-maintained public water or public sewer line be placed on private residential property. The domestic water and irrigation system owned and maintained by the City shall be separately metered per City of Folsom <u>Standard Construction</u> Specifications and Details. 	ц	CD (E)
	Al op In prc fan	All publicly owned water and sewer lines and services shall be accessible for operations, maintenance, and repair. Non-accessible situations would include placing mains and services behind retaining walls, placing public mains on private property, etc. In no event shall a public water or public sewer line be placed on private residential property. For example, installing a waterline on the property line between two single family homes.		
87.	Wr Th ow fur ser	<i>Water and Sewer in I courts</i> The water services and sewer services in the I-Courts within Village 5 shall be privately owned and maintained by the owner/applicant and the owner-applicant shall create a funding mechanism for repair and maintenance of this section of the water and sewer services to the satisfaction of the Community Development Department.	-	CD (E)

	Mitigation Measure	Condition / Mitigation Measure	When Required	Responsible
			the time have	
88.	3A1-5 4.1-2	<i>Lighting Plan</i> The owner/applicant of all project phases shall submit a lighting plan for the project to the Community Development Department. The lighting plan shall be consistent with the Russell Ranch Design Guidelines:		
		 shield or screen lighting fixtures to direct the light downward and prevent light spill on adjacent properties. 		
		 place and shield or screen flood and area lighting needed for construction activities, nightime sporting activities, and/or security so as not to disturb adjacent residential areas and passing motorists; 	Ι	CD (P)
		• for public lighting in residential neighborhoods, prohibit the use of light fixtures that are of unusually high intensity or that blink or flash;		
		• use appropriate building materials (such as low-glare glass, low-glare building glaze or finish, neutral, earth-toned colored paint and roofing materials), shielded or		
		screened lighting, and appropriate signage in the office/commercial areas to prevent light and glare from adversely affecting motorists on nearby roadways; and		
	8	• design exterior on-site lighting as an integral part of the building and landscaping design in the Specific Plan Area. Lighting fixtures shall be architecturally consistent		
		with the overall site design. Lights used on signage should be directed to light only the sign face with no off site glare.		
89.	3B. 1-2a.	Above Ground Utility Site Design Review Application The owner/amplicant shall submit a Site Desion Review Amplication for all above		
		ground utility installations (water tanks, booster pumps stations, life stations, etc.) to the	G, I	CD (P)(E)
		These above ground utility installations shall be designed to be adequately screened.		EWR
		of walls or fences to the satisfaction of the Community Development Department. In		
		addition, the final design, materials, and colors of any structures, walls, fences, and enclosures shall be consistent with the Folsom Plan Area Public Facilities Design		
		Standards Master Building Materials and Colors List and to the satisfaction of the Community Development Department.		

Page 66 of 109

	Mittigation	Condition / Mitigation Measure	When	Responsible
	Measure		Required	Department
90.		Utility Coordination		
		The owner/applicant shall coordinate the planning, development and completion of this		
		project with the various utility agencies (i.e., SMUD, PG&E, etc.). The owner/applicant	Ι	CD (P)(E)
		shall provide the City with written confirmation of public utility service prior to annroval of all final mans		~
91.		Replacing Hazardous Facilities		
		The owner/applicant shall be responsible for replacing any and all damaged or		
		hazardous public sidewalk, curb and gutter, and/or bicycle trail facilities along the site	I, OG	CD (E)
		frontage and/or boundaries, including pre-existing conditions and construction damage,	,	~
		to the satisfaction of the Community Development Department.		
92.		Vertical Curb		
		All curbs located adjacent to landscaping, whether natural or manicured, and where	I	CD (P)(B)
		parking is allowed shall be vertical.		
93.		Class II Bike Lanes		
		All Class II bike lane legends shall be striped and painted green. No parking shall be	Ι	CD (E)(P)
		permitted within the Class II bike lanes.		

ĸ

	Mitigation Measure	Condition / Mitigation Measure	When Required	Responsible Department
94.	3A.11-4	Noise Barriers		
	3A.11-3	Based on the Environmental Noise Assessment prepared by J.C Brennan & Associates on October 29, 2014 and the supplemental Noise Assessment prepared by J.C. Brennan		
	4.6-3(a)	& Associates on September 29, 2017, the following measures shall be implemented to the satisfaction of the Community Development Department:		
	4.6-3(c)	• To the extent feasible, blasting activities shall not be conducted within 275 feet of existing or future sensitive recentors.		
		• To the extent feasible, buildozing activities shall not be conducted within 50		
		 All blasting shall be performed by a blast contractor and blasting personnel licensed to operate in the State of California. 	щ	CD (E)(P)
		• A blasting plan, including estimates of vibration levels at the residence closest to the blast. shall be submitted to the enforcement agency for review and		
		approval prior to the commencement of the first blast.		
		 Each blast shall be monitored and documented for groundbourne noise and vibration levels at the nearest sensitive land use and associated recorded 		
		submitted to the enforcement agency.		
		• To reduce the potential for annoyance because of blasting and blast-induced air overpressures, the peak value overpressures should not exceed 0.01 net		
		(equivalent to 110 dB Linear) at the nearest property line, which prevents		
		damage or undue annoyance at neighboring properties. To the extent possible, blasting contractors will design blasts so that a most age blast would age		
		exceed 0.01 psi. This generally is done through blast charge and interval delays.		
		• Construct noise barriers along U.S. 50, White Rock Road, and Empire Ranch		
		to add, and conduct site-specific acoustical analysis to confirm that the development would meet the adopted City noise standard (Fxhibit 4.12-1)		
		Implement mechanical ventilation in all residential land uses to promote		
		acoustical isolation.		

Page 68 of 109

	Mitigation Measure	Condition / Mitigation Measure	When Required	Responsible Department
95.		<i>Master Plan Updates</i> The City has approved the Folsom Plan Area Storm Drainage Master Plan, Wastewater Master Plan, and Sewer Master Plan. The owner/applicant shall submit complete updates to the approved master plans, if applicable, for the proposed changes to the master plans as a result of the proposed project. The updates to the master plans for the proposed project shall be reviewed and approved by the City prior to approval of grading and/or improvement plans.		
		The plans shall be accompanied by engineering studies supporting the sizing, location, and timing of the proposed facilities. Improvements shall be constructed in phases as the project develops in accordance with the approved master plans, including any necessary off-site improvements to support development of a particular phase or phases, subject to prior approval by the City. Off-site improvements may include roadways to provide secondary access, water transmission lines or distribution facilities to provide a looped water system, sewer trunk mains and lift stations, water quality facilities, non- potable water pipelines and infrastructure, and drainage facilities including on or off-site detention. No changes in infrastructure from that shown on the approved master plan shall be permitted unless and until the applicable master plan has been revised and approved by the City. Final lot configurations may need to be modified to accommodate the improvements identified in these studies to the satisfaction of the City.	G, I	CD(E), EWR, PW
		The owner/applicant shall provide sanitary sewer, water and storm drainage improvements with corresponding easements, as necessary, in accordance with these studies and the latest edition of the City of Folsom <u>Standard Construction Specifications</u> and Details, and the Design and Procedures Manual and Improvement Standards.		
		The storm drainage design shall provide for no net increase in run-off under post- development conditions.		

Design Stormwater Drainage Plans and Erosion and Sediment Control Plans to Avoid and Minimize Erosion and Runoff to All Verlands and Oher Waters That Are to Remain on the SPA and Use Low Import Development Features. To minimize indirect effects on water quality and welland hydrology, the owner?applicant shall include stormwater quality and verlands and erosion and sediment control plans in their grading and/or improvement plans and erosion and sediment ontrol plans in their grading and/or improvement plans, the owner?applicant for review and approval. Prior to approval of grading and/or improvement plans, the owner?applicant for any particular discretionary development application shall obtain a NPDES Construction General Permit and Grading Permit, comply with the City's Grading Ordinance and City drainage plans and erosion and sediment ontrol plans to avoid and minimize erosion and runoff into Alder Creek and all wetlands and other waters that would remain on-site. The owner?applicant shall implement stormwater quality treatment controls consistent with the Stormwater Quality Design Manual for Sacramento and South Placer Regions in effect at the time the applicant is submitted. Appropriate runoff controls such as berns, and sediment traps shall be implemented to control sturing and the potential discharge of pollutants. Development plans shall incorporate Low Impact Development (LD) features, such as pervious strips, permeable pavements, bioretention ponds, vegrated swales, disconnected the implemented to control starting and the potential discharge of pollutants. Development plans shall incorporate Low Impact Development (LD) features, such as pervious strips, permeable pavements, bioretention ponds, vegrated swales, disconnected the implemented to control starting prior systems, and sediment traps shall be implemented to control starting prior systems and stripting the associated where approvante to an water quality, hydrology and is specified as a method for water quality, hydrology and is appecifi		Mitigation Measure	Condition / Mitigation Measure	When Required	Responsible
Avoid and Minimize Erosision and Runoff to All Wedands and Other Waters That Are to Remain on the SPA and Use Low Impact Development Features. To minimize indirect effects on water quality and wetlands hydrology, the owner/applicant shall include stomwater drainage plans and erosion and sediment control plans in their grading and/or improvement plans, the owner/applicant for any particular discretionary development application shall obtain a NPDES Construction General Permit and Grading Permit, comply with the City's Grading Ordinance and City drainage and stomwater quality standards, and commit to implementing all measures in their drainage plans and erosion and sediment control plans to avoid and minimize erosion and non-complexition and solution large and stomwater quality standards, and commit to implementing all measures in their drainage plans and erosion and sediment control plans to avoid and minimize erosion and their drainage plans and erosion and sediment wetlands and other waters that would remain on-site. The owner/applicant shall implement stormwater quality treatment controls such as been as berns, storm gates, off-stream detention basins, overflow collection naces, filtration systems, and commit with the Sorting and other waters that would remain on-site. G, I The owner/applicant shall implement stormwater quality treatment controls such as berns, storm gates, off-stream detention basins, overflow collection areas, filtration systems, and extensity biotecting water quality basing systems and bioter waters are applicanted waters. These bridges plans and the most and the propriate Low Impact Development discharge of pollutants. Development plans, where appropriate Low of pollos water quality in the proposed specific plan. In addition, free spanning bridge systems while be used for II roadway consisting or wuterlands and other waters in recommended by the EPA to minimize impact on water quality, hydrology, and stream genorphology and stream genorphology and stream gen	96.	3A 3-1a	Design Stormwater Drainage Plans and Frosion and Sodiment Control Dlans to	natinhavi	nchar mich
		5 4 4	Avoid and Minimize Erosion and Runoff to All Wetlands and Other Waters That Are to Remain on the SPA and Use Low Impact Development Features.		
G d d d d d d d d d d d d d d d d d d d			To minimize indirect effects on water quality and wetland hydrology, the owner/applicant shall include stormwater drainage plans and erosion and sediment control plans in their grading and/or improvement plans and shall submit these plans to		
ů g			the City for review and approval. Prior to approval of grading and/or improvement plans, the owner/applicant for any particular discretionary development application shall obtain a NPDES Construction General Permit and Grading Permit, comply with the		
			City's Grading Ordinance and City drainage and stormwater quality standards, and commit to implementing all measures in their drainage plans and erosion and sediment control plans to avoid and minimize erosion and runoff into Alder Creek and all	G, I	CD (E), PW
			wetlands and other waters that would remain on-site.		or El Dorado Co.)
E e e e			The owner/applicant shall implement stormwater quality treatment controls consistent with the Stormwater Quality Design Manual for Sacramento and South Placer Regions		CALTRANS USACE
systems, and sediment traps shall be implemented to control siltation and the potential discharge of pollutants. Development plans shall incorporate Low Impact Development (LID) features, such as pervious strips, permeable pavements, bioretention ponds, vegetated swales, disconnected rain gutter downspouts, and rain gardens, where appropriate. Use of LID features is recommended by the EPA to minimize impacts on water quality, hydrology, and stream geomorphology and is specified as a method for protecting water quality in the proposed specific plan. In addition, free spanning bridge systems shall be used for all roadway crossings over wetlands and other waters that are retained in the on-site open space. These bridge systems would maintain the natural and restored channels of creeks, including the associated wetlands, and would be designed with sufficient span width and depth to provide for wildlife movement along the creek corridors even during high-flow or flood events, as specified in the 404 permit. The owner/applicant shall be responsible for all necessary off-site improvements needed to			in effect at the time the application is submitted. Appropriate runoff controls such as berms, storm gates, off-stream detention basins, overflow collection areas, filtration		CVRWQCB
(LLD) features, such as pervious strips, permeable pavements, bioretention ponds, vegetated swales, disconnected rain gutter downspouts, and rain gardens, where appropriate. Use of LLD features is recommended by the EPA to minimize impacts on water quality, hydrology, and stream geomorphology and is specified as a method for protecting water quality in the proposed specific plan. In addition, free spanning bridge systems shall be used for all roadway crossings over wetlands and other waters that are retained in the on-site open space. These bridge systems would maintain the natural and restored channels of creeks, including the associated wetlands, and would be designed with sufficient span width and depth to provide for wildlife movement along the creek corridors even during high-flow or flood events, as specified in the 404 permit. The owner/applicant shall be responsible for all necessary off-site improvements needed to			systems, and sediment traps shall be implemented to control siltation and the potential discharge of pollutants. Development plans shall incorporate Low Impact Development		
appropriate. Use of LJD features is recommended by the EPA to minimize impacts on water quality, hydrology, and stream geomorphology and is specified as a method for protecting water quality in the proposed specific plan. In addition, free spanning bridge systems shall be used for all roadway crossings over wetlands and other waters that are retained in the on-site open space. These bridge systems would maintain the natural and restored channels of creeks, including the associated wetlands, and would be designed with sufficient span width and depth to provide for wildlife movement along the creek corridors even during high-flow or flood events, as specified in the 404 permit. The owner/applicant shall be responsible for all necessary off-site improvements needed to			(LID) teatures, such as pervious strips, permeable pavements, bioretention ponds, vegetated swales, disconnected rain gutter downspouts, and rain gardens, where		
protecting water quality in the proposed specific plan. In addition, free spanning bridge systems shall be used for all roadway crossings over wetlands and other waters that are retained in the on-site open space. These bridge systems would maintain the natural and restored channels of creeks, including the associated wetlands, and would be designed with sufficient span width and depth to provide for wildlife movement along the creek corridors even during high-flow or flood events, as specified in the 404 permit. The owner/applicant shall be responsible for all necessary off-site improvements needed to			appropriate. Use of LJD teatures is recommended by the EPA to minimize impacts on water quality, hydrology, and stream geomorphology and is specified as a method for		
retained in the on-site open space. These bridge systems would maintain the natural and restored channels of creeks, including the associated wetlands, and would be designed with sufficient span width and depth to provide for wildlife movement along the creek corridors even during high-flow or flood events, as specified in the 404 permit. The owner/applicant shall be responsible for all necessary off-site improvements needed to			protecting water quality in the proposed specific plan. In addition, free spanning bridge systems shall be used for all roadway crossings over wetlands and other waters that are		
with sufficient span width and depth to provide for wildlife movement along the creek corridors even during high-flow or flood events, as specified in the 404 permit. The owner/applicant shall be responsible for all necessary off-site improvements needed to			retained in the on-site open space. These bridge systems would maintain the natural and		
corridors even during high-flow or flood events, as specified in the 404 permit. The owner/applicant shall be responsible for all necessary off-site improvements needed to			with sufficient span width and depth to provide for wildlife movement along the creek		
			corridors even during high-flow or flood events, as specified in the 404 permit. The owner/applicant shall be responsible for all necessary off-site improvements needed to		

			and the second second second	
	Mitigation Measure	Condition / Mitigation Measure	When Required	Responsible Department
97.	3A 9-1 3A 9-2	Best Management Practices for NPDES The storm drain improvement plans shall provide for "Best Management Practices" that meet the requirements of the water quality standards of the City's National Pollutant Discharge Elimination System Permit issued by the State Regional Water Quality Control Board.		
		In addition to compliance with City ordinances, the owner/applicant shall prepare a Stormwater Pollution Prevention Plan (SWPPP), and implement Best Management Practices (BMPs) that comply with the General Construction Stormwater Permit from the Central Valley RWQCB, to reduce water quality effects during construction. Detailed information about the SWPPP and BMPs are provided in Chapter 3A.9, "Hydrology and Water Quality."		
		Each proposed project development shall result in no net change to peak flows into Alder Creek and associated tributaries, or to Buffalo Creek, Carson Creek, and Coyote Creek. The owner/applicant shall establish a baseline of conditions for drainage on-site. The baseline-flow conditions shall be established for 2-, 5-, and 100-year storm events. These baseline conditions shall be used to develop monitoring standards for the stormwater system on the Specific Plan Area. The baseline conditions, monitoring standards, and a monitoring program shall be submitted to USACE and the City for their approval. Water quality and detention basins shall be designed and constructed to ensure that the performance standards, which are described in Chapter 3A.9, "Hydrology and Water Quality," are met and shall be designed as off-stream detention basins.	G, I	CD (E)
		Discharge sites into Alder Creek and associated tributaries, as well as tributaries to Carson Creek, Coyote Creek, and Buffalo Creek, shall be monitored to ensure that pre-project conditions are being met. Corrective measures shall be implemented as necessary. The mitigation measures will be satisfied when the monitoring standards are met for 5 consecutive years without undertaking corrective measures to meet the performance standard		

Page 71 of 109

		SMALL-LOT VESTING TENTATIVE SUBDIVISION MAP		
	Mitigation Measure	Condition / Mitigation Measure	When Required	Responsible Department
98.		<i>Litter Control</i> During Construction, the owner/applicant shall be responsible for litter control and sweeping of all paved surfaces in accordance with City standards. All on-site storm drains shall be cleaned immediately before the commencement of the rainy season (October 15).	OG	CD (E)
		ENVIRONMENTAL AND WATER RESOURCES REQUIREMENTS		
.66		<i>Water Infrastructure Design</i> The owner/applicant shall design all water reservoirs, water booster pump stations, pressure reducing valve stations, and sewer lift stations, and shall coordinate the design with the Community Development Department and the Environmental and Water Resources Department.	,	CD (E), EWR
		I ne owner owner/applicant shall pay for, furnish and install all infrastructure associated with the water meter fixed network system.		
100.	3B.7-4	<i>Implement Corrosion Protection Measures.</i> The owner/applicant shall be required to provide that all underground metallic fittings, appurtenances and piping in the City's water systems include a cathodic protection system to protect these facilities from corrosion. The cathodic protection system shall be prepared by a licensed geotechnical or civil engineer and the system shall be reviewed and approved by the City prior to approval of improvement plans.		CD(E), EWR
101.	3B.7-1b	<i>Incorporate Pipeline Failure Contingency Measures Into Final Pipeline Design.</i> The owner/applicant shall be required to provide isolation valves or similar devices to be incorporated into all pipeline facilities to prevent substantial losses of surface water in the event of a pipeline failure. The pipeline failure contingency measures shall be incorporated into the final pipeline design and this design shall be prepared by a licensed geotechnical or civil engineer. The specifications for the isolation valves shall conform to the California Building Code (CBC) and American Water Works Association Standards. The final pipeline design shall be reviewed and approved by the City prior to approval of improvement plans.	ц	CD (E), EWR
102.		<i>Water Meter Fixed Network System</i> The owner owner/applicant shall pay for, furnish and install all infrastructure associated with the water meter fixed network system for any City-owned and maintained water meter within the project.	П	CD (E), EWR

	WEST OF EL D	WEST OF EL DORADO COUNTY LINE, EAST OF PLACERVILLE ROAD, AND NORTH OF WHITE ROCK TOAD SMALL-LOT VESTING TENTATIVE SUBDIVISION MAP	F WHITE ROC	K TOAD	
	Mitigation	Condition / Mitigation Measure	When	Responsible	
	Measure		Required	Department	
		FIRE DEPT REQUIREMENTS			
103.	3A 14-3	Incorporate Fire Flow Requirements into Project Designs.			
		The owner/applicant shall incorporate into their project designs fire flow requirements	(
		Folsom Fire Department and El Dorado Hills Fire Department that adequate water flow	I, B	CD(E), FD	
		is available, prior to approval of improvement plans and issuance of occupancy permits			
		or final inspections for all project phases.			
104		Prepare fuel modification plan (FMP).			
		If applicable, the owner/applicant shall submit a Fuel Modification Plan to the City for			
		review and preliminary approval from the Fire Code Official prior to any Final and/or			
		Parcel Map. Final approval of the plan by the Fire Code Official shall occur prior to the			
		issuance of a permit for any new construction. A Fuel Modification Plan shall consist of			
		a set of scaled plans showing fuel modification zones indicated with applicable			
		assessment notes, a detailed landscape plan and an irrigation plan. A fuel modification	G, I, M, B	CD (P), FD	
		plan submitted for approval shall be prepared by one of the following: a California state		~	
		licensed landscape architect, or state licensed landscape contractor, or a landscape			
		designed, or an individual with expertise acceptable to the Fire Code Official. The			
		owner/applicant shall obtain off-site easements for the required for the fuel modification			
		Tating			
		The owner/applicant agree to be responsible for the long-term maintenance of the Fuel			
		Modification Plan. Notification of fuel modification requirements are to be made upon			
		sate to new property owners. Froposed changes to the approved Fuel Modification Plan shall be submitted to the Fire Code Official for approval prior to implementation			
		£			

CONDITIONS OF APPROVAL FOR THE RUSSELL RANCH LOTS 24 THROUGH 32 SUBDIVISION PROJECT (PN 17-288)

Page 73 of 109

	Mitioation	Condition / Mittigation Manage	13.1	
	Measure		w nen Required	Responsible Department
105.		All-Weather Access and Fire Hydrants		
		The owner/applicant shall provide all-weather access and fire hydrants before		
		combustible materials are allowed on any project site or other approved alternative		
		incurou as approved by the Fife Code Ufficial/Fife Chief. All-weather emergency access roads and fire hydrants (rested and flushed) shall be movided before combustials		
		material or vertical construction is allowed on any project site or other approved		
	<i>с</i> 0	alternative method as approved by the Fire Code Official/Fire Chief. (All-weather		
	<i>'</i> 0 C	access is defined as six inches of compacted aggregate base from May 1 to September		
		30) The huilding shall have illuminated addresses visible from the strot of during		
	, +1	fronting the property. Size and location of address identification shall be reviewed and		
	.0	approved by the Fire Marshal.		
	•	• Residential Fire-Flow with Automatic Fire Sprinkler System: The required fire-flow for the residential portion of the project is determined to be 875 GPM for one bour	G, I, M, B	CD (P), FD
	•			
		specifically included within this approval.		
		1.1.1.1.1.1.1.1.1.1.1.1.1.1.1.1.1.1.1.		
		with the Poisour Fire Code (unless approved by the Fire Department). Several streets indicated on the plans are dead ends greater than 500 feet. In such cases a second		
		emergency access will be required.		
	•			
		provided before combustible material storage or vertical construction is allowed. All-		
		Weather access is defined as 0° of compacted AB from May 1 to September 30 and 2° AC over 6° AB from Ortohar 1 to Amil 20		
		The HOA shall be required and have the ability to tow away vehicles narked within		
		fire access lanes. These provisions shall be recorded within the CCR's for the		
		subdivision, and the City shall review the conditions of the CCR's to ensure that the		
		intent is met.		
	9			
		noncombustible materials.		
	•	The first Fire Station planned for the Folsom Plan Area shall be completed and operational at the time that the threshold of 1.500 occurred homes within the		
		Follow Plan Area is mat		

Mitigation	Condition / Mitigation Measure	When	Responsible
		nedurren	Department
106. 3A 14-2	Incorporate California Fire Code; City of Folsom Fire Code Requirements; and EDHFD Requirements, if Necessary, into Project Design and Submit Project Design to the City of Folsom Fire Department for Review and Approval.		
	To reduce impacts related to the provision of new fire services, the owner/applicant shall do the following, as described below:		
	Incorporate into project designs fire flow requirements based on the California Fire Code, Folsom Fire Code (City of Folsom Municipal Code Title 8, Chapter 8.36), and other applicable requirements based on the City of Folsom Fire Department fire prevention standards. Improvement plans showing the incorporation of automatic sprinkler systems, the availability of adequate fire flow, and the locations of hydrants shall be submitted to the City of Folsom Fire Department for review and approval. In addition, approved plans showing access design shall be provided to the City of Folsom Fire Department as described by Zoning Code Section 17.57.080 ("Vehicular Access Remistered approved plane should door be added access and approved be additioned approved by Zoning Code Section 17.57.080 ("Vehicular Access Remistered").	I, B, O	CD (E), FD, PW
	finished surfaces for firefighting equipment. The installation of security gates across a finished surfaces for firefighting equipment. The installation of security gates across a fire apparatus access road shall be approved by the City of Folsom Fire Department. The design and operation of gates and barricades shall be in accordance with the Sacramento County Emergency Access Gates and Barriers Standard, as required by the City of Folsom Fire Code.		

		SWALL-DOT VESTING LENTATIVE SUBDIVISION MAY		
	Mitigation Measure	Condition / Mitigation Measure	When	Responsible
1			natinhavi	Department
107.		<i>Private Gated Entries</i> Prior to approval of improvement plans, all private gated entry designs shall be reviewed and approved by the Community Development Department and the Fire Department. Pedestrian gates, which are to remain unlocked, shall be provided on each side of any gated entries where a sidewalk occurs, to facilitate improved pedestrian circulation and to eliminate the requirement for pedestrians to cross the street in order to enter or exit any proposed subdivision. The gates shall be equipped with the "Click to Enter" gate opening system (or some other product) to allow emergency vehicle access by 2-way radio frequency to open the gates. Should vehicle stacking not be sufficient, the Community Development Department may require the gates to remain open during peak hours. The homeowners association whose boundary covers the private gate shall comply with this requirement, and the owner/applicant shall ensure this requirement is in the HOA CC&Rs.	I, OG	CD (E) FD
108.		Utility Lines All future utility lines lower than 69 kv shall be placed underground within and along the perimeter of the project at the developer's cost. The owner/applicant shall dedicate to SMUD all necessary underground easements for the electrical facilities that will be necessary to service development of the project	н	CD (E) FD

Page 76 of 109

	Mitigation	Condition / Mitigation Measure	When	Doenoneihlo
	Measure		Required	Department
109.		<i>Landscaping Plans</i> Final landscape plans and specifications shall be prepared by a registered landscape architect and approved by the City Arborist and City staff prior to the approval of improvement plans. Said plans shall include all on-site landscape specifications and details, and shall comply with all State and local rules, regulations, Governor's declarations and restrictions pertaining to water conservation and outdoor landscaping.		
		Landscaping shall meet shade requirements as outlined in the Folsom Plan Area Specific Plan where applicable. The landscape plans shall comply and implement water efficient requirements as adopted by the State of California (Assembly Bill 1881) (State Model Water Efficient Landscape Ordinance) until such time the Owner/applicant shall comply with any new ordinance. Shade and ornamental trees shall be maintained according to the most current American National Standards for Tree Care Operations (ANSI A-300) by qualified tree care professionals. Tree topping for height reduction, view protection, light clearance or any other purpose shall not be allowed. Specialty- style pruning, such as pollarding, shall be specified within the approved landscape plans and shall be implemented during a 5-year establishment and training period. Landscaping installed in open spaces located between tiers of lots shall be chosen for resistance to fire and limited fuel production. Furthermore, the owner/applicant shall comply with city-wide landscape rules or regulations on water usage. Owner/applicant shall comply with any state or local rules and regulations on water usage. Owner/applicant usage and landscaping requirements necessitated to mitigate for drought conditions on all landscaping in the Russell Ranch Subdivision project.	I, 0G	CD(P), PW
110.		Right of Way Landscaping Landscaping along all road rights of way and in public open space lots shall be installed when the adjoining road or lots are constructed	I, 0G	CD (P), PW

	TA			
	Mitigation Measure	Condition / Mitigation Measure	When Required	Responsible Department
		MAP REQUIREMENTS		
111,	D S D D O	<i>Subdivision Improvement Agreement</i> Prior to the approval of any Final Map, the owner/applicant shall enter into a subdivision improvement agreement with the City, identifying all required improvements, if any, to be constructed with each proposed phase of development. The owner/applicant shall provide security acceptable to the City, guaranteeing construction of the improvements.	M	CD (E)
112.		<i>Homeowners Association</i> The owner/applicant shall form one or more Homeowners Associations for the ownership and maintenance of all private streets including the private street storm drainage systems, sewer and water lines within the I Courts in Village 5, and landscaped open spaces and common areas on hillsides, etc. (Lots 1A, 1B, 2A, 2B, 3A, 3B, 4A, 4B, 5A, 5B). The Homeowners Association shall also be responsible for monitoring and ensuring maintenance of the landscaping within the open.		
	сч терки	The property owners of all created lots within Phases 1, 2 and 4 shall be age restricted communities limited to buyers who are 55 years of age or older as is permitted by law. In addition, CC&R's shall be prepared by the owner/applicant and shall be subject to review and approval by the Community Development Department for compliance with this approval and with the Folsom Municipal Code and adopted policies, prior to the recordation of the Final Map.	W	CD (P), PW
	T H Su W	The owner/applicant shall propose a funding mechanism (including but not limited to Homeowner's Association or a Project Maintenance Community Facilities District) subject to the approval of the Community Development Department of the non-Measure W landscaped open spaces.		
113.	P. P.	<i>Large Lot Final Map</i> Prior to the recording of any phase of the Vesting Small Lot Tentative Subdivision Map, the Russell Ranch Lots 24 through 32 Vesting Large Lot Tentative Subdivision Map shall be recorded.	M	CD (P), PW

Mitigation Measure	Condition / Mitigation Measure	When Required	Responsible Department
3A 2-6	<i>Conditions, Covenants, and Restrictions (CC&Rs)</i> The owner/applicant shall disclose to the homebuyers in the Covenants, Conditions, and Restrictions (CC&Rs) and in the Department of Real Estate Public Report		
	 Future public parks and public schools are located in relatively close proximity to the proposed subdivision, and that the public parks may include facilities (basketball courts, a baseball field, softball fields, soccer fields, and playground equipment) that may generate noise impacts during various times, including but not limited to evening and nighttime hours. The owner/applicant shall also disclose that the existing public parks include nighttime sports lighting that may generate lighting impacts during and nighttime hours. 		
	2) The soil in the subdivision may contain naturally occurring asbestos.		
	3) The collecting, digging, or removal of any stone, artifact, or other prehistoric or historic object located in public or open space areas, and the disturbance of any archaeological site or historic property, is prohibited.	W	CD (P) PK
	4) The project site is located within close proximity to the Mather Airport flight path and that overflight noise may be present at various times.		5
	5) That all properties located within one mile of an on- or off-site area zoned or used for agricultural use (including livestock grazing) shall be accompanied by written disclosure from the transferor, in a form approved by the City of Folsom, advising any transferee of the potential adverse odor impacts from surrounding agricultural operations which disclosure shall direct the transferee to contact the County of Sacramento concerning any such property within the County zoned for agricultural uses within one mile of the subject property being transferred.		

		SMALL-LOT VESTING TENTATIVE SUBDIVISION MAP		
	Mitigation Measure	Condition / Mitigation Measure	When Required	Responsible Department
115.		<i>Centralized Mail Delivery Units</i> All Final Maps shall show easements or other mapped provisions for the placement of centralized mail delivery units. The owner/applicant shall provide a concrete base for the placement of any centralized mail delivery unit. Specifications and location of such base shall be determined pursuant to the applicable requirements of the U. S. Postal Service and the City of Folsom Community Development Department. with due	M	CD (E)
		consideration for street light location, traffic safety, security, and consumer convenience.		
116.		<i>Financing Districts</i> The owner/applicant shall form a Landscape and Lighting Assessment District, a Community Services District, and/ or a Home Owners Association, which shall be responsible for maintenance of all common areas, maintenance of all on-site landscaping, maintenance of storm drainage facilities, maintenance of storm water detention/detention basins and associated channels, maintenance of water quality ponds, and maintenance of any other site facilities in the subdivision (Lots A, B, C, D, E, F and G) throughout the life of the project to the satisfaction of the Community Development Department.	М	CD (P)(E)
117.		Public Utility Easements The owner/applicant shall dedicate public casements for water, sewer, and sidewalks within the private streets, as well as public utility easements for underground public facilities on properties adjacent to the streets. Twelve and one-half-foot (12.5') wide Public Utility Easements for underground public facilities shall be dedicated adjacent to all private and public streets for other public utilities (i.e., SMUD), Pacific Gas and Electric, cable television, telephone). The width of the public utility easements adjacent to public and private streets may be reduced with prior approval from public utility companies. The owner/applicant shall dedicate additional width to accommodate extraordinary facilities as determined by the City. The width of the public utility easements approval from public utility companies.	Μ	CD (E)
118.		<i>Final Map Phasing</i> Should multiple Final Maps be filed by the owner/applicant, the phasing of maps shall be to the satisfaction of the Community Development Department.	Μ	CD (E)

		SMALL-LOT VESTING TENTATIVE SUBDIVISION MAP		
	Mitigation Measure	Condition / Mitigation Measure	When Required	Responsible Department
119.		Backbone Infrastructure As provided for in the ARDA and the Amendment No. 1 thereto, the owner/applicant shall provide fully executed grant deeds, legal descriptions, and plats for all necessary Backbone Infrastructure to serve the project, including but not limited to lands, public rights of way, public utility easements, public water main easements, public sewer easements, irrevocable offers of dedication and temporary construction easements. All required easements as listed necessary for the Backbone Infrastructure shall be reviewed and approved by the City and recorded with the Sacramento County Recorder pursuant to the timing requirements set forth in Section 3.8 of the ARDA, and any amendments thereto.	, W	CD (E)
120.	a 10 12	<i>New Permanent Benchmarks</i> The owner/applicant shall provide and establish new permanent benchmarks on the (NAVD 88) datum in various locations within the subdivision or at any other locations as directed by the City Engineer. The type and specifications for the permanent benchmarks shall be provided by the City. The new benchmarks shall be placed by the owner/applicant within 6 months from the date of approval of the vesting tentative subdivision map.	W	CD (E)

	Mitigation	Condition / Mitigation Measure	When	Responsible
	TATCASULE		Required	Department
121.		Community Facilities Districts and Financing Plans		
		Prior to approval of the first small lot final map and in accordance with Amendment No.		
		1 of the ARDA and any further amendments thereto, the owner/applicant is required to		
		complete the following where applicable:		
		• Formation and approval by the City Council of the Aquatic Center CFD,		
		• Formation and approval by the City Council of the Parks, Trails, Landscape		
		Corridors, Medians and Open Space Maintenance CFD,		
		Formation and approval by the City Council of the Storm Drainage	Μ	CD (E)
		Maintenance CFD (unless such drainage maintenance is included in the		
		Services CFD),		c
		• Formation and approval by the City Council of the Street Maintenance		
		included in the Services CFD)		
		Formation and approval by the City Council of the Open Space Management		
		and Financing Plan.		
		Formation and approval by the City Council of the Drainage Facilities		
		Maintenance and Financing Plan		
122.	4.7-1	Water Supply Availability		
	3A 18-1	The owner/applicant shall submit proof of compliance with Government Code Section		
		66473.7 (SB 221) by demonstrating the availability of a reliable and sufficient water		
		supply from the City of Folsom if applicable for the amount of development that would	Μ	CD (E). EWR
		be authorized by the final subdivision map. Such a demonstration shall consist of		
		information showing that both existing sources are available or needed supplies and		
		improvements will be in place prior to occupancy. The written proof of compliance		
		shall be provided to the City prior to approval of any final map.		

CONDITIONS OF APPROVAL FOR THE RUSSELL RANCH LOTS 24 THROUGH 32 SUBDIVISION PROJECT (PN 17-288)

MitigationCondition / Mitigation MeasureWhenResponsibleMeasureMeasureWhenResponsibleMeasureMeasureMeasureMean123.3A 18-2aSubmit Proof of Adequate Off-Site Water Conveyance Facilities and Implement Off- Site Infrastructure Service System or Ensure That Adequate Financing Is Secured.Responsible123.3A 18-2aSubmit Proof of Adequate Off-Site Water Conveyance Facilities and Implement Off- Site Infrastructure Service System or Ensure That Adequate Financing Is Secured.RequiredThe owner/applicant shall submit proof to the City of Folsom that an adequate off-site water conveyance system either has been constructed or is ensured to the City's satisfaction. The off-site water conveyance infrastructure sufficient to provide adequate satisfaction. The off-site water conveyance infrastructure sufficient to provide adequate satisfaction of the City. A building permit shall not be issued for any building within the project until the water conveyance infrastructure sufficient to serve such building within the project until the water conveyance infrastructure sufficient to serve such building within the project until the water conveyance infrastructure sufficient to serve such building within the project until the water conveyance infrastructure sufficient to serve such building within the project until the water conveyance infrastructure sufficient to serve such building within the project until the water conveyance infrastructure sufficient to serve such building within the project until the water conveyance infrastructure sufficient to serve such building within the project until the water conveyance infrastructure sufficient to serve such building within the project until the water conveyance infrastructure sufficient to serve su	CO	NDITIONS OF A WEST OF EL D	CONDITIONS OF APPROVAL FOR THE RUSSELL RANCH LOTS 24 THROUGH 32 SUBDIVISION PROJECT (PN 17-288) WEST OF EL DORADO COUNTY LINE, EAST OF PLACERVILLE ROAD, AND NORTH OF WHITE ROCK TOAD SMALL-LOT VESTING TENTATIVE SUBDIVISION MAP	SION PROJEC F WHITE RO	CK TOAD CK TOAD
3A 18-2aSubmit Proof of Adequate Off-Site Water Conveyance Facilities and Implement Off- Site Infrastructure Service System or Ensure That Adequate Financing Is Secured.The owner/applicant shall submit proof to the City of Folsom that an adequate off-site water conveyance system either has been constructed or is ensured to the City's satisfaction. The off-site water conveyance infrastructure sufficient to provide adequate service to the project shall be in place for the amount of development identified in the tentative map before approval of a final subdivision map and issuance of building permits for all project phases, or their financing shall be ensured to the satisfaction of the Water conveyance infrastructure sufficient to serve such building within the project until the water conveyance infrastructure sufficient to serve such building has been constructed and is in place to the satisfaction of the City.M, B, O		Mitigation Measure	Condition / Mitigation Measure	When Required	Responsible
3A 18-2aSubmit Proof of Adequate Off-Site Water Conveyance Facilities and Implement Off- Site Infrastructure Service System or Ensure That Adequate Financing Is Secured.The owner/applicant shall submit proof to the City of Folsom that an adequate off-site water conveyance system either has been constructed or is ensured to the City's satisfaction. The off-site water conveyance infrastructure sufficient to provide adequate service to the project shall be in place for the amount of development identified in the tentative map before approval of a final subdivision map and issuance of building permits for all project phases, or their financing shall be ensured to the satisfaction of 				no un hour	
	123.		Submit Proof of Adequate Off-Site Water Conveyance Facilities and Implement Off- Site Infrastructure Service System or Ensure That Adequate Financing Is Secured. The owner/applicant shall submit proof to the City of Folsom that an adequate off-site water conveyance system either has been constructed or is ensured to the City's satisfaction. The off-site water conveyance infrastructure sufficient to provide adequate service to the project shall be in place for the amount of development identified in the tentative map before approval of a final subdivision map and issuance of building permits for all project phases, or their financing shall be ensured to the satisfaction of the City. A building permit shall not be issued for any building within the project until the water conveyance infrastructure sufficient to serve such building has been constructed and is in place to the satisfaction of the City.	M, B, O	CD (E)(B), PW

	Mitigation Measure	Condition / Mitigation Measure	When Required	Responsible
		BUILDING PERMIT REOUREMENTS	minhav	
124.		Master Plans The owner/applicant shall prepare complete and updated change pages to master plans (including reclaimed), sewer, grading and drainage (including boundaries of the 100- year floodplain) to the extent applicable as a result of the Specific Plan Amendment to the statisfaction of the City prior to the approval of a final map, improvement plans or grading plans. Timelines for approval of specified plans, guidelines, funding mechanisms, community facilities districts and land dedications set forth in Section 2.5.3 of the ARDA and any amendments thereto shall apply. The master plans shall be accompanied by engineering studies supporting the sizing, location and timing of the proposed facilities. Improvements shall be constructed in phases as the project develops in accompanied by engineering studies supporting the sizing, location and timing of the proposed facilities. Improvements shall be constructed in phases as the project develops and 3.9.1 of the ARDA and any amendments thereto. These phases may include necessary off-site improvements thereto. These phases are project develops in accompanied by engineering attudies accompane to fa particular phase or phases informed and any amendments thereto. These phases may include necessary off-site improvements to support development of a particular phase or phases in accompany sto provide secondary public acces, water transmission mains for different pressure zones or distribution mains to provide a looped water system, booster pumps and reservoirs to provide adequate water pressure and flow, sever trunk mains and temporary and/or permanent lift stations, temporary and/or permanent water quality/detention basins and drainage facilities and/ or outfalls. No changes in infrastructure from those shown in the complete and updated approved master plans shall be permitted unless and until the applicable master plan has been reviewed and approved by the City. Final lot/parcel configurations may need to be modified to accommodate the improvements identified in these	ß	CD (E, P)
		All on and off-site subdivision and Backbone Infrastructure improvements required to serve this project and any subsequent phase of the project, including but not limited to, roadway and transportation improvements, sanitary sewer, water, storm drainage, water quality/detention basins, etc. shall be completed to the satisfaction of the City prior to issuance of the first building permit within the project.	В	CD (E)

Mitigation Measure	Condition / Mitigation Measure		
Measure		When	Responsible
		Required	Department
126. The Russell Ranch Design Guidelines	The Russell Ranch Design Guidelines shall include a provision that all trash bins in		
residential areas shall be enclosed and	residential areas shall be enclosed and screened from view except when they are on the	В	CD (B)
street. Truck access to the bin shall b.	street. Truck access to the bin shall be subject to approval by the City.		

	Mitigation	Condition / Mitigation Moscuro	TT/L	
	Measure		wnen Required	Kesponsible Department
127.	3A.4-2a	Implement Additional Measures to Reduce Operational GHG Emissions.		
		 Include clean alternative energy features to promote energy self-sufficiency (e σ 		
		photovoltaic cells, solar thermal electricity systems, small wind turbines).		
		• Design buildings to meet CEC Tier II requirements (e.g., exceeding the		
		 Equirements of the 1106 24 [as of 200/] by 35%). Site buildings to take advantage of shade and mevailing winds and design 		
		landscaping and sun screens to reduce energy use.		
		• Install efficient lighting in all buildings (including residential). Also install lighting		
		control systems, where practical. Use daylight as an integral part of lighting systems in all buildings.		
		• Install light-colored "cool" pavements, and strategically located shade trees along all hicycle and nedestrian routes	В	CD (E)
		• With the excention of ornamental shade trees use unter efficient for formanic mith		
		native or drought-resistant species in all public area and commercial landscaping.		
		Install the infrastructure to use reclaimed water for landscape irrigation and/or		
		washing cars.		
		 Install water-efficient irrigation systems and devices, such as soil moisture-based irrigation controls 		
		Design buildings and lots to be water-efficient. Only install water-efficient fixtures		
		• Restrict watering methods (e.g., prohibit systems that apply water to nonvegetated		
		surfaces) and control runoff. Prohibit businesses from using pressure washers for		
		should be included in the Covenants, Conditions, and Restrictions of the		
		community.		
		Provide education about water conservation and available programs and incentives.		

Page 86 of 109

		SMALL-LOT VESTING TENTATIVE SUBDIVISION MAP		
	Mitigation Measure	Condition / Mitigation Measure	When Required	Responsible Department
127. Cont.	3A.4-2a	 To reduce stormwater runoff, which typically bogs down wastewater treatment systems and increases their energy consumption, construct driveways to single-family detached residences and parking lots and driveways of multifamily residential uses with pervious surfaces. Possible designs include Hollywood drives (two concrete strips with vegetation or aggregate in between) and/or the use of porous concrete, porous asphalt, turf blocks, or pervious pavers. Solid Waste Measures Reuse and recycle construction and demolition waste (including, but not limited to, soil, vegetation, concrete, lumber, metal, and cardboard). Provide interior and exterior storage areas for recyclables and green waste at all buildings. Provide interior and exterior storage areas for recyclables and green waste at all buildings. Provide education and publicity about reducing waste and available recycling services. Transportation and Motor Vehicles Provide the necessary for ride-sharing vehicles, designating a dequate passenger loading and unloading zones and waiting areas for recordinating ride-sharing). Provide the necessary facilities and multidens. 	œ	CD (E)
128.	-	Recorded Final Map Prior to the issuance of building permits, the owner/applicant shall provide a digital copy of the recorded Final Map (in AutoCAD format) to the Community Development Department. The exception to this requirement are model homes; subject to approval of the Community Development Department, building permits for model homes only may be issued prior to recording of the Final Map.	В	CD (E)

Mitigation Condition / Mitigation Measure When Measure Condition / Mitigation Measure When 129. Recorded Final Map Required 129. Prior to issuance of building permits, the owner/applicant shall provide the Folsom- B Cordova Unified School District with a corv of the recorded Final Man B	CO	NDITIONS OF A WEST OF EL D	CONDITIONS OF APPROVAL FOR THE RUSSELL RANCH LOTS 24 THROUGH 32 SUBDIVISION PROJECT (PN 17-288) WEST OF EL DORADO COUNTY LINE, EAST OF PLACERVILLE ROAD, AND NORTH OF WHITE ROCK TOAD SMALL-LOT VESTING TENTATIVE SUBDIVISION MAP	ISION PROJEC OF WHITE RO	CK TOAD CK TOAD
Recorded Final Map Prior to issuance of building permits, the owner/applicant shall provide the Folsom-Cordova Unified School District with a copy of the recorded Final Man		Mitigation Measure	Condition / Mitigation Measure	When Required	Responsible
Recorded Final Map Prior to issuance of building permits, the owner/applicant shall provide the Folsom- Cordova Unified School District with a copy of the recorded Final Man				na wa have	
	29.		Recorded Final Map		
			Prior to issuance of building permits, the owner/applicant shall provide the Folsom- Cordova Unified School District with a copy of the recorded Final Man.	В	CD (P),

Page 88 of 109

	Mitigation	Condition / Mitiration Money	TT/L		T
	Measure	Contaiton / Influgation Measure	W hen Required	Responsible Department	11-24
130.	3A.11-5	<i>Implement Measures to Reduce Noise from Project-Generated Stationary Sources.</i> The owner/applicant shall implement the following measures to reduce the effect of noise levels generated by on-site stationary noise sources that would be located within 600 feet of any noise-sensitive receptor:			ſ.
		 Routine testing and preventive maintenance of emergency electrical generators shall be conducted during the less sensitive daytime hours (i.e., 7:00 a.m. to 6:00 p.m.). All electrical generators shall be equipped with noise control (e.g., muffler) devices in accordance with manufacturers' specifications. 			
		• External mechanical equipment associated with buildings shall incorporate features designed to reduce noise emissions below the stationary noise source criteria. These features may include, but are not limited to, locating generators within equipment rooms or enclosures that incorporate noise-reduction features. such as acoustical			
		louvers, and exhaust and intake silencers. Equipment enclosures shall be oriented so that major openings (i.e., intake louvers, exhaust) are directed away from nearby noise-sensitive receptors.	В	CD (E)	
		• Parking lots shall be located and designed so that noise emissions do not exceed the stationary noise source criteria established in this analysis (i.e., 50 dB for 30 minutes in every hour during the daytime [7 a.m. to 10 p.m.] and less than 45 dB for 30 minutes of every hour during the night time [10 p.m.] or 10 p.m.] and less than 5 dB for			
		from noise sensitive land uses, or using buildings and topographic features to provide acoustic shielding for noise-sensitive land uses.			
		• Loading docks shall be located and designed so that noise emissions do not exceed the stationary noise source criteria established in this analysis (i.e., 50 dB for 30 minutes in every hour during the daytime [7 a.m. to 10 p.m.] and less than 45 dB for 30 minutes in every hour during the daytime [7 a.m. to 10 p.m.] and less than 45 dB for			
		portuntees of every nour during the main time [10 p.m. to / a.m.]). Reduction of loading dock noise can be achieved by locating loading docks as far away as possible from noise sensitive land uses, constructing noise barriers between loading docks and noise-sensitive land uses, or using buildings and topographic features to provide acoustic shielding for noise-sensitive land uses.			

		SMALL-LOT VESTING TENTATIVE SUBDIVISION MAP	L WILLE NUT	
	Mitigation Measure	Condition / Mitigation Measure	When Required	Responsible Department
131,		Design Review Approval Prior to issuance of a building permit for any residential units or the private recreational facility within the subdivision, the owner/applicant shall obtain Design Review and/or Planned Development approval from the Planning Commission for all buildings to be built within the subdivision. If the architecture is not consistent with the Russell Ranch Design Guidelines, the owner applicant may modify the plans or apply for a modification to the Design Guidelines to be approved by the Planning Commission.	ß	CD (P)
132.	3A.7-5	<i>Divert Seasonal Water Flows Away from Building Foundations.</i> The owner/applicant of each project phase shall either install subdrains (which typically consist of perforated pipe and gravel, surrounded by nonwoven geotextile fabric), or take such other actions as recommended by the geotechnical or civil engineer for the project that would serve to divert seasonal flows caused by surface infiltration, water seepage, and perched water during the winter months away from building foundations.	B	CD (B)(P)
133.	3A 16-3	Demonstrate Adequate SRWTP Wastewater Treatment Capacity. The owner/applicant shall demonstrate adequate capacity at the Sacramento Regional Water Treatment Plant for new wastewater flows generated by the project. This shall involve preparing a tentative map–level study and paying connection and capacity fees as identified by Sacramento Regional County Sanitation District. Approval of the final map and issuance of building permits for all project phases shall not be granted until the City verifies adequate Sacramento Regional Water Treatment Plant capacity is available for the amount of development identified in the tentative map. The written approval from the Sacramento Regional County Sanitation District shall be provided to the City.	M,B	CD (E) (B) PW
134.		Final exterior building and site lighting plans shall be submitted for review and approval by Community Development Department for aesthetics, level of illumination, glare and trespass prior to the issuance of any building permits. The exterior building and site lighting will be required to achieve energy efficient standards by installing high-intensity discharge (mercury vapor, high pressure sodium, or similar) lamps. In addition, lighting shall be equipped with a timer or photo condenser. Lighting shall be designed to be directed downward onto the project site and away from adjacent properties and public rights-of-way. Building-attached light fixtures shall be subject to review and approval by the Community Development Department to ensure that they have an architecturally consistent and appropriate design.	M,B	CD (E) (B) PW

CO	NDITIONS OF A WEST OF EL D	CONDITIONS OF APPROVAL FOR THE RUSSELL RANCH LOTS 24 THROUGH 32 SUBDIVISION PROJECT (PN 17-288) WEST OF EL DORADO COUNTY LINE, EAST OF PLACERVILLE ROAD, AND NORTH OF WHITE ROCK TOAD SMALL-LOT VESTING TENTATIVE SUBDIVISION MAP	SION PROJECT	CK TOAD
	Mitigation Measure	Condition / Mitigation Measure	When Required	Responsible Department
135.		The owner/applicant agrees to pay to the Folsom-Cordova Unified School District the maximum fee authorized by law for the construction and/or reconstruction of school facilities. The applicable fee shall be the fee established by the School District that is in effect at the time of the issuance of a building permit. Specifically, the owner/applicant agrees to pay any and all fees and charges and comply with any and all dedications or other requirements authorized under Section 17620 of the Education Code; Chapter 4.7 (commencing with Section 65970) of the Government Code; and Sections 65995, and 65995.7 of the Government Code;	M,B	CD (E) (B) PW

	Mitigation Measure	Condition / Mitigation Measure	When Required	Responsible Department
lt shou of fees Impler	ald be noted that m s. Below is a brief s mentation Schedule	TRAFFIC, ACCESS, CIRCULATION, AND PARKING REQUIREMENTS It should be noted that many of the Transportation, Traffic, and Circulation mitigation measures identified below will be satisfied through the payment of fees. Below is a brief summary of the fee types and their purpose. The acronyms for each fee type noted below are further noted in the Implementation Schedule column of each applicable mitigation measure to clarify how each mitigation measure is anticipated to be satisfied.	l be satisfied throu further noted in the throus in the satisfied to be satisf	
Public In Janı out of adopte	Public Facilities Financing Plan (PFFP): In January of 2014, the City of Folsom a out of the Plan Area. The PFFP includes adopted implementing ordinances and a	Public Facilities Financing Plan (PFFP): In January of 2014, the City of Folsom adopted the PFFP for the Folsom Plan Area which detailed all the infrastructure components to address full build out of the Plan Area. The PFFP includes various techniques including development fees to fund the necessary infrastructure. The City has prepared and adopted implementing ordinances and a nexus study required by State law to impose the associated development fees.	ure components to ructure. The City	address full build has prepared and
Includ cumul: roadw:	led in the PFFP are ative impacts on w ay system. Particij	Included in the PFFP are a number roadway projects including the Highway Interchanges that the Russell Ranch Subdivision project will have cumulative impacts on within the Folsom Plan Area. The PFFP was designed to satisfy the "fair share" financing of all the Plan Area's backbone roadway system. Participating in this fee program will satisfy numerous roadway mitigation measures as shown in the MMRP table.	odivision project w all the Plan Area's te MMRP table.	vill have s backbone
Sacrar The C. This fe permit Januar	Sacramento County Tran The City has established This fee will be included permit issuance. The bas January 2, 2014.	Sacramento County Transportation Development Fee (SCTDF) contribution: The City has established a "fair share" fee to mitigate roadway impacts outside the project boundaries and within unincorporated Sacramento County. This fee will be included in the City Facilities portion of the Public Facilities Financing Plan program and will be collected at the time of building permit issuance. The basis for the calculation of the fee is a report entitled, "Fair Share Cost Allocation Sacramento County & City of Folsom" dated January 2, 2014.	ncorporated Sacra lected at the time (County & City of]	mento County. of building Folsom" dated
Cal Tr The C Highw them.	Cal Trans/ City Memorar The City of Folsom and C Highway 50. The MOU them. The City has estab permit issuance.	Cal Trans/ City Memorandum of Understanding (Cal Trans MOU): The City of Folsom and Cal Trans entered into an MOU on December 17, 2014 to establish a fee mechanism to address the "fair share" impacts to Highway 50. The MOU identifies all the highway improvements for which there are mitigation measures and potential construction projects to address them. The City has established a fee in the City Facilities portion of the Public Facilities Financing Plan and it will be collected at the time of building permit issuance.	sss the "fair share" ial construction pr e collected at the t	² impacts to ojects to address ime of building
136.	3A 15-4b,d 4.8-2(a)	<i>East Bidwell/from Point</i> Prior to issuance of a building permit, the owner/applicant shall pay a fair share fee to the City of Folsom towards the modification to the westbound approach to the East Bidwell Street/Iron Point Road intersection to include three left-turn lanes, two through lanes, and one right-turn lane.	B (pay FPPF fee)	CD (E), PW

SMALL-LOT VESTING TENTATIVE SUBDIVISION MAP		STATES FOR LEVILLA LEVILLA DUDINI VISION MAL		
	Mitigation Measure	Condition / Mitigation Measure	When Required	Responsible Department
137.	3A15-1c	Scott Road (West)/White Rock Road To ensure that the Scott Road (West)/White Rock Road intersection operates at an acceptable LOS, a traffic signal shall be installed.	B (pav SCTDF)	CD (E), PW
138.	3A 15-4f	 <i>Empire Ranch Road/Iron Point Road Intersection</i> To ensure that the Empire Ranch Road / Iron Point Road intersection operates at a LOS D or better, all of the following improvements are required: The eastbound approach shall be reconfigured to consist of one left-turn lane, two through lanes, and a right-turn lane. The westbound approach shall be reconfigured to consist of two left-turn lane, two through lane, and a through-right lane. The northbound approach shall be reconfigured to consist of two left-turn lane, two through lanes, and a right-turn lane. The northbound approach shall be reconfigured to consist of two left-turn lanes, one through lanes, and a right-turn lane. The northbound approach shall be reconfigured to consist of two left-turn lanes, three through lanes, and a right-turn lane. The northbound approach shall be reconfigured to consist of two left-turn lanes, three through lanes, and a right-turn lane. 	B (pay PFFP fee)	CD (E), PW
139.	3A 15-1s 4.8-3	US 50 from Sunrise Boulevard to East Bidwell Street/Scott Road Participate in Fair Share Funding of Improvements to Reduce Impacts on Eastbound U.S. 50 between Sunrise Boulevard to East Bidwell Street/Scott Road (Freeway Segment 4). To ensure that Eastbound U.S. 50 operates at an acceptable LOS between Folsom Boulevard and Prairie City Road an auxiliary lane shall be constructed. This improvement was recommended in the Traffic Operations Analysis Report for the U.S. 50 Auxiliary Lane Project. This improvement is included in the proposed 50 Corridor Mobility Fee Program. The owner/applicant shall pay its proportionate share of funding of improvements, as may be determined by a nexus study or other appropriate and reliable mechanism paid for by the owner/applicant, to reduce the impacts to Eastbound U.S. 50 between Sunrise Boulevard to East Bidwell Street/Scott Road (Freeway Segment 4).	B (Caltrans MOU)	CD (E), PW

Page 93 of 109

CO	NDITIONS OF A WEST OF EL D	CONDITIONS OF APPROVAL FOR THE RUSSELL RANCH LOTS 24 THROUGH 32 SUBDIVISION PROJECT (PN 17-288) WEST OF EL DORADO COUNTY LINE, EAST OF PLACERVILLE ROAD, AND NORTH OF WHITE ROCK TOAD SMALL-LOT VESTING TENTATIVE SUBDIVISION MAP	SION PROJEC F WHITE RO	T (PN 17-288) CK TOAD
	Mitigation Measure	Condition / Mitigation Measure	When Required	Responsible Department
140,	3A 15-1u	<i>Westbound U.S. 50 between Prairie City Road and Folsom Boulevard</i> To ensure that Westbound U.S. 50 operates at an acceptable LOS between Prairie City Road and Folsom Boulevard, an auxiliary lane shall be constructed. This improvement was recommended in the Traffic Operations Analysis Report for the U.S. 50 Auxiliary Lane Project. This improvement is included in the proposed 50 Corridor Mobility Fee Program. The owner/applicant shall pay its proportionate share of funding of improvements, as may be determined by a nexus study or other appropriate and reliable mechanism paid for by the owner/applicant, to reduce the impacts to Westbound U.S. 50 between Prairie City Road and Folsom Boulevard.	B (Caltrans MOU)	CD (E), PW
141.	3A 15-1x	<i>U.S. 50 Eastbound/Prairie City Road Diverge</i> To ensure that Eastbound U.S. 50 operates at an acceptable LOS at the Prairie City Road off-ramp diverge, an auxiliary lane from the Folsom Boulevard merge shall be constructed. This improvement was recommended in the Traffic Operations Analysis Report for the U.S. 50 Auxiliary Lane Project. This auxiliary lane improvement is included in the proposed 50 Corridor Mobility Fee Program. The owner/applicant shall pay its proportionate share of funding of improvements to reduce the impacts to the U.S. 50 Eastbound/Prairie City Road diverge.	B (Caltrans MOU)	CD (E), PW
142.	3A 15-1y	<i>U.S. 50 Eastbound/Prairie City Road Direct Merge</i> To ensure that Eastbound U.S. 50 operates at an acceptable LOS at the Prairie City Road on-ramp direct merge, an auxiliary lane to the East Bidwell Street – Scott Road diverge shall be constructed. This auxiliary lane improvement included in the proposed 50 Corridor Mobility Fee Program. The owner/applicant shall pay its proportionate share of funding of improvements to reduce the impacts to the U.S. 50 Eastbound/Prairie City Road direct merge.	B (Caltrans MOU)	CD (E), PW
143.	3A 15-1z	U.S. 50 Eastbound/Prairie City Road Flyover On-Ramp to Oak Avenue Parkway Off- Ramp Weave To ensure that Eastbound U.S. 50 operates at an acceptable LOS at the Prairie City Road flyover on-ramp to Oak Avenue Parkway off-ramp weave, an improvement acceptable to Caltrans shall be implemented to eliminate the unacceptable weaving conditions. Such an improvement may involve a "braided ramp". The owner/applicant shall pay its proportionate share of funding of improvements to reduce the impacts to the U.S. 50 Eastbound / Prairie City Road flyover on-ramp to Oak Avenue Parkway off- ramp weave.	B (PFFP)	CD (E), PW

Page 94 of 109

		SMALL-LOT VESTING TENTATIVE SUBDIVISION MAP		
	Mitigation Measure	Condition / Mitigation Measure	When Required	Responsible Department
144.	3A 15-1aa	<i>U.S. 50 Eastbound/Oak Avenue Parkway Loop Merge</i> To ensure that Eastbound U.S. 50 operates at an acceptable LOS at the Oak Avenue Parkway loop merge, an auxiliary lane to the East Bidwell Street – Scott Road diverge shall be constructed. This auxiliary lane improvement is included in the proposed 50 Corridor Mobility Fee Program. The owner/applicant shall pay its proportionate share of funding of improvements to reduce the impacts to the U.S. 50 Eastbound/ Oak Avenue Parkway loop merge (Freeway Merge 9).	B (Caltrans MOU)	CD (E), PW
145.	3A 15-1dd	<i>U.S. 50 Westbound/Empire Ranch Road Loop Ramp Merge</i> To ensure that Westbound U.S. 50 operates at an acceptable LOS, the northbound Empire Ranch Road loop on-ramp should start the westbound auxiliary lane that ends at the East Bidwell Street – Scott Road off ramp. The slip on-ramp from southbound Empire Ranch Road would merge into this extended auxiliary lane. Improvements to this freeway segment shall be implemented by Caltrans. The owner/applicant shall pay its proportionate share of funding of improvements to reduce the impacts to the U.S. 50 Westbound/Empire Ranch Road loop ramp merge.	B (Caltrans MOU)	CD (E), PW
146.	3A 15-lee	U.S. 50 Westbound/Oak Avenue Parkway Loop Ramp Merge To ensure that Westbound U.S. 50 operates at an acceptable LOS, the northbound Oak Avenue Parkway loop on-ramp should start the westbound auxiliary lane that ends at the Prairie City Road off-ramp. The slip on-ramp from southbound Oak Avenue Parkway would merge into this extended auxiliary lane. Improvements to this freeway segment shall be implemented by Caltrans. The owner/applicant shall pay its proportionate share of funding of improvements to reduce the impacts to the U.S. 50 Westbound/Oak Avenue Parkway loop ramp merge.	B (Caltrans MOU)	CD (E), PW
147.	3A 15-1ff	<i>U.S. 50 Westbound/Prairie City Road Loop Ramp Merge</i> To ensure that Westbound U.S. 50 operates at an acceptable LOS at the Prairie City Road loop ramp merge, an auxiliary lane to the Folsom Boulevard off ramp diverge shall be constructed. This auxiliary lane improvement is included in the proposed 50 Corridor Mobility Fee Program. The owner/applicant shall pay its proportionate share of funding of improvements to reduce the impacts to the U.S. 50 Westbound/Prairie City Road Loop Ramp Merge.	B (Caltrans MOU)	CD (E), PW

1

	Mitigation	Condition / Mitigation Measure	When	Responsible
	Measure		Required	Department
148.	3A-15-1gg	<i>U.S. 50 Westbound/Prairie City Road Direct Ramp Merge</i> To ensure that Westbound U.S. 50 operates at an acceptable LOS at the Prairie City Road direct ramp merge, an auxiliary lane to the Folsom Boulevard off ramp diverge shall be constructed. This auxiliary lane improvement is included in the proposed 50 Corridor Mobility Fee Program. The owner/applicant shall pay its proportionate share of funding of improvements, to reduce the impacts to the U.S. 50 Westbound/Prairie City Road direct ramp merge.	B (Caltrans MOU)	CD (E), PW
149.	3A 15-4t	Eastbound US 50 between Prairie City Road and Oak Avenue Parkway To ensure that Eastbound US 50 operates at an acceptable LOS between Prairie City Road and Oak Avenue Parkway, the northbound Prairie City Road slip on-ramp should merge with the eastbound auxiliary lane that extends to and drops at the Oak Avenue Parkway off ramp and the southbound Prairie City Road flyover on-ramp should be braided over the Oak Avenue Parkway off ramp. Improvements to this freeway segment shall be implemented by Caltrans. The owner/applicant shall pay its proportionate share of funding of improvements, as may be determined by a nexus study or other appropriate and reliable mechanism paid for by owner/applicant, to reduce the impacts to Eastbound U.S. 50 between Prairie City Road and Oak Avenue Parkway.	B (pay PFFP/ Interchange fee)	CD (E), PW
150.	3A 15-4u	<i>U.S. 50 Eastbound / Prairie City Road Slip Ramp Merge.</i> To ensure that Eastbound US 50 operates at an acceptable LOS, the northbound Prairie City Road slip on-ramp should start the eastbound auxiliary lane that extends to and drops at the Oak Avenue Parkway off ramp (see mitigation measure 3A.15-4u, w and x), and the southbound Prairie City Road flyover on-ramp should be braided over the Oak Avenue Parkway off ramp. Improvements to this freeway segment shall be implemented by Caltrans. The owner/applicant shall pay its proportionate share of funding of improvements, as may be determined by a nexus study or other appropriate and reliable mechanism paid for by owner/applicant, to reduce the impacts to the U.S. 50 Eastbound / Prairie City Road slip ramp merge.	B (pay PFFP fee)	CD (E), PW

Page 96 of 109

5	WEST OF EL D	WEST OF EL DORADO COUNTY LINE, EAST OF PLACERVILLE ROAD, AND NORTH OF WHITE ROCK TOAD SMALL-LOT VESTING TENTATIVE SUBDIVISION MAP	SION PROJEC F WHITE RO	T (PN 17-288) CK TOAD
	Mitigation Measure	Condition / Mitigation Measure	When Required	Responsible Department
151.	3A 15-4v	U.S. 50 Eastbound / Prairie City Road Flyover On-ramp to Oak Avenue Parkway Off Ramp Weave To ensure that Eastbound US 50 operates at an acceptable LOS, the northbound Prairie City Road slip on-ramp should start the eastbound auxiliary lane that extends to and drops at the Oak Avenue Parkway off ramp (see mitigation measure 3A.15-4u, v and x), and the southbound Prairie City Road flyover on-ramp should be braided over the Oak Avenue Parkway off ramp. Improvements to this freeway segment shall be implemented by Caltrans. The owner/applicant shall pay its proportionate share of funding of improvements, as may be determined by a nexus study or other appropriate and reliable mechanism paid for by the owner/applicant, to reduce the impacts to the U.S. 50 Eastbound / Prairie City Road Flyover On-ramp to Oak Avenue Parkway Off Ramp Weave.	B (pay PFFP fee)	CD (E), PW
152.	3A 15-4w	<i>U.S. 50 Eastbound / Oak Avenue Parkway Loop Ramp Merge</i> To ensure that Eastbound US 50 operates at an acceptable LOS, the southbound Oak Avenue Parkway loop on-ramp should merge with the eastbound auxiliary lane that starts at the southbound Prairie City Road braided flyover on-ramp and ends at the East Bidwell Street – Scott Road off ramp (see mitigation measure 3A.15-4u, v and w). Improvements to this freeway segment shall be implemented by Caltrans. The owner/applicant shall pay its proportionate share of funding of improvements, as may be determined by a nexus study or other appropriate and reliable mechanism paid for by the owner/applicant, to reduce the impacts to U.S. 50 Eastbound / Oak Avenue Parkway Loop Ramp Merge.	B (pay PFFP fee)	CD (E), PW
153.	3A 15-4x	<i>U.S. 50 Westbound / Empire Ranch Road Loop Ramp Merge</i> To ensure that Westbound US 50 operates at an acceptable LOS, the northbound Empire Ranch Road loop on-ramp should start the westbound auxiliary lane that ends at the East Bidwell Street – Scott Road off ramp. The slip on-ramp from southbound Empire Ranch Road slip ramp would merge into this extended auxiliary lane. Improvements to this freeway segment shall be implemented by Caltrans. The owner/applicant shall pay its proportionate share of funding of improvements, as may be determined by a nexus study or other appropriate and reliable mechanism paid for by owner/applicant, to reduce the impacts to the U.S. 50 Westbound / Empire Ranch Road loop ramp merge.	B (pay PFFP fee)	CD (E), PW

		SMALL-LOT VESTING TENTATIVE SUBDIVISION MAP		
	Mitigation Measure	Condition / Mitigation Measure	When Required	Responsible Department
				· · · · · · · · · · · · · · · · · · ·
154.	3A 15-4y	<i>U.S. 50 Westbound / Prairie City Road Loop Ramp Merge.</i> To ensure that Westbound US 50 operates at an acceptable LOS, the northbound Prairie City Road loop on-ramp should start the westbound auxiliary lane that continues beyond the Folsom Boulevard off ramp. The slip on-ramp from southbound Prairie City Road slip ramp would merge into this extended auxiliary lane. Improvements to this freeway segment shall be implemented by Caltrans. The owner/applicant shall pay its proportionate share of funding of improvements, as may be determined by a nexus study or other appropriate and reliable mechanism paid for by owner/applicant, to reduce the impacts to the U.S. 50 Westbound / Prairie City Road Loop Ramp Merge.	B (pay PFFP fee)	CD (E), PW
155.	3A 15-2a	Provide Options for Alternative Transportation Modes. The owner/applicant for any particular discretionary development application shall participate in capital improvements and operating funds for transit service to increase the percent of travel by transit. The project's fair-share participation and the associated timing of the improvements and service shall be identified in the project conditions of approval and/or the project's development agreement. Improvements and service shall be coordinated, as necessary, with Folsom Stage Lines and Sacramento RT.	B (pay PFFP fee and Transit fee)	CD (E), PW
156.	3A 15-1a	<i>Folsom Boulevard/Blue Ravine Road Intersection</i> To ensure that the Folsom Boulevard/Blue Ravine Road intersection operates at an acceptable LOS, the eastbound approach shall be reconfigured to consist of two left-turn lanes, one through lane, and one right-turn lane. The owner/applicant shall pay its proportionate share of funding of improvements, as may be determined by a nexus study or other appropriate and reliable mechanism paid for by owner/applicant, to reduce the impacts to the Folsom Boulevard/Blue Ravine Road intersection	B (pay PFFP fee)	CD (E), PW
157.	3A 15-1b	<i>Sibley Street/ Blue Ravine Road Intersection</i> To ensure that the Sibley Street/Blue Ravine Road intersection operates at an acceptable LOS, the northbound approach shall be reconfigured to consist of two left-turn lanes, two through lanes, and one right-turn lane. The owner/applicant shall pay its proportionate share of funding of improvements, as may be determined by a nexus study or other appropriate and reliable mechanism paid for by the owner/applicant, to reduce the impacts to the Sibley Street/Blue Ravine Road intersection	B (pay PFFP fee)	CD (E), PW

		SMALL-LOT VESTING TENTATIVE SUBDIVISION MAP		
	Mitigation Measure	Condition / Mitigation Measure	When Required	Responsible Department
158.	3A.15-1i	Grant Line Road/White Rock Road Intersection and to White Rock Road widening between the Rancho Cordova City limit to Prairie City Road Improvements shall be made to ensure that the Grant Line Road/White Rock Road Improvements shall be made to ensure that the Grant Line Road/White Rock Road intersection operates at an acceptable LOS. The currently County proposed White Rock Road widening project will widen and realign White Rock Road from the Rancho Cordova City limit to the El Dorado County Line). This widening includes improvements Proposed Project and build alternatives will widen White Rock Road to five lanes from Prairie City Road to the El Dorado County Line). This widening includes improvements to the Grant Line Road intersection and realigning White Rock Road to be the through movement. The improvements include two eastbound through lanes, one eastbound right turn lane, two northbound left turn lanes, two westbound left turn lanes and two westbound through lanes. This improvement also includes the signalization of the White Rock Road and Grant Line Road intersection. With implementation of this improvement, the intersection would operate at an acceptable LOS A. The owner/applicant shall pay its proportionate share of funding of improvements to the agency responsible for improvements, based on a program established by that agency to reduce the impacts to the Grant Line Road intersection	B (pay SCTDF)	CD (E), PW
159.	3A.15-10	 Eastbound U.S. 50 as an alternative to improvements at the Folsom Boulevard/U.S. 50 Eastbound Ramps Intersection The owner/applicant shall pay its proportionate share of funding of improvements to the agency responsible for improvements, based on a program established by that agency to reduce the impacts to the Folsom Boulevard/U.S. 50 Eastbound Ramps intersection (Caltrans Intersection 4). To ensure that the Folsom Boulevard/U.S. 50 eastbound ramps intersection armps intersection 0.S. 50 from Hazel Avenue to east of Folsom Boulevard. S. 50 Auxiliary Lane Project. 	B (Caltrans MOU)	CD (E), PW

		SMALL-LOT VESTING TENTATIVE SUBDIVISION MAP		
	Mitigation Measure	Condition / Mitigation Measure	When Required	Responsible Department
160.	3A.15-1p	<i>Grant Line Road/State Route 16 Intersection</i> To ensure that the Grant Line Road/State Route 16 intersection operates at an acceptable LOS, the northbound and southbound approaches shall be reconfigured to consist of one left-turn lane and one shared through/right-turn lane. Protected left-turn signal phasing shall be provided on the northbound and southbound approaches. Improvements to the Grant Line Road/State Route 16 intersection are contained within the County Development Fee Program, and are scheduled for Measure A funding. Improvements to this intersection shall be implemented by Caltrans, Sacramento County, and the City of Rancho Cordova. The owner/applicant shall pay its proportionate share of funding of improvements to the agency responsible for improvements, based on a program established by that agency to reduce the impacts to the Grant Line Road/State Route 16 intersection.	B (Caltrans MOU/ SCTDF)	CD (E), PW
161.	3A.15-1q	<i>Eastbound U.S. 50 between Zinfandel Drive and Sunrise Boulevard</i> To ensure that Eastbound U.S. 50 operates at an acceptable LOS between Zinfandel Drive and Sunrise Boulevard, a bus/carpool (HOV) lane shall be constructed. This improvement is currently planned as part of the Sacramento 50 Bus-Carpool Lane and Community Enhancements Project. The owner/applicant shall pay its proportionate share of funding of improvements to the agency responsible for improvements, based on a program established by that agency to reduce the impacts to Eastbound U.S. 50 between Zinfandel Drive and Sunrise Boulevard	B (Caltrans MOU)	CD (E), PW
162.	3A.15-1r	Eastbound U.S. 50 between Hazel Avenue and Folsom Boulevard To ensure that Eastbound U.S. 50 operates at an acceptable LOS between Hazel Avenue and Folsom Boulevard, an auxiliary lane shall be constructed. This improvement was recommended in the Traffic Operations Analysis Report for the U.S. 50 Auxiliary Lane Project. This improvement is included in the proposed 50 Corridor Mobility Fee Project. This improvement is included in the proposed 50 Corridor Mobility Fee Program. The owner/applicant shall pay its proportionate share of funding of improvements to the agency responsible for improvements, based on a program established by that agency to reduce the impacts to Eastbound U.S. 50 between Hazel Avenue and Folsom Boulevard	B (Caltrans MOU)	CD (E), PW

Page 100 of 109

		SMALL-LOT VESTING TENTATIVE SUBDIVISION MAP		
	Mitigation Measure	Condition / Mitigation Measure	When Required	Responsible Department
163.	3A.15-1v	 Westbound U.S. 50 between Hazel Avenue and Sunrise Boulevard To ensure that Westbound U.S. 50 operates at an acceptable LOS between Hazel Avenue and Sunrise Boulevard, an auxiliary lane shall be constructed. This improvement was recommended in the Traffic Operations Analysis Report for the U.S. 50 Auxiliary Lane Project, and included in the proposed Rancho Cordova Parkway interchange project. Improvements to this freeway segment shall be implemented by Caltrans. The owner/applicant shall pay its proportionate share of funding of improvements to the agency responsible for improvements, based on a program established by that agency to reduce the impacts to Westbound U.S. 50 between Hazel Avenue and Sunrise Boulevard 	B (Caltrans MOU)	CD (E), PW
164.	3A.15-1w	U.S. 50 Eastbound/Folsom Boulevard Ramp Merge To ensure that Eastbound U.S. 50 operates at an acceptable LOS at the Folsom Boulevard merge, an auxiliary lane from the Folsom Boulevard merge to the Prairie City Road diverge shall be constructed. This improvement was recommended in the Traffic Operations Analysis Report for the U.S. 50 Auxiliary Lane Project. This improvement is improvement is included in the proposed 50 Corridor Mobility Fee Program. The owner/applicant shall pay its proportionate share of funding of improvements to the agency to reduce the impacts to the U.S. 50 Eastbound/Folsom Boulevard Ramp Merge	B (Caltrans MOU)	CD (E), PW
165.	3A.15-1hh	<i>U.S. 50 Eastbound/Folsom Boulevard</i> To ensure that Westbound U.S. 50 operates at an acceptable LOS at the Folsom Boulevard Diverge, an auxiliary lane from the Prairie City Road loop ramp merge shall be constructed. Improvements to this freeway segment shall be implemented by Caltrans. This auxiliary lane improvement is included in the proposed 50 Corridor Mobility Fee Program. The owner/applicant shall pay its proportionate share of funding of improvements, as may be determined by a nexus study or other appropriate and reliable mechanism paid for by the owner/applicant, to reduce the impacts to the U.S. 50 Eastbound / Folsom Boulevard diverge	B (Caltrans MOU)	CD (E), PW

	Mitigation Measure	Condition / Mitigation Measure	When	Responsible
			namhaa	DCDAI MICH
166.	3A.15-1ii	U.S. 50 Westbound/Hazel Avenue Direct Ramp Merge To ensure that Westbound U.S. 50 operates at an acceptable LOS at the Hazel Avenue direct ramp merge, an auxiliary lane to the Sunrise Boulevard off ramp diverge shall be constructed. This auxiliary lane immervement is included in the merged 50 Consider.	B	CD (E), PW
		Mobility Fee Program. The owner/applicant shall pay its proportionate share of funding of improvements to the agency responsible for improvements, based on a program established by that agency to reduce the impacts to the U.S. 50 Westbound/Hazel	(Calitans MOU)	
		Avenue unect ramp merge.		
167.	3A.15-2b	<i>Participate in the City's Transportation System Management Fee Program</i> The owner/applicant for any particular discretionary development application shall pay an appropriate amount into the City's existing Transportation System Management Fee Program to reduce the number of single-occupant automobile travel on area roadways and intersections.	В	CD (E), PW
168.	3A.15-3	Pay Full Cost of Identified Improvements that Are Not Funded by the City's Fee	B	CD (E), PW
		Program. In accordance with Measure W, the owner/applicant for any particular discretionary development application shall provide fair-share contributions to the Citv's	(Caltrans MOU, PFFP	
		transportation impact fee program to fully fund improvements only required because of the Specific Plan.		
169.	3A.15-4a	Sibley Street/Blue Ravine Road Intersection To ensure that the Siblev Street/Blue Ravine Road intersection operates at a LOS D		
		with less than the Cumulative No Project delay, the northbound approach shall be reconfigured to consist of two left-turn lanes, two through lanes, and one dedicated	B Pav PFFP fee	CD (E), PW
		right-turn lane. The owner/applicant shall pay its proportionate share of funding of		
		improvements, as may be determined by a nexus study or other appropriate and reliable mechanism paid for by owner/applicant, to reduce the impacts to the Sibley Street/Blue		
		NAVILIE ROAD INTERSECTION		

Page 102 of 109

	Mitigation Measure	Condition / Mitigation Measure	When Beguired	Responsible
			namhaar	
170.	3A.15-4c	East Bidwell Street/College Street To ensure that the East Bidwell Street/College Street intersection operates at acceptable		
		LOS C or better, the westbound approach shall be reconfigured to consist of one left-	В	CD (E), PW
		turn lane, one left / through lane, and two dedicated right-turn lanes. The owner/applicant shall pay its proportionate share of funding of improvements as may	Pay PFFP fee	
		be determined by a nexus study or other appropriate and reliable mechanism paid for by		
		cant, to reduce		
,		Intersection.		
171	3A.15-4g	Oak Avenue Parkway/Easton Valley Parkway		
		To ensure that the Oak Avenue Parkway/Easton Valley Parkway intersection operates at	В	CD (E), PW
		an acceptable LOS the southbound approach shall be reconfigured to consist of two left-	Pay SCTDF	
		turn lanes, two through lanes, and two right-turn lanes.		
172.	3A.15-1f	Oak Avenue Parkway/Middle Road Intersection	В	CD (E). PW
		To ensure that the Oak Avenue Parkway/Middle Road intersection (as shown in the	Pay PFFP fee	
		FPA) operates at an acceptable LOS, control all movements with a stop sign.		
173.	3A.15-1j	Hazel Avenue between Madison Avenue and Curragh Downs Drive	В	CD (E), PW
		To ensure that Hazel Avenue operates at an acceptable LOS between Curragh Downs	Pay SCTDF	
		Drive and Gold Country Boulevard, Hazel Avenue must be widened to six lanes. This		
		improvement is part of the County adopted Hazel Avenue widening project.		
174.	3A.15-11:	White Rock Road/Windfield Way Intersection		
		10 ensure that the White Rock Road/Windfield Way intersection operates at an	B	PW
		acceptable LOS, the intersection must be signalized and separate northoound left and right firm lanes must he stringd The availant shall nov its monophonets about of	Pay SCIDF	
		finding of immentances to the grange and organic particular parts to the firm of immentances of the grange of the		
		program established by that agency to reduce the immacts to the White Rock		
		Road/Windfield Way intersection.		

	Mitigation	Condition / Mitigation Measure	When	Responsible
	Micasule		Required	Department
175.	3A.15-4i	<i>Grant Line Road/White Rock Road Intersection</i> To ensure that the Grant Line Road/White Rock Road intersection operates at an acceptable LOS E or better this intersection should be replaced by some type of grade separated intersection or interchange.	ſ	
		Improvements to this intersection are identified in the Sacramento County's Proposed General Plan. Implementation of these improvements would assist in reducing traffic impacts on this intersection by providing acceptable operation. Intersection improvements must be implemented by Sacramento County. The applicant shall pay its proportionate share of funding of improvements to the agency responsible for improvements based on a program established by that agency to show the improvements.	B Pay SCTDF	Md
		the Grant Line Road/White Rock Road intersection.		
176.	3A.15-4j	<i>Grant Line Road between White Rock Road and Kiefer Boulevard</i> To improve operation on Grant Line Road between White Rock Road and Kiefer Boulevard, this roadway segment must be widened to six lanes. This improvement is proposed in the Sacramento County and the City of Rancho Cordova General Plans; however, it is not in the 2035 MTP. Improvements to this roadway segment must be implemented by Sacramento County and the City of Rancho Cordova.	B Pay SCTDF	Sacramento County
		The applicant shall pay its proportionate share of funding of improvements to the agency responsible for improvements, based on a program established by that agency to reduce the impacts to Grant Line Road between White Rock Road and Kiefer Boulevard.		City of Rancho Cordova
		The identified improvement would more than offset the impacts specifically related to the Folsom South of U.S. 50 project on this roadway segment.		

	Mitter	SMALL-LOT VESTING TENTATIVE SUBDIVISION MAP		
	Mittigation	Condition / Mitigation Measure	When	Responsible
	Measure		Required	Department
177.	3A.15-4k	<i>Grant Line Road between Kiefer Boulevard and Jackson Highway</i> To improve operation on Grant Line Road between Kiefer Boulevard Jackson Highway, this roadway segment could be widened to six lanes. This improvement is proposed in the Sacramento County and the City of Rancho Cordova General Plans; however, it is not in the 2035 MTP. Improvements to this roadway segment must be implemented by Sacramento County and the City of Rancho Cordova.	B Pay SCTDF	Sacramento County
		The applicant shall pay its proportionate share of funding of improvements to the agency responsible for improvements, based on a program established by that agency to reduce the impacts to Grant Line Road between Kiefer Boulevard and Jackson Highway.		City of Rancho Cordova
		The identified improvement would more than offset the impacts specifically related to the Folsom South of U.S. 50 project on this roadway segment.		
178.	3A.15-41	Hazel Avenue between Curragh Downs Drive and U.S. 50 Westbound Ramps The applicant shall pay its proportionate share of funding of improvements to the agency responsible for improvements on Hazel Avenue, based on a program established by that agency to reduce the impacts to Hazel Avenue between Curragh Downs Drive and U.S. 50 Westbound Ramps.	B Pay SCTDF	Sacramento County City of Rancho Cordova

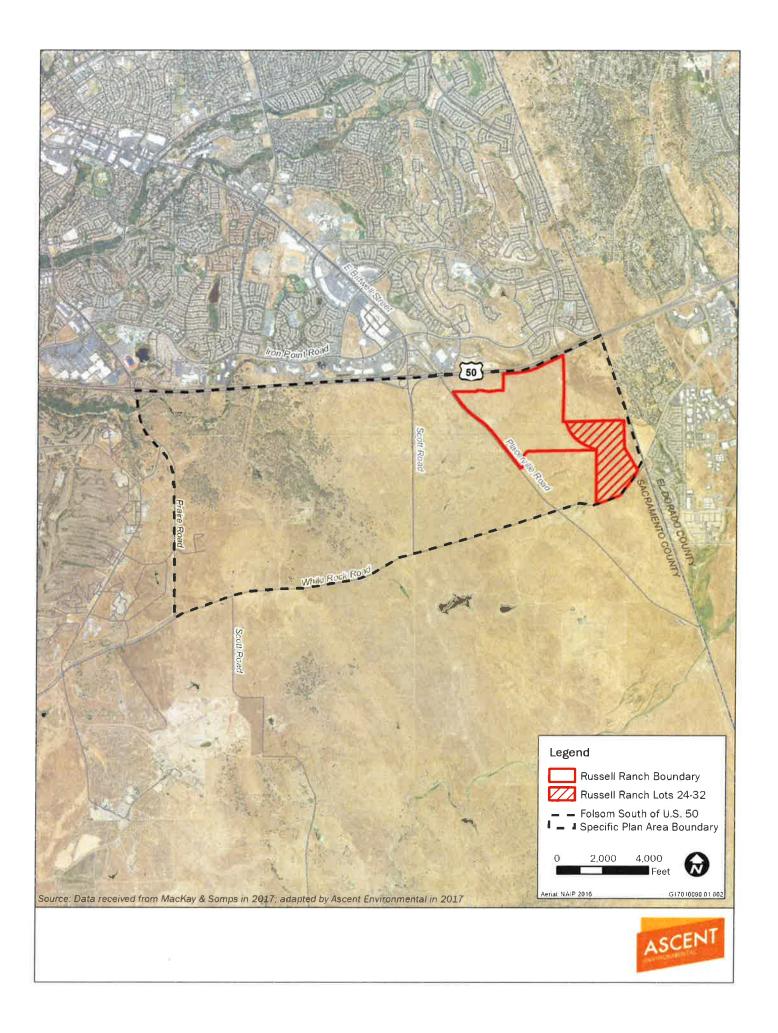
		SMALL-LOT VESTING TENTATIVE SUBDIVISION MAP		
	Mitigation Measure	Condition / Mitigation Measure	When Required	Responsible Department
179.	3A.15-4m	<i>White Rock Road between Grant Line Road and Prairie City Road</i> To improve operation on White Rock Road between Grant Line Road and Prairie City Road, this roadway segment shall be widened to six lanes. This improvement is included in the 2035 MTP but is not included in the Sacramento County General Plan. Improvements to this roadway segment must be implemented by Sacramento County.	1	
		The identified improvement would more than offset the impacts specifically related to the Folsom South of U.S. 50 project on this roadway segment. However, because of other development in the region that would substantially increase traffic levels, this roadway segment would continue to operate at an unacceptable LOS F even with the capacity improvements identified to mitigate Folsom Plan Area impacts.	B Pay SCTDF	Sacramento County
		The applicant shall pay its proportionate share of funding of improvements to the agency responsible for improvements, based on a program established by that agency to reduce the impacts to White Rock Road between Grant Line Road and Prairie City Road.		
180.	3A.15-4n	White Rock Road between Empire Ranch Road and Carson Crossing Road To improve operation on White Rock Road between Empire Ranch Road and Carson Crossing Road, this roadway segment shall be widened to six lanes. Improvements to this roadway segment shall be implemented by Sacramento County.	B Pay SCTDF	Sacramento County
		The applicant shall pay its proportionate share of funding of improvements to the agency responsible for improvements, based on a program established by that agency to reduce the impacts to White Rock Road between Empire Ranch Road and Carson Crossing Road.		
181.	3A.15-40	White Rock Road/Carson Crossing Road Intersection To ensure that the White Rock Road/Carson Crossing Road intersection operates at an acceptable LOS, the eastbound right turn lane shall be converted into a separate free right turn lane, or double right. Improvements to this intersection must be implemented by El Dorado County. The applicant shall pay its proportionate share of funding of improvements to the agency responsible for improvements, based on a program established by that agency to reduce the impacts to the White Rock Road/Carson	B Pay SCTDF	CD (E), PW
		Crossing Koad Intersection.		

	Mitigation	SMALL-LUT VESTING TENTATIVE SUBDIVISION MAP Condition / Mitigation Measure	When	Benoneihlo
	Measure		Required	Department
182.	3A.15-4p	<i>Hazel Avenue/U.S. 50 Westbound Ramps Intersection</i> To ensure that the Hazel Avenue/U.S. 50 westbound ramps intersection operates at an acceptable LOS, the westbound approach shall be reconfigured to consist of one dedicated left turn lane, one shared left- through lane and three dedicated right-turn lanes. Improvements to this intersection shall be implemented by Caltrans and Sacramento County. The applicant shall pay its proportionate share of funding of improvements to the agency responsible for improvements, based on a program established by that agency to reduce the impacts to the Hazel Avenue/U.S. 50 Westbound Ramps Intersection.	B Pay SCTDF	CD (E), PW
183.	3A.15-4q	 Eastbound US 50 between Zinfandel Drive and Sunrise Boulevard To ensure that Eastbound US 50 operates at an acceptable LOS between Zinfandel Drive and Sunrise Boulevard, an additional eastbound lane could be constructed. This improvement is not consistent with the Concept Facility in Caltrans State Route 50 Corridor System Management Plan; therefore, it is not likely to be implemented by Caltrans by 2030. Construction of the Capitol South East Connector, including widening White Rock Road and Grant Line Road to six lanes with limited access, could divert some traffic from U.S. 50 and partially mitigate the project's impact. The applicant shall pay its proportionate share of funding of improvements to the agency to reduce the impacts to improvements, based on a program established by that agency to reduce the impacts to Eastbound U.S. 50 between Zinfandel Drive and Surrise Boulevard. 	B Pay SCTDF	CD (E), PW

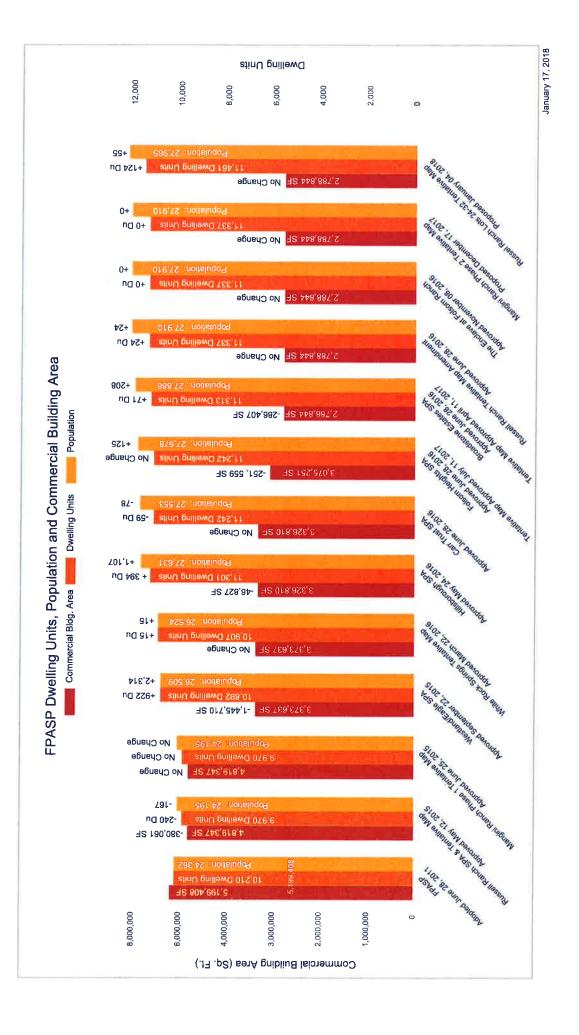
	WEST OF EL D	WEST OF EL DORADO COUNTY LINE, EAST OF PLACERVILLE ROAD, AND NORTH OF WHITE ROCK TOAD SMALL-LOT VESTING TENTATIVE SUBDIVISION MAP	F WHITE RO	CK TOAD
	Mitigation Measure	Condition / Mitigation Measure	When Required	Responsible Department
184.	3A.15-4r	<i>Eastbound US 50 between Rancho Cordova Parkway and Hazel Avenue</i> To ensure that Eastbound US 50 operates at an acceptable LOS between Rancho Cordova Parkway and Hazel Avenue, an additional eastbound lane could be constructed. This improvement is not consistent with the Concept Facility in Caltrans State Route 50 Corridor System Management Plan; therefore, it is not likely to be implemented by Caltrans by 2030.	B Pay SCTDF	CD (E), PW
		Construction of the Capitol South East Connector, including widening White Rock Road and Grant Line Road to six lanes with limited access, could divert some traffic off of U.S. 50 and partially mitigate the project's impact. The applicant shall pay its proportionate share of funding of improvements to the agency responsible for improvements, based on a program established by that agency to reduce the impacts to Eastbound U.S. 50 between Rancho Cordova Parkway and Hazel Avenue.		
185.	3A.15-4s	Eastbound US 50 between Folsom Boulevard and Prairie City Road To ensure that Eastbound US 50 operates at an acceptable LOS between Folsom Boulevard and Prairie City Road, the eastbound auxiliary lane should be converted to a mixed flow lane that extends to and drops at the Oak Avenue Parkway off ramp (see mitigation measure 3A.15-4t). Improvements to this freeway segment must be implemented by Caltrans. This improvement is not consistent with the Concept Facility in Caltrans State Route 50 Corridor System Management Plan; therefore, it is not likely to be implemented by Caltrans by 2030.	B	CD (E), PW
		Construction of the Capitol South East Connector, including widening White Rock Road and Grant Line Road to six lanes with limited access, could divert some traffic off of U.S. 50 and partially mitigate the project's impact.	Pay SCTDF	2
		The applicant shall pay its proportionate share of funding of improvements, as may be determined by a nexus study or other appropriate and reliable mechanism paid for by applicant, to reduce the impacts to Eastbound U.S. 50 between Folsom Boulevard and Prairie City Road.		

		SMALL-LOT VESTING TENTATIVE SUBDIVISION MAP		
	Mitigation Measure	Condition / Mitigation Measure	When Required	Responsible Department
186.		<i>Credit Reimbursement Agreement</i> Prior to the recordation of the first Final Map, the owner/applicant and City shall enter into a credit and reimbursement agreement for constructed improvements that are included in the Folsom Plan Area's Public Facilities Financing Plan.	W	CD (E)
107		ARCHITECTURE/SITE DESIGN REQUIREMENTS		
18/.		Walls/Fences/Gates The final location, design, height, materials, and colors of the walls, fences, and gates shall be subject to review and approval by the Community Development Department to ensure consistency with the Russell Ranch Design Guidelines.	В	CD (P) (E)
188.		<i>Mechanical Equipment Screening</i> All mechanical equipment shall be concealed from view of public streets, neighboring properties and nearby higher buildings where practicable to the satisfaction of the Community Development Department.	m	CD (P) (E)
189.		Bicycle Trail System Modifications The owner/applicant shall incorporate the design and grading for the proposed Class I bike trails and Class II on-street bike lanes into the improvement plans consistent with the Russell Ranch Proposed Trail System Modification Exhibit dated January 26, 2018.	Т	CD (E)
190.		<i>White Rock Road Frontage Improvements</i> The owner/applicant shall construct shoulder improvements along the project's entire frontage of westbound White Rock Road to the satisfaction of the City prior to approval of the Phase 1 Final Map or upon the construction of the future Empire Ranch Road connection to White Rock Road, whichever occurs first. In lieu of constructing the aforementioned interim shoulder improvements, the owner/applicant may enter into a Subdivision Improvement Agreement with the City and post adequate security to the City's satisfaction to ensure construction of the Capital Southeast Connector Project between East Bidwell Street and the El Dorado County line has commenced during the term of the Subdivision Improvement Agreement, then the shoulder improvement events and the security shall be for a minimum period of 10 years. If construction of the Capital Southeast Connector Project between East Bidwell Street and the El Dorado County line has commenced during the term of the Subdivision Improvement Agreement, then the shoulder improvement condition will be deemed satisfied and the security shall be released to the owner/applicant.	W	CD (E)

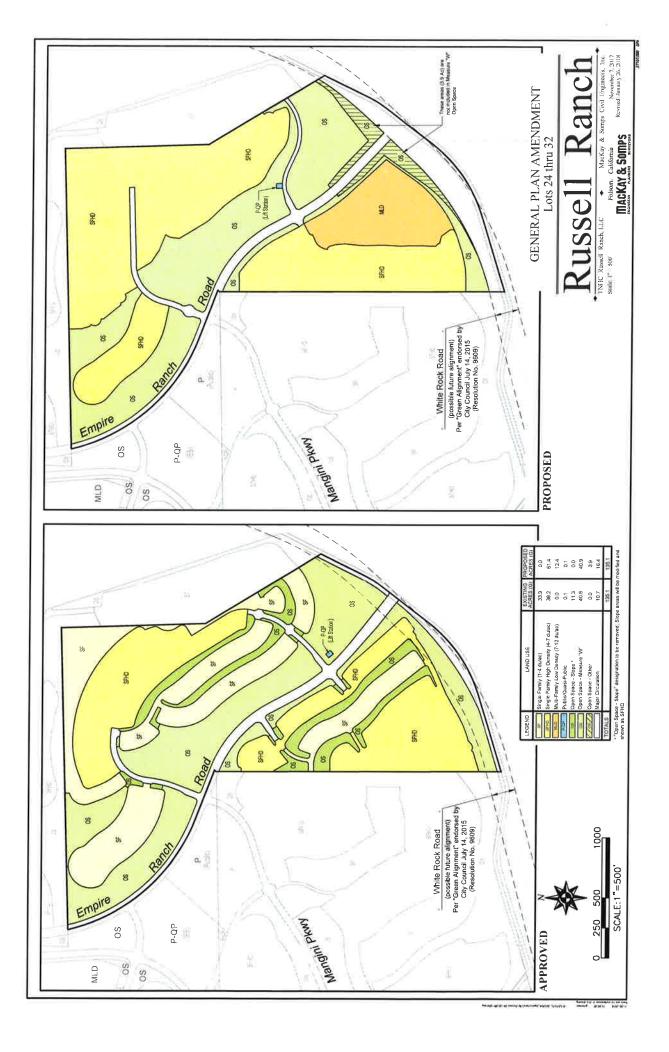
Vicinity Map



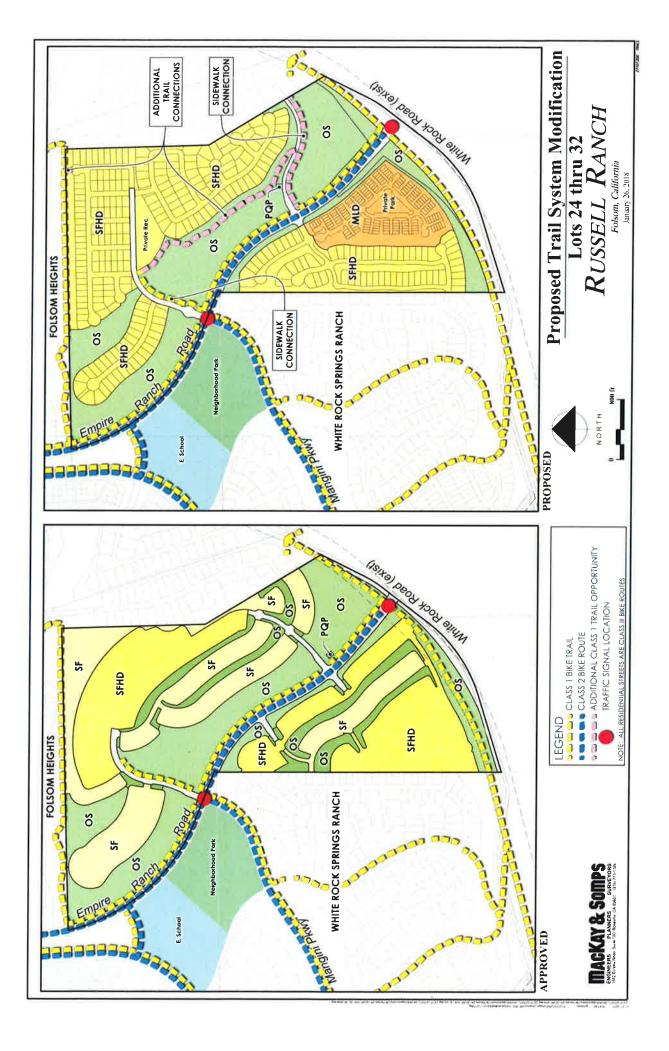
FPASP Development Activity Bar Chart Dated January 17, 2018



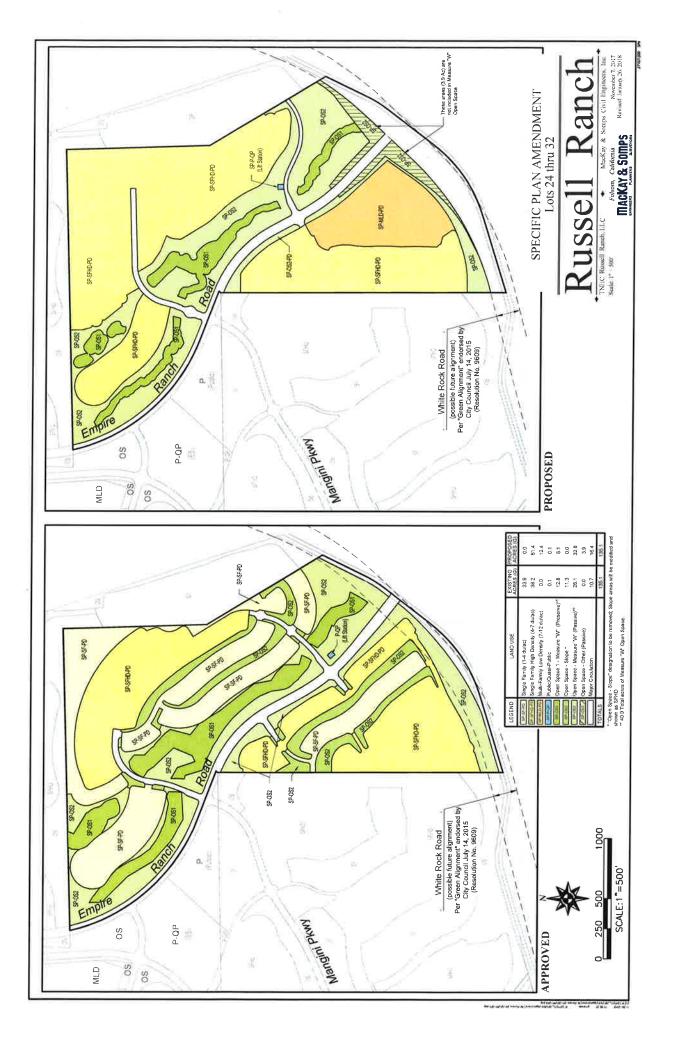
General Plan Amendment Exhibit Dated January 26, 2018



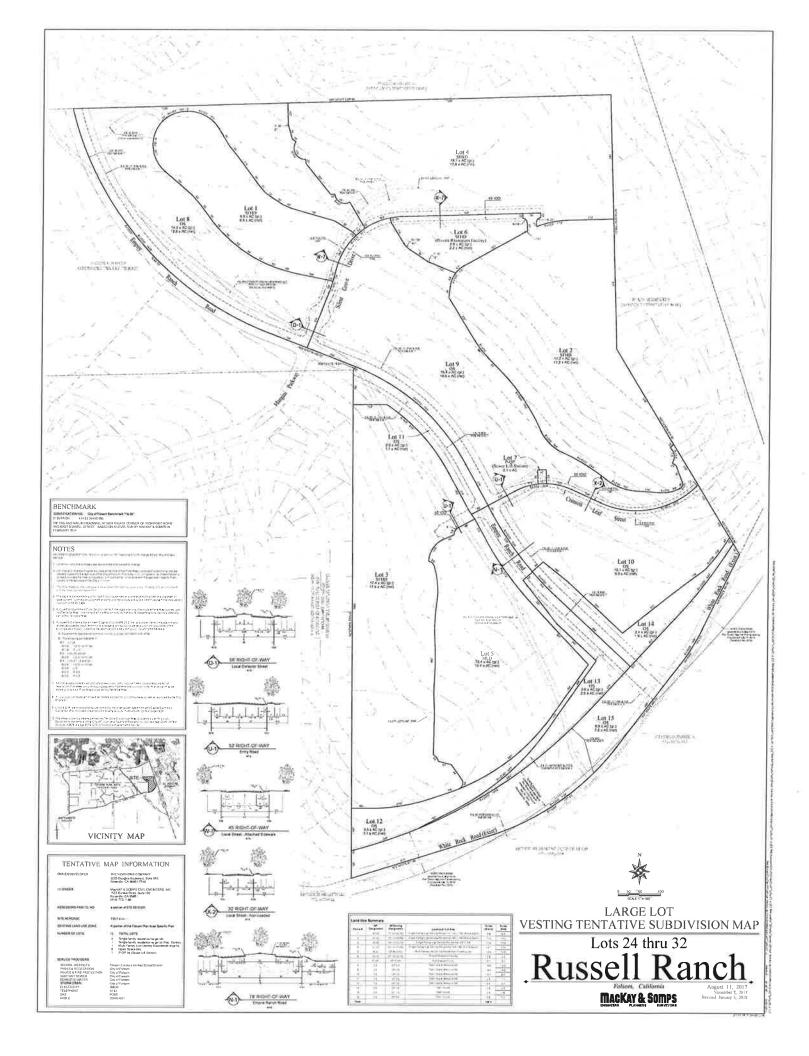
Trail System Modification Exhibit Dated January 26, 2018



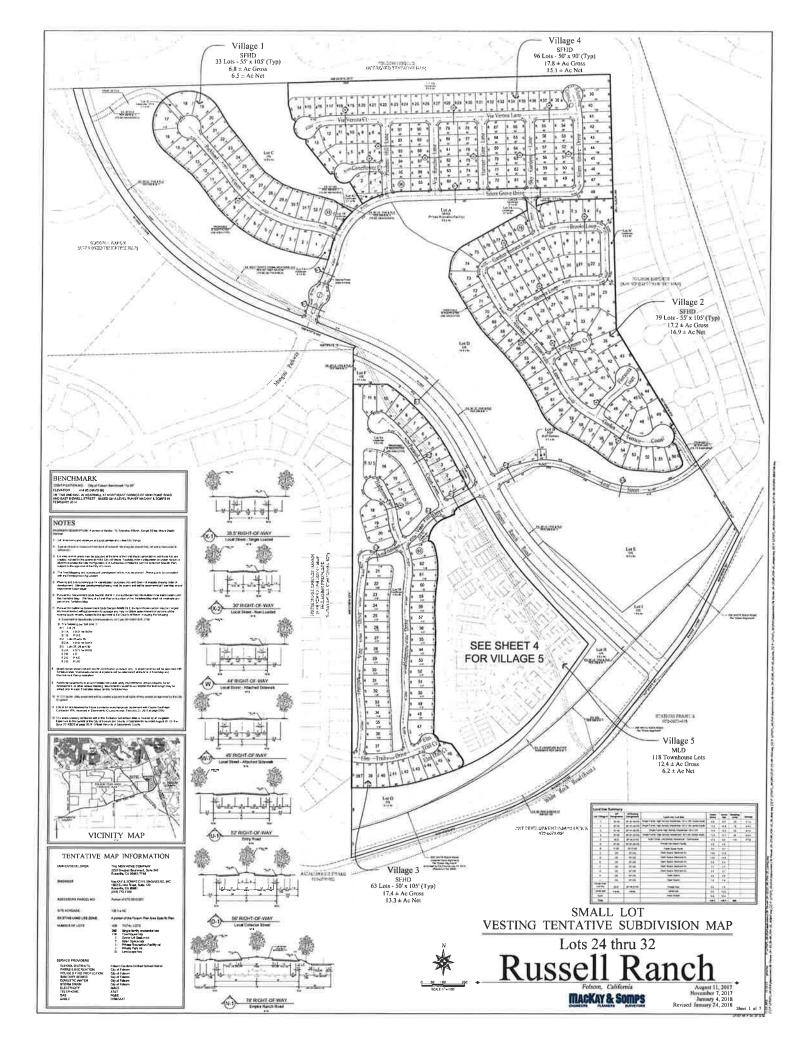
Specific Plan Amendment Exhibit Dated January 26, 2018



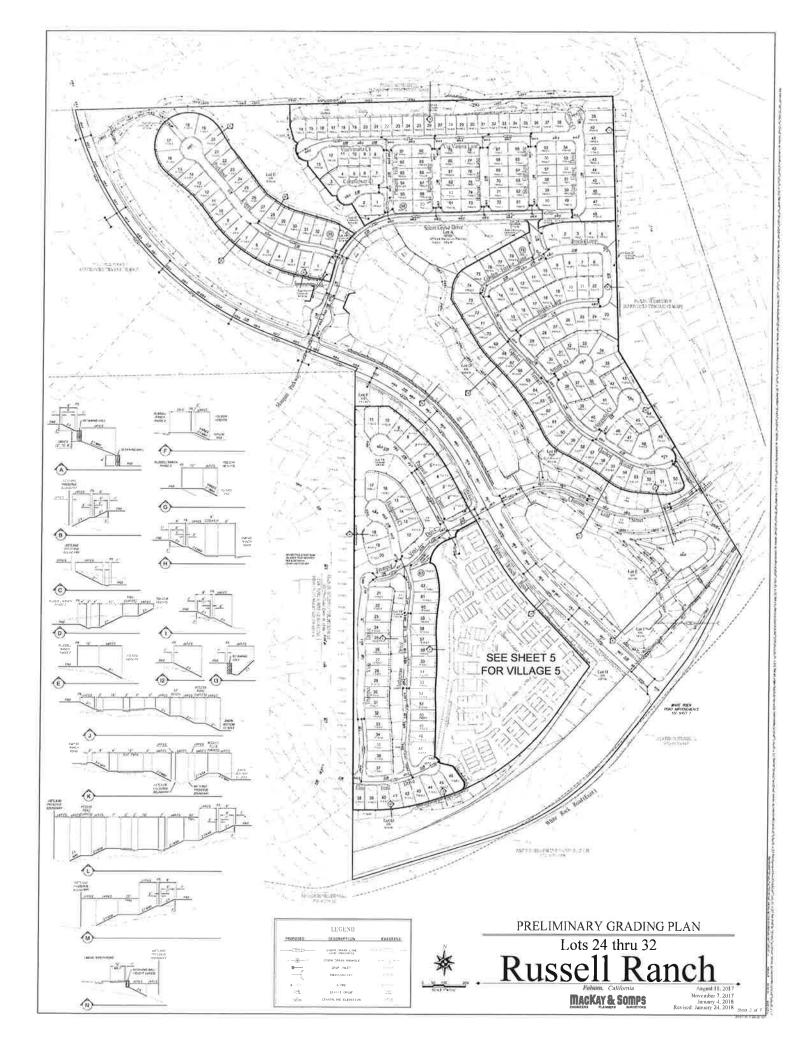
Large-Lot Vesting Tentative Subdivision Map Dated January 4, 2018



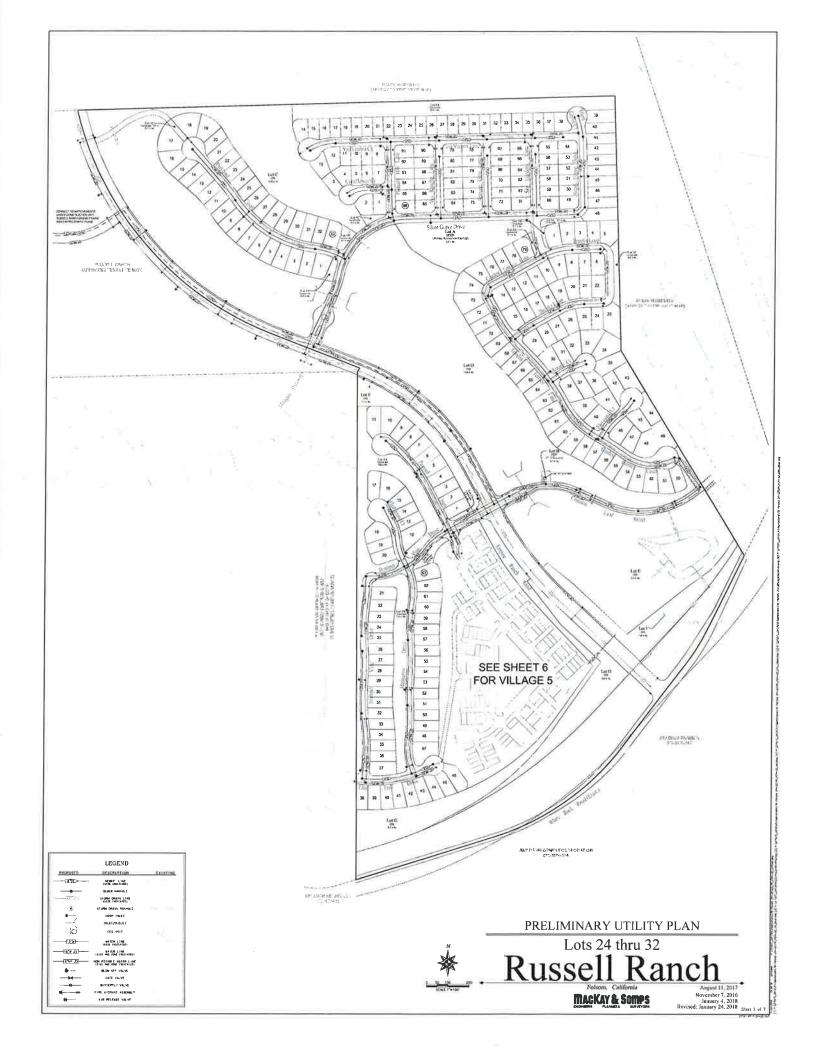
Small-Lot Vesting Tentative Subdivision Map Dated January 24, 2018



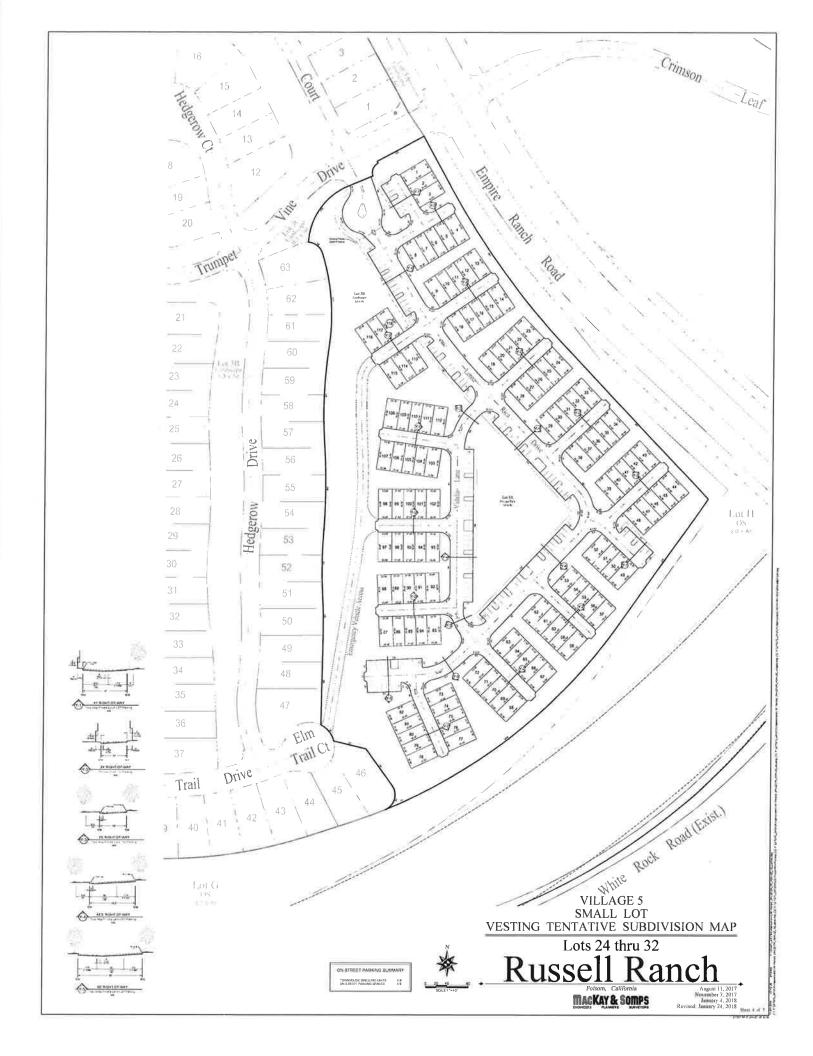
Preliminary Grading Plan, dated January 24, 2018



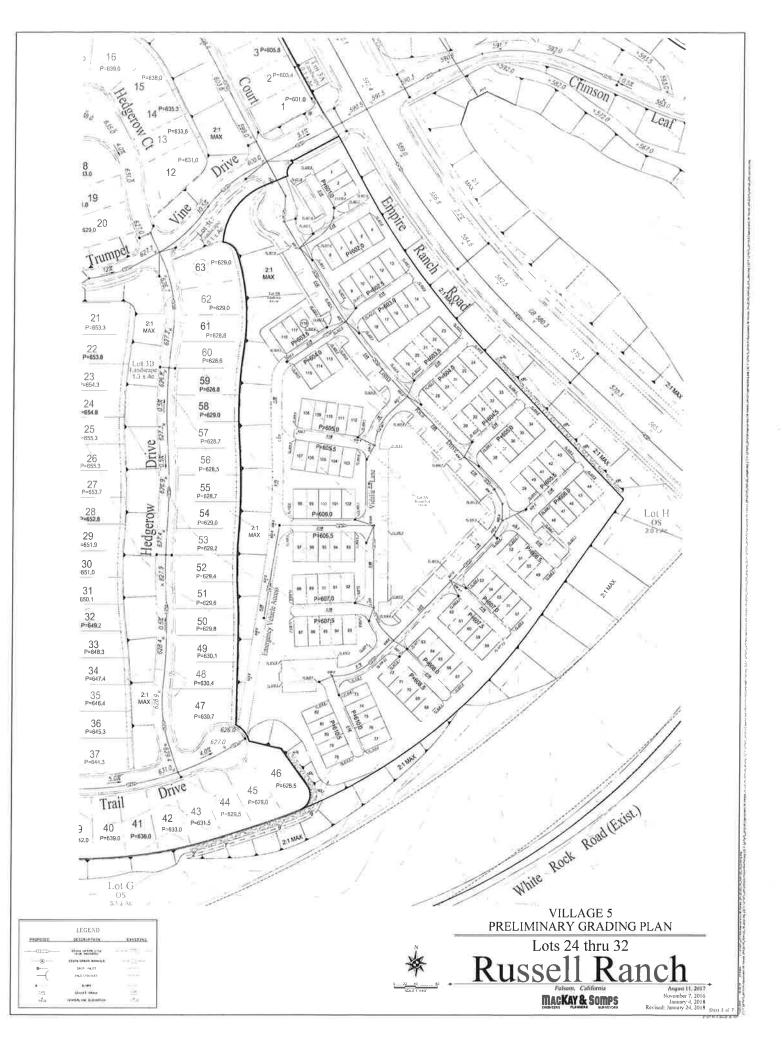
Preliminary Utility Plan dated January 24, 2018



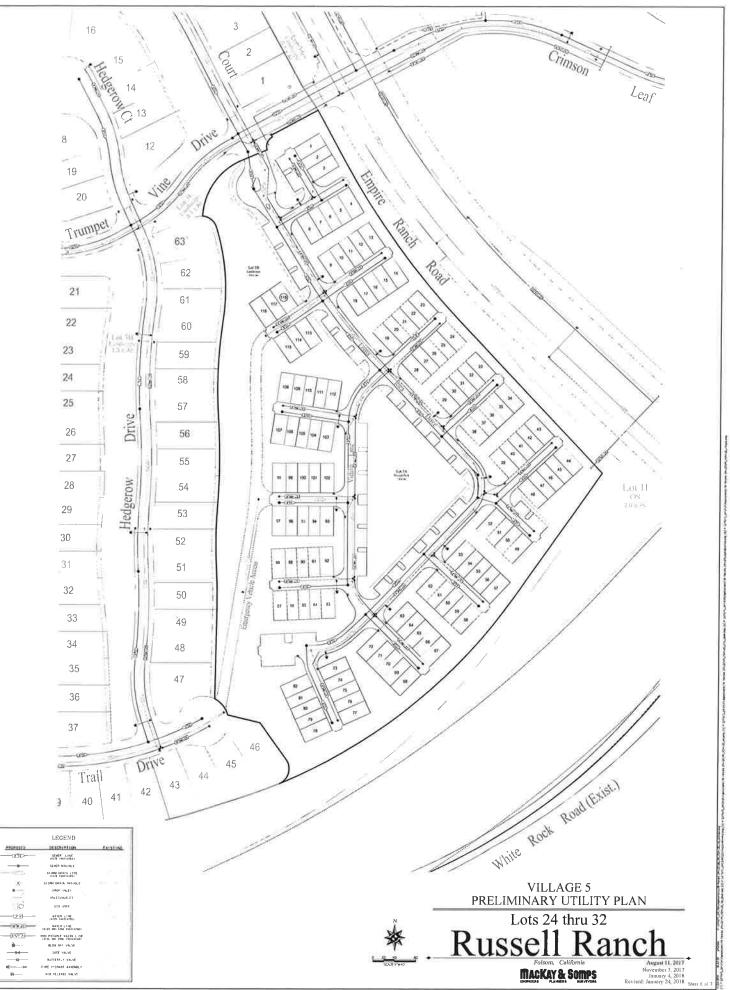
Village 5 Small-Lot Vesting Tentative Subdivision Map, dated January 24, 2018



Village 5 Preliminary Grading Plan Dated January 24, 2018

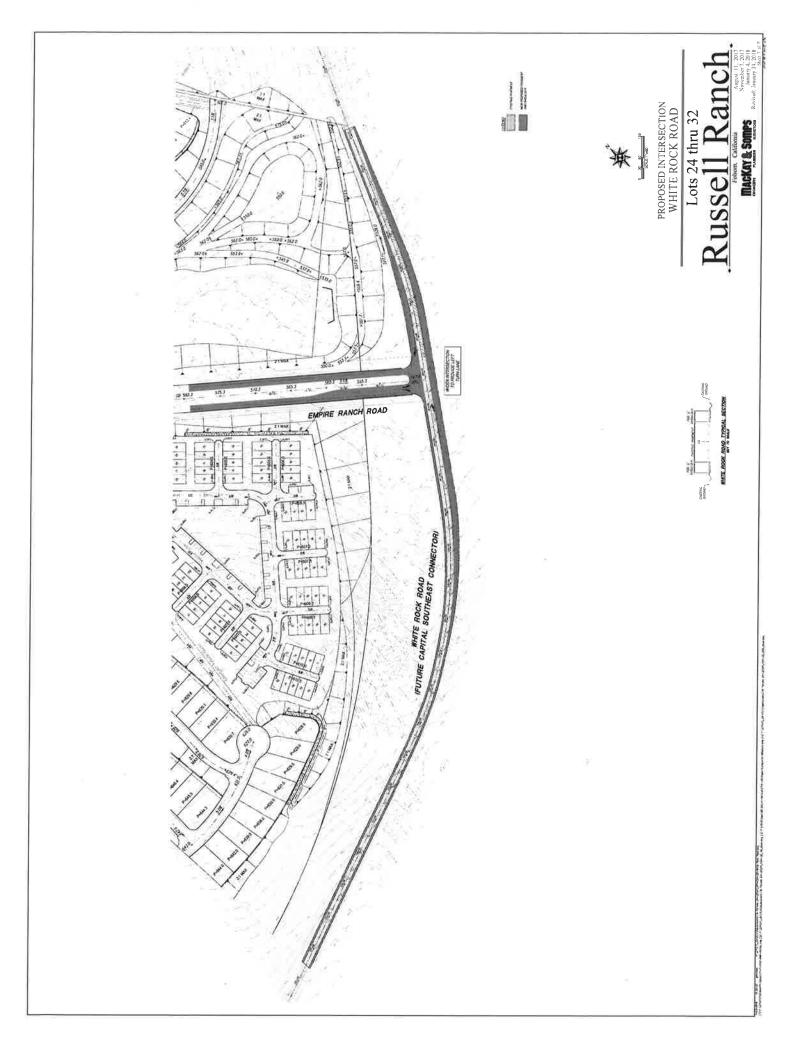


Village 5 Preliminary Utility Plan Dated January 24, 2018



2(0)

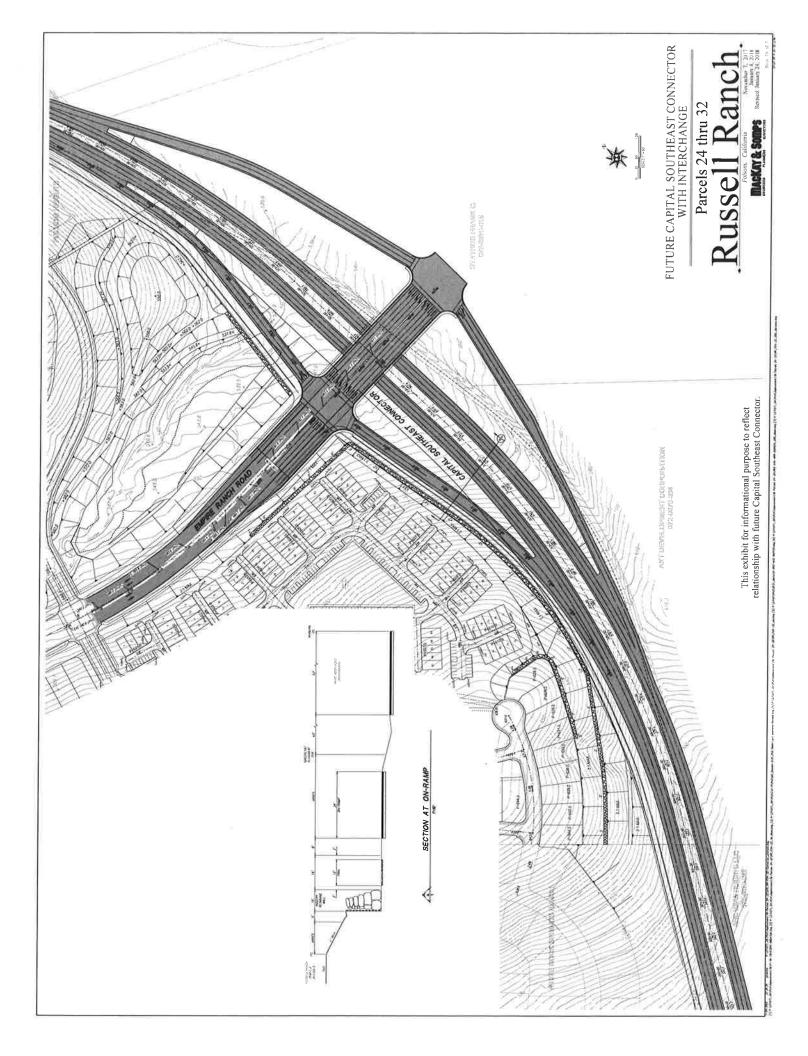
Initial Design for Empire Ranch Road/White Rock Road Interchange, dated January 24, 2018



Phase 1 of the Capital Southeast Connector Dated January 24, 2018

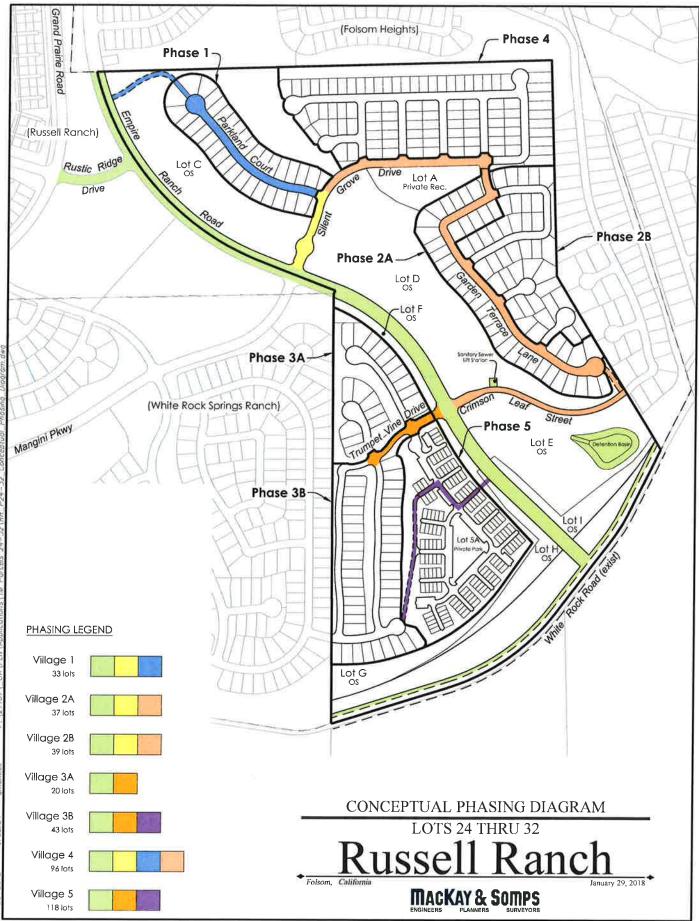


White Rock Road (Future Capital Southeast Connector), dated January 24, 2018

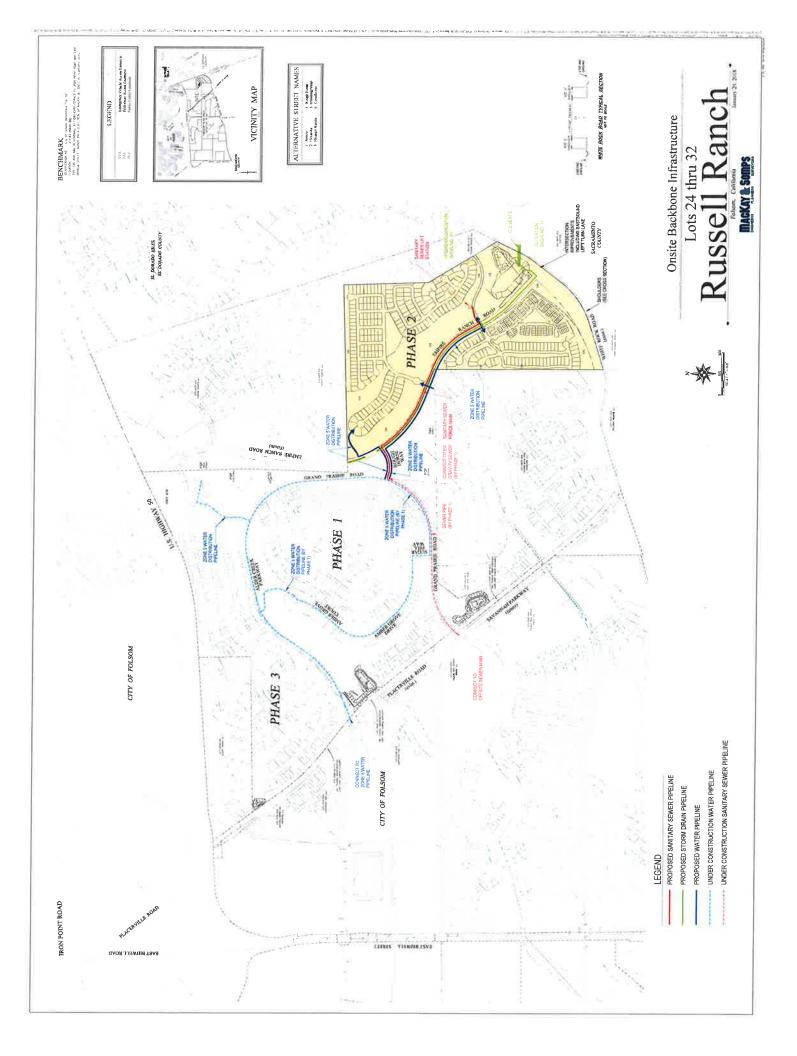


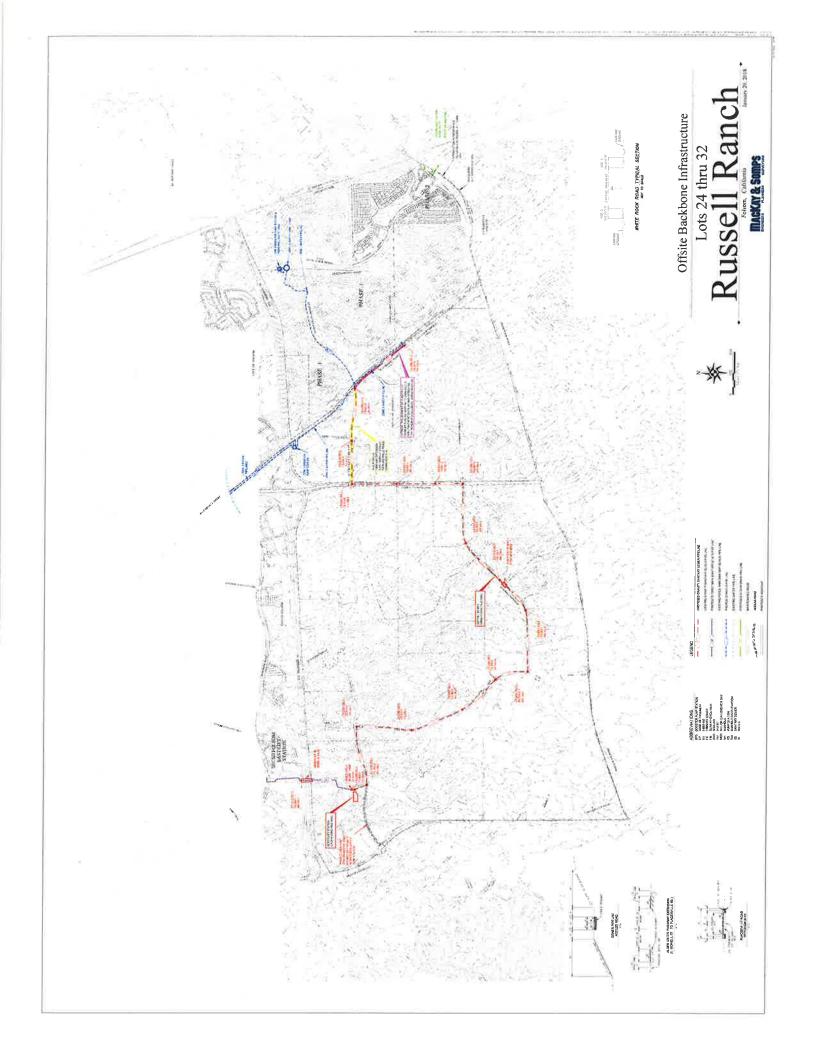
Conceptual Phasing Plan, dated January 24, 2018

Ê.



On-Site and Off-Site Infrastructure Phasing Plan Dated January 29, 2018





27107.PH2 January 29, 2018

Russell Ranch Phase 2 Lots 24-32

Infrastructure Phasing Summary

The infrastructure to serve any portion of Russell Ranch Phase 2 (Lots 24-32) consists of much of the infrastructure under construction to serve Phase 1. The necessary offsite improvements include:

OFFSITE IMPROVEMENTS

<u>SEWER</u>

Alder Creek Parkway (formerly Easton Valley Parkway) Sewer Lift Station and Force main crossing Hwy 50

Outfall sewer from the Lift Station to E. Bidwell Street, north along E. Bidwell Street and east along Alder Creek Parkway and Placerville Road to Grand Prairie Road

Sewer in Grand Prairie Road from Placerville Road to Rough Horse Way

WATER

- Water pipelines from Iron Point Road southerly and under Hwy 50 to the Water Booster Pump Station site
- Zone 4/5 Water Booster Pump Station
- Zone 5 water transmission pipeline from the Booster Pump Station southerly along Placerville Road to Alder Creek Parkway and then easterly to the Zone 5/6 Water Storage Tank

Zone 5 water pipeline in Placerville Road to Grand Prairie Road

- Zone 5 water distribution pipeline from the Water Tank along Grand Prairie Road to the intersection with Sugar Hill Way
- Zone 5 water distribution pipeline along Sugar Hill Way and Amber Grove Drive and Court to Alder Creek Parkway

ROADWAYS

- Alder Creek Parkway (two lanes with median) between E. Bidwell Street and Placerville Road (construction complete)
- Placerville Road two lane reconstruction between Grand Prairie Road and Alder Creek Parkway (construction complete)
- Grand Prairie Road (two lanes with median) between Placerville Road and Rough Horse Way

The ONSITE IMPROVEMENTS required for <u>any phase</u> of Russell Ranch Lots 24-34 are listed below:

SEWER

Sewer Lift Station located on Crimson Leaf Street east of Empire Ranch Road Sewer Force main from the Lift Station to Grand Prairie Road

WATER

Two Zone 5 water distribution pipelines in Rough Horse Way to Empire Ranch Road.

Northerly pipeline extends from the Zone 5/6 Water Storage Tank southerly along Grand Prairie Road to Rough Horse Way, easterly to Empire Ranch Road then northerly to Park Land Court through the EVA

Southerly Zone 5 water distribution pipeline extends from Grand Prairie Road at Sugar Hill Way to Rough Horse Way, then easterly to Empire Ranch Road and extends southerly in Empire Ranch Road to Crimson Leaf Street

STORM DRAINAGE

Detention Basin 11 and Water Quality/Hydromodification Basin 27 Storm Drain main in Empire Ranch Road to Detention Basin 11

ROADWAYS

Rough Horse Way two lanes from Grand Prairie Road to Empire Ranch Road

Empire Ranch Road two outside lanes and median from the northerly boundary to White Rock Road

Intersection improvement at Empire Ranch Road and White Rock Road including a left turn lane on White Rock Road with appropriate tapers

Shoulders on White Rock Road across the project frontage

ADDITIONAL IMPROVEMENTS by Phase

Phase 1: Construct Silent Grove Lane to Park Land Court Construct EVA to Empire Ranch Road

Q:\Contracts\Sacramento\27107\27107.PH2 and Change Orders (RRLAN-047)\27107.PH2 RR Phase 2 Infrastructure Phasing 20180129.docx

Phase 2A & B:

Construct Silent Grove Lane, Garden Terrace Lane and Crimson Leaf Lane Construct EVA from Garden Terrace Land to Crimson Leaf Lane

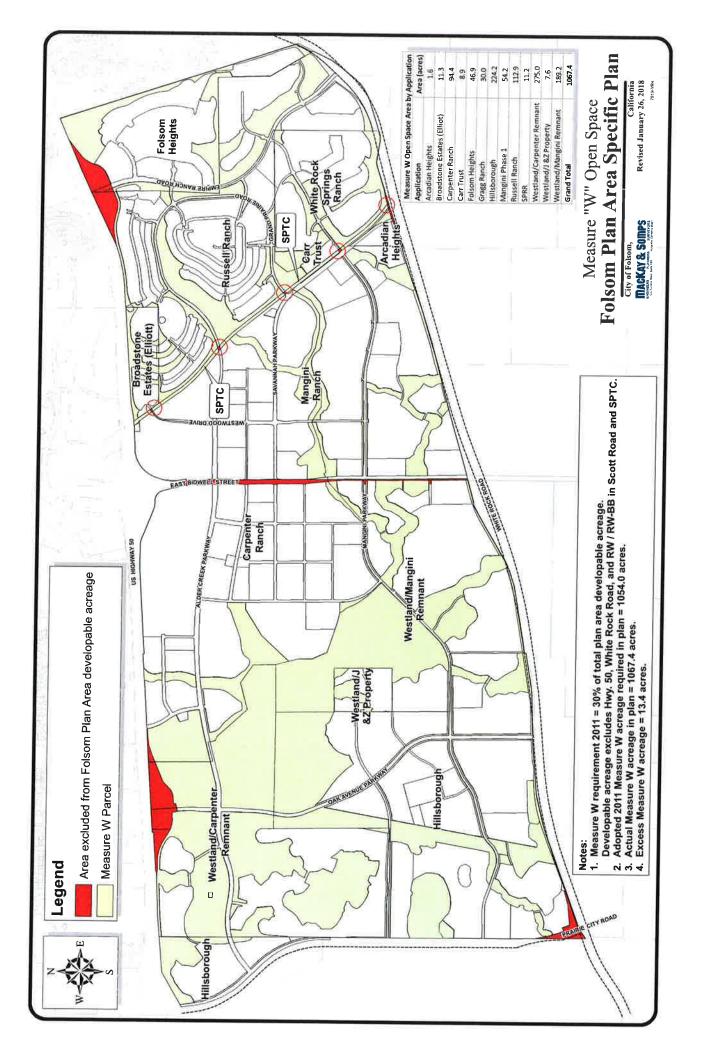
Phase 3A: Construct Trumpet Vine Drive

- Phase 3B: Construct Trumpet Vine Drive and an EVA through Phase 5 (MLD product) Empire Ranch Road
- Phase 4: Construct Silent Grove Lane, Garden Terrace Land and Crimson Leaf Street Construct EVA from Garden Terrace Land to Crimson Leaf Lane

Phase 5 (MLD product): Construct Trumpet Vine Drive to entry roadway Construct temporary EVA to Empire Ranch Road if Phase 3B has not been built

Note: Additional Improvements by Phase consist of two lane roadways and associated utilities.


Measure W Open Space Exhibit Dated January 26, 2018





Russell Ranch Design Guidelines Addendum Dated December 2017

÷,



PLANNED DEVELOPMENT DESIGN GUIDELINES

RUSSELL RANCH and broadstone estates at russell ranch



PLANNED DEVELOPMENT DESIGN GUIDELINES

DRAFT December 2017







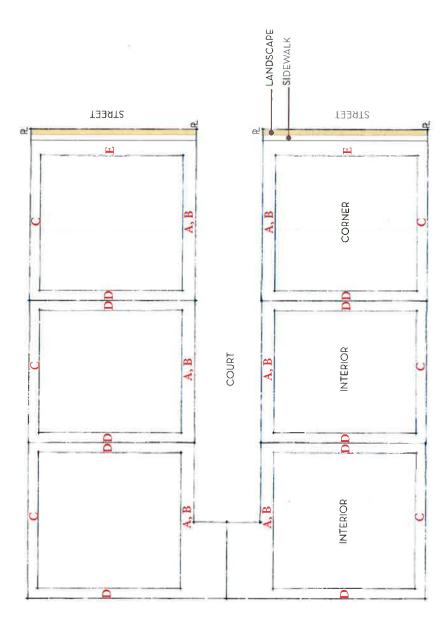


APPENDIX B: 0AK WOODLAND PLANT COMMUNITY 95 APPENDIX C: 0AK SAVANNAH PLANT COMMUNITY 101	THE LALIFURNIA WINE CUUNIKY
APPENDIX A: RIPARIAN PLANT COMMUNITY 89	4.4 ARCHITECTURAL GUIDELINES
appendices a, b & c	lotes we want to the second
60' X 105' LOTS	
5.3 DEVELOPMENT STANDARDS	4.3.1 The Court Homes
5.2.2 Garages	4.3 DEVELOPMENT STANDARDS.
5.2.1 INTRODUCTION	4.2.4 Garages
5.2 ARCHITECTURE	4.2.3 Reciprocal Use Easements
5.1 INTRODUCTION.	4.2.1 Diversity of Streetscape 43 4.2.2 Four-Sided Architecture
CHAPTER 5: BROADSTONE ESTATES	4.2 DESIGN PRINCIPLES 43
4.8 THE SCHOOL	4.1 INTRODUCTION.
4.7 THE RECREATION CENTER 7	CHAPTER 4: ARCHITECTURE43
4.6 THE TOWNHOMES	3.3.2.4 Respites
4.5 ACTIVE ADULT 7	3.3.2.3 The Pocket Park
THE CALIFORNIA VILLA.	3.3.2.2 Recreation Center 40
THE CALIFORNIA CRAFTSMAN 73	
THE SPANISH COLONIAL REVIVAL 7	3.3 FAKKS AND UPEN SPACE
THE CALIFORNIA PRAIRIE	
THE TRANSITIONAL BUNGALOW.	Emergency & Service Vehicle Access
THE CALIFORNIA COTTAGE.	Open Space Trails
THE SPANISH ECLECTIC.	Local Street Walks

4.3 DEVELOPMENT STANDARDS

49

4.3.1 The Court Homes

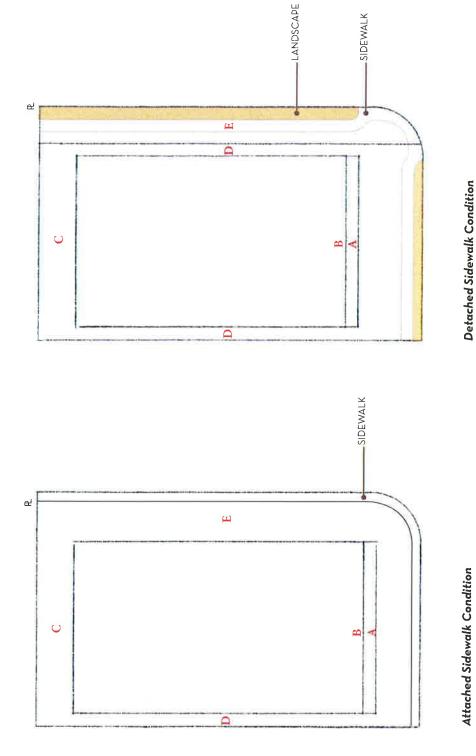


DESCRIPTION	Court SFD	CATEGORY	MLD
Minimum lot area:	2,150 Square Feet	A. Minimum front setback at court (to living or covered outdoor space):	4'
Minimum lot width:	43'	B. Minimum garage setback:	4'
Minimum lot depth:	50'	C. Minimum rear setback:	3,
Maximum lot coverage (single story / 2-story): ¹	%09 / %09	D. Minimum interior side setback:	Ñ
Maximum height (single story / 2-story):	28' / 35'	E. Minimum street side setback:	ŝ
Minimum parking requirement:	2 covered spaces/unit 8	2 covered spaces/unit & O.8 uncovered guest spaces/unit	

Note: Setbacks are measured from property line (P.).

CHAPTER 4: ARCHITECTURE

4.3.2 Single Family High Density (SFHD)




Attached Sidewalk Condition

DESCRIPTION:	SFD traditional lot CATEGORY:	CATEGORY:	SFHD
Minimum lot area:	4,500 Square Feet	A. Minimum front setback to living space or covered outdoor space (attached sidewalk/detached sidewalk); ²	12.5'/24.5'
Minimum lot width:	50'	B. Minimum garage setback (attached sidewalk/detached sidewalk); ²	18'/30'
Minimum lot depth:	,06	C. Minimum rear setback: ^{2,3}	15'
Maximum lot coverage: ^{1,5}	50%	D. Minimum interior side setback: ²	Ω
Maximum height (single story / 2-story):	28' / 35'	E. Minimum street side setback: ^{2,4}	10,
Noto. Cotheradie and managed from and the design of the	(m)		

Note: Setbacks are measured from property line (P.).

19

4.3.3 Townhomes (MLD)



Note: Setbacks are measured from property line (Æ).

CHAPTER 4: ARCHITECTURE

STREET

щ

CORNER

INTERIOR

INTERIOR

INTERIOR

INTERIOR

പ്

PASEO

23

പ

LANDSCAPE
 SIDEWALK

0

BC

B

B

BC

BC

ALLEY

പ

00

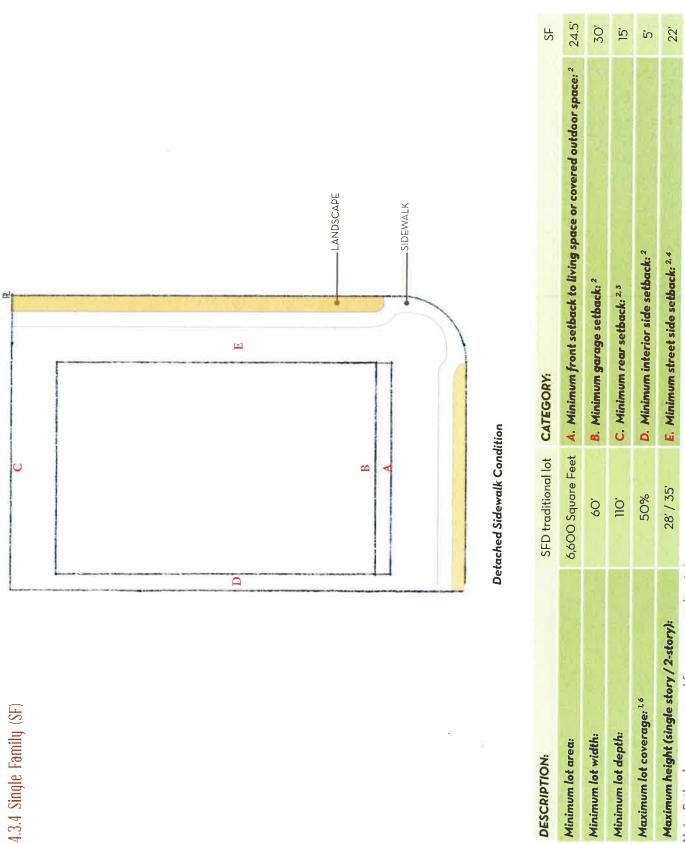
h

2

40

STREET

(**1**1)



55

Note: Setbacks are measured from property line (P.).

4.3.5 Development Standards Footnotes

99

- I. MLD lot coverage shall be calculated as the percentage of lot area covered by the roof, including covered porches and patios. SFHD and SF lot coverage shall be calculated as the percentage of lot area covered by the roof, including covered porches but excluding outdoor covered unconditioned spaces (i.e., patios) and guest house/pool house/casita (i.e., detached habitable structure with only sleeping, living, and bathroom).
- 2. Accessory structures shall be consistent with the FDASP standards of 5' side yard (interior lot lines) and 5' rear yard setbacks, notwithstanding provision 3a below.
- 3. Minimum rear setback (view lots)
- Over lots, as identified in Figure 4.3, shall have a rear yard setback measured from the top of slope of the lot (as opposed to the downslope property line).
- D. A View Lot Easement shall be recorded over the sloping portion of the lot (from the hinge point to the rear property line, see page 25, Rear Yard View Fencing section).
- C. The easement area landscape shall conform to the slope area landscape treatments described in Chapter 3.
- Monitoring and compliance with slope area requirements shall be the responsibility of Russell Ranch Homeowners Association. Any violations observed by the City of Folsom shall be referred to the Russell Ranch Homeowners Association.

- 4. Street side setback shall be 5' (measured from back of sidewalk) when adjacent to an open space lot 5' or greater in width.
- 6. A 5% lot coverage bonus for 3-sided outdoor covered unconditioned spaces (except with fireplace option, then 2-sided permitted) and/or guest house/pool house/casita (i.e., detached habitable structure with only sleeping, living and bathroom) shall be granted. In no case shall the total lot coverage exceed 55%.
- A 10% lot coverage bonus for 3-sided outdoor covered unconditioned spaces (except with fireplace option , then 2-sided permitted) and/ or guest house/pool house/casita (i.e., detached habitable structure with only sleeping, living and bathroom) shall be granted. In no case shall the total lot coverage exceed 60%.
- 7. For SF and SFHD lots, front yard setbacks shall be measured from property lines. Property lines shall be located as depicted in Figure 4.3. The Public Utility Easement (PUE) shall be located coterminous with the front property line and extend into the lots as shown in yellow on Figure 4.3.




Figure 4.3: SF and SFHD PUE Location

4.5 ACTIVE ADULT

Russell Ranch will feature an active adult neighborhood within the community for residents seeking a living experience designed specifically for residents 55 and better. The active adult neighborhood will feature a private, gated entrance, its own private clubhouse amenity and will share access to the Russell Ranch trail system.

The Active Adult neighborhood will comply with the SFHDguidelines set forth in the Architecture section of this document.

4.6 THE TOWNHOMES

The Townhomes provide an opportunity to create an eclectic urban micro-neighborhood environment within Russell Ranch and there are certain defining elements that the Townhomes must exhibit. When designing townhomes, which are typically distinguished as being narrow in nature, the quantity, scale, and placement of architectural detail must be judicious to not overwhelm the scale of the building.

- The architectural style must be selected from the permitted architectural styles described in this chapter.
- To avoid dominant unbroken planes and create shadow lines, TheTownhomes must provide vertical articulation at the front elevation.
- Varied setbacks for different portions of the home, such as garages, second floors, balconies, etc., are encouraged.
- Massing of forms must be established using the fundamental characteristics of the selected architectural style.

 Contemporary interpretations of the architectural styles permitted for The Townhomes are encouraged through the use of eclectic materials, such as metals (must be anti-reflective) and variations on traditional siding, asymmetrical roof pitches, and playful massing and use of color.

LL



Townhome Concept Imagery

4.7 THE RECREATION CENTER

Russell Ranch will feature two recreation centers: one for the multigenerational portion of the neighborhood and one for the active adult portion of the neighborhood. The recreation centers will provide an opportunity for residents of the neighborhood to gather and enjoy a beautiful indoor-outdoor environment. The Recreation Centers will feature architecture that blends historic with contemporary to create a truly iconic neighborhood building that residents and visitors alike will admire. The design intent is to convey the impression of an historic structure with a contemporary addition.

The following defining characteristics are intended as a kit of parts and set of rules to influence the design of the Recreation Centers. A combination of these elements should be used to inform the design of the building (all of the elements are not required).

 Casual, asymmetrical form with a combination of gable and shed roof forms.

Amendment No. 2 to the First Amended and Restated Development Agreement

FOR THE BENEFIT OF THE CITY OF FOLSOM PURSUANT TO GOVERNMENT CODE §6103

RECORDING REQUESTED BY CITY CLERK

WHEN RECORDED MAIL TO:

City Clerk City of Folsom 50 Natoma Street Folsom, CA 95630

(SPACE ABOVE THIS LINE RESERVED FOR RECORDER'S USE)

AMENDMENT NO. 2 TO

FIRST AMENDED AND RESTATED TIER 1 DEVELOPMENT AGREEMENT

BY AND BETWEEN THE CITY OF FOLSOM AND

TNHC RUSSELL RANCH LLC

RELATIVE TO LOTS 24-32 OF THE RUSSELL RANCH PROJECT AND

SECTION 2.2 PERTAINING TO THE ENTIRE RUSSELL RANCH PROJECT

AMENDMENT NO. 2 TO FIRST AMENDED AND RESTATED TIER 1 DEVELOPMENT AGREEMENT RELATIVE TO LOTS 24-32 OF THE RUSSELL RANCH PROJECT AND SECTION 2.2 PERTAINING TO THE ENTIRE RUSSELL RANCH PROJECT

This Amendment No. 2 to First Amended and Restated Tier 1 Development Agreement ("Amendment No. 2") is entered into this _____day of _____, 2018, by and between the City of Folsom ("City") and TNHC Russell Ranch LLC ("Landowner"), pursuant to the authority of Sections 65864 through 65869.5 of the Government Code of California. All capitalized terms used herein and not otherwise defined herein shall mean and refer to those terms as defined in Section 1.3 of the First Amended and Restated Tier 1 Development Agreement described below and between the parties hereto, or Section 1.3 of Amendment No. 1 to First Amended and Restated Tier 1 Development Agreement described below and between the parties hereto, below and between the parties hereto.

RECITALS

Α. Tier 1 Development Agreement, First Amended and Restated Tier 1 Development Agreement, and Amendment No. 1 to First Amended and Restated Tier 1 Development Agreement. The City and Landowner previously entered three development agreements related to the Property: (1) a Tier 1 Development Agreement By and Between the City of Folsom and Michele M. Carr and Melissa A. Barron, Et. Al., Relative to the Folsom South Specific Plan, dated August 2, 2011, and recorded on August 3, 2011 in the Official Records of the County Recorder of Sacramento County in Book 20110803, Page 0422 (the "Tier 1 Development Agreement"); (2) a First Amended and Restated Tier 1 Development Agreement By and Between the City of Folsom and TNHC Russell Ranch LLC Relative to the Folsom South Specific Plan (recorded on July 15, 2014, in the Official Records of the County Recorder of Sacramento County in Book 20140715 on Page 0405 (the "Restated Agreement"), and (3) Amendment No. 1 to Amended and Restated Tier 1 Development Agreement Relative to the Russell Ranch Project (recorded on July 10, 2015, in the Official Records of the County Recorder of Sacramento County in Book 20150710 on Page 10642 ("Amendment No. 1").

B. <u>Property</u>. The Tier 1 Development Agreement, the Restated Agreement, and Amendment No. 1 each pertained to the Property identified as the "Russell Ranch Project," as further described in Exhibit A-1 of Amendment No. 1 and depicted in Exhibit A-2 of Amendment No. 1. As used herein, the term "Property" shall have the same meaning and scope as defined in Amendment No. 1 (<u>i.e.</u>, the entire Russell Ranch Project). The subject of the Tier 1 Development Agreement, the Restated Agreement and Amendment No. 1 was and is the Development of the Property.

C. <u>Limited Scope of Amendment No. 2</u>. The portion of the Property subject to Amendment No. 2 is identified on **Exhibit A-3**, consists of Lots 24-32 of the Large Lot Final Map for Russell Ranch (recorded on September 21, 2017, in the Official Records

of the County Recorder of Sacramento County in Book 398 of Maps at Page 1, Document No. 201709210431, and is referenced herein as "Lots 24-32 of the Property," or as "Lots 24-32"). Landowner owns Lots 24-32 of the Property, and represents that all persons holding legal or equitable interests in Lots 24-32 shall be bound by the Restated Agreement, as amended by Amendment No. 1, and now by this Amendment No. 2. City and Landowner further intend to re-confirm and update Section 2.2 ("Vested Rights") of Amendment No. 1 as related to all portions of the Property, including the 2016 Entitlements and the entitlements related to Lots 24-32 of the Property.

Approved Entitlements. D. The City completed a Russell Ranch Project Environmental Impact Report (the "Project EIR") to review the potential impacts of the Project. Following consideration of the environmental impacts, the City Council adopted findings of fact and a statement of overriding considerations, and certified the Project EIR by Resolution No. 9564 on May 12, 2015. The City Council thereafter amended provisions of the General Plan and Specific Plan by Resolution No. 9565 and Resolution No. 9566 on May 12, 2015, and approved Subsequent Entitlements (as defined by Recital E of Amendment No. 1, and also referred to herein as the "2015 Entitlements") by Resolution No. 9567 on May 12, 2015. On June 28, 2016, by Resolution No. 9783, the City Council approved Amended Vesting Large Lot and Small Lot Tentative Subdivision Maps (referenced herein as the "2016 Entitlements"). The City Council found and determined that the 2016 Entitlements did not require additional environmental review. and were within the scope of Amendment No. 1. The amendments approved in the 2016 Entitlements are attached hereto as Exhibit B-2.

Ε. Purpose of Amendment No. 2. Landowner is processing an amendment to the land use plan for Lots 24-32, which requires (1) amendments to the Large Lot and Small Lot Vesting Tentative Subdivision Maps, (2) General Plan Amendment ("GPA"), (3) Specific Plan Amendment ("SPA"), and (4) amendments to Design Guidelines(collectively the "Lot 24-32 Amendments"). The City and Landowner intend to include the Lot 24-32 Amendments identified herein, including the conditions of approval related thereto and as approved by the City, within the scope and the definition of Entitlements and Subsequent Entitlements as provided for in the Restated Agreement and Amendment No. 1. The City and Landowner further intend to amend certain other provisions as stated herein with respect to the terms of the Restated Agreement and Amendment No. 1 as applicable to Lots 24-32. City and Landowner further intend to clarify certain provisions related to identification of sites for a corporation yard and high school/middle school, as provided for in Sections 2.2.3.4 and 2.5.3B of the Restated Development Agreement, and additional provisions related to development of the Lots 24-32. Finally, Landowner and City intend to confirm and update provisions in Section 2.2 of Amendment No. 1 specifying the scope of vested rights as specified herein by attaching all approved maps depicting the Specific Plan as approved by the 2016 Entitlements and the Entitlements for Lots 24-32, and also to update the term of the vesting tentative subdivision large and small lot maps and accompanying conditions of approval.

F. <u>Hearings</u>. On January _, 2018, the City Planning Commission, designated as the planning agency for purposes of development agreement review pursuant to

Government Code Section 65867, in a duly noticed and conducted public hearing, considered this Amendment No. 2 and recommended that the City Council approve this Amendment No. 2 to the Restated Development Agreement.

G. <u>Environmental Review</u>. On January ____, 2018, by Resolution [], the City Council approved an Addendum to the Project EIR in connection with its approval of the Lot 24-32 Amendments (the "Addendum") for development of Lots 24-32 of the Property consistent therewith (the "Project"). Technical Studies prepared in support of the Addendum identified mitigation measures to reduce environmental impacts which have been incorporated into the Project and in the terms and conditions of the approved SPA, as modified, as reflected by the findings adopted by the City Council concurrently with its approval of the Addendum for the SPA.

H. <u>No New Impacts Associated with Approval of Amendment</u>. The City Council has determined that the adoption of this Amendment No. 2 involves no new impacts not considered in the FPASP EIR/IES, Backbone Infrastructure IS/MND, the Project EIR and Addendum; therefore, no further environmental documents relating to the adoption of this Amendment No. 2 are required.

I. <u>Consistency with General Plan and Specific Plan</u>. Having duly examined and considered this Amendment No. 2, the City finds and declares that this Amendment No. 2 is consistent with the General Plan and the Specific Plan, as amended.

NOW, THEREFORE, the parties hereto, in consideration of the mutual covenants, promises, and agreements herein contained, and for other good and valuable consideration, the receipt and sufficiency of which is hereby acknowledged and agreed, the parties hereto do hereby agree to amend the Restated Agreement and Amendment No. 1 as applied to Lots 24-32 of the Property as follows:

1. <u>Amendments to Existing Sections of Amendment No. 1 to Restated</u> <u>Development Agreement</u>. The definition of "Subsequent Entitlements" in Recital E of Amendment No. 1 and in Section 1.3 Definitions ("Subsequent Entitlements"), the Property Description and Binding Covenants provisions in Section 1.2, the provisions related to affordable housing in Section 1.7, provisions related to consistency of amendments to the ARDA with other applicable developments in Section 1.8, the application of vested rights in Section 2.2, the provisions regarding the Corporation Yard in Sections 2.2.3.4 and 2.2.3.4.1, and Sections 2.5.3, 3.5, 3.6, and 3.7.1 are hereby amended as follows:

a. Recital E and Section 1.3 Definitions ("Subsequent Entitlements") – **Subsequent Entitlements**. The term "Subsequent Entitlements" set forth in Recital E and also in Section 1.3 Definitions ("Subsequent Entitlements") of Amendment No. 1 is hereby revised to add the following with respect to Lots 24-32 of the Property:

- (1)-(6) [No Amendments]
 - 7. the General Plan and Specific Plan, as amended by the GPA

and SPA approved by the City Council by Resolution [];

8. the Vesting Tentative Large-Lot Map and Vesting Tentative Small-Lot Maps for Lots 24-32 of the Property, as approved by the City Council by Resolution [];

9. amendments to the Design Guidelines for development of the Property, as approved by the City Council by Resolution []; and

10. this Amendment No. 2 to the Restated Development Agreement.

b. Section 1.2.2 is hereby added to Section 1.2 with respect to Lots 24-32 of the Property to read as follows: **Section 1.2.2 - Landowner Affirmation of Application of Terms of Restated Agreement and Amendment No. 1**. In consideration of the addition of the aforementioned entitlements to the definition and list of "Subsequent Entitlements" that are within the scope of the protections in the Restated Agreement and Amendment No. 1, and in accordance with the provisions of Section 1.5 of Amendment No. 1, Landowner hereby reaffirms its agreement to abide by the provisions of Amendment No. 1 and those provisions of the Restated Agreement, as modified by Amendment No. 1 and this Amendment No. 2, and the conditions of approval imposed in connection therewith as applicable to the Property with the approved SPA, as modified, and the Vesting Tentative Maps for the Property.

Section 1.7 - Anticipated Changes to the City's Inclusionary C. Housing Ordinance is hereby revised to read as follows with respect to Lots 24-32 of the "The City has amended the Inclusionary Housing Ordinance (i.e., Folsom Property: Municipal Code Chapter 17.104) by Ordinance No. 1243, to eliminate Second Dwelling Units (also referred to as "granny flats") as an alternative means of meeting the City's inclusionary housing requirements. Landowner acknowledges there is no vested right to use this alternative means for meeting the City's inclusionary housing requirements and that this alternative shall not be available to Landowner from and after the date of Ordinance No. 1243. Landowner further acknowledges that the State adopted amendments to Section 65850 of the California Government Code (specifically Section 65850(g)), effective January 1, 2018, to allow for the implementation of inclusionary housing requirements in residential rental units, upon adoption of an ordinance by the City. The Landowner is not currently contemplating any residential rental projects within the Property; however, in the event the City amends its Inclusionary Housing Ordinance with respect to rental housing pursuant to Section 65850(g), Landowner (or a successor in interest) agrees that the Property shall be subject to said City Ordinance, as amended, should any residential rental project be proposed within the Property. Other than the elimination of the "granny flat" option and the possible future application of an inclusionary housing requirement on residential rental properties (upon the conditions stated herein), the Parties agree that all other alternatives for meeting the City's inclusionary housing requirements remain vested

to the full extent provided for in the Restated Agreement. In particular, City acknowledges that, consistent with Landowner's development plans for Lots 24-32 of the Property, Landowner's right to satisfy its affordable housing requirements through the payment of an affordable housing in-lieu fee, which has been approved by the City Council by Resolution No. XXXX, shall be deemed vested by the Restated Agreement, as amended."

d. Section 1.8 - Consistency with Other Amendments to Restated Agreements for the Plan Area is hereby revised to read as follows with respect to Lots 24-32 of the Property: By entering into Tier 1 Development Agreements and Restated Agreements on like terms with other owners of property within the Plan Area, the City intended, and now reaffirms its intention, to apply comparable rules to all property within the Plan Area for vesting of entitlements and exceptions thereto, term of agreement, requirements imposed on development of the property, obligations of landowners and obligations imposed by City upon itself. In light of the intention to maintain equality in terms and provisions among landowners, City agrees to consider, upon request of the Landowner, and approve or deny in its sole and absolute discretion, a subsequent amendment to this Amendment No. 2 to provide like terms that may be included in an amendment to Restated Agreement for another owner within the Plan Area. Furthermore, with respect to the provisions of Sections 1.7, 2.5.3B(9) and 2.5.3B(10) added herein, City intends to impose these conditions equitably throughout the Plan Area as and to each and every Participating Landowner who seeks any future specific plan amendment, tentative subdivision map or ARDA amendment in connection with its proposed development. If City fails to impose either condition, when required, with at least substantially similar terms, although precise language may differ (whether through a tentative subdivision map condition of approval, amendment to the specific plan or to a development agreement, or other agreement between the City and a Participating Landowner), the corresponding condition of approval hereunder shall be null and void as to Landowner's Project, and shall not be used as a reason to prevent approval of any final Small-Lot Map for the Project. Except for those projects in the Plan Area that are not subject to the provisions of Sections 1.7, 2.5.3(B)(9) and 2.5.3(B)(10) added herein and which may seek final Small-Lot Maps because the Small-Lot Maps do not require a future specific plan amendment, tentative subdivision map or ARDA amendment, if the City approves any other final Small-Lot Map for a project within the Plan Area and the modifications to Section 1.7 related to rental housing, or the provisions regarding the Corporation Yard or high school/middle school site(s), as applicable, have or has not been approved as provided for in said Section 2.5.3B(9) or 2.5.3B(10), Landowner may seek relief from the terms of the applicable condition by appeal to the City Manager, with the right to review by the City Council. The provisions related to Sections 1.7, 2.5.3B(9) and 2.5.3B(10) do not apply to requests for extensions on the term of a vested tentative subdivision map, where the sole item under consideration is the length of the proposed extension."

e. Section 2.2 –**Vested Rights.** The provisions of Section 2.2 of Amendment No. 1 remain in full force and effect, and are amended to also include specific reference to **Exhibit B-2** of the 2016 Entitlements and **Exhibit B-3** to this Agreement (each of which is attached hereto and incorporated by reference), which reflects uses and approximate acreages as set forth in all of the Subsequent Entitlements identified in the

Recital E and the amendments thereto, and included in the Specific Plan Amendment for the 2016 Entitlements and Lots 24-32. Subsection A of Section 2.2 is further amended to read as follows with respect to the 2016 Entitlements and Lots 24-32:

A. Vesting Tentative Subdivision Large and Small-Lot Maps and accompanying Conditions of Approval - Vested Rights shall be as established by the California Subdivision Map Act, Government Code sections 66452.6 and 66498(b) and (c). For purposes of Government Code Sections 66452.6(a)(1), the phrase "construct, improve or finance" shall include, but not be limited to, the payment of impact fees identified in the PFFP, later adopted SPIF fees or this Amendment to Restated Agreement that are for the express purpose of construction of off-site improvements that otherwise gualify for extension of a map under that statute. The extension of any Vested Tentative Subdivision Small-Lot Map shall apply to all Vested Tentative Subdivision Small-Lot Maps for the Project. City acknowledges that as of the date of approval of this Amendment No. 2, Landowner has expended in excess of the statutory maximum for off-site improvements required under both Government Code Section 66452.6(a)(1) and Folsom Municipal Code Section 16.16.110A, entitling Landowner to an automatic three (3) year extension of the term of all Vested Tentative Small-Lot Maps for the Russell Ranch Project. From and after the date of approval of this Amendment No. 2, the term for any Vested Tentative Small-Lot Maps for the Russell Ranch Project, or any portion or phase thereof, shall be five (5) years from the date of approval of the applicable Vested Tentative Small-Lot Maps, unless otherwise extended by provisions of the Subdivision Map Act, or action by the Planning Commission and City Council as allowed by applicable laws.

Sections B-E – No amendments.

f. Sections 2.2.3.4 and 2.2.3.4.1 - <u>Corporation Yard</u>. With respect to Lots 24-32 of the Property, the provisions of Section 2.2.3.4 and 2.2.3.4.1 of the Restated Agreement (as incorporated by reference in Amendment No. 1) continue to apply and the amendment to Section 2.5.3(B)(9), as set forth below, is not intended to alter, amend or enlarge the obligations and rights of Landowner as set forth in Section 2.2.3.4 and 2.2.3.4.1, except as specifically identified in Section 2.5.3(B)(9).

g. Section 2.5.3 – <u>Requirements for Subsequent Plans</u>. The provisions of Section 2.5.3 of Amendment No. 1 remain in full force and effect, and new Subsections (B) (9), (10) are hereby added to read as follows with respect to Lots 24-32 of the Property:

- "A. [No Amendments]
- "B. Prior to Approval of First Final Small Lot Map in the FPA_(or First Building Permit if Development May Occur Without Any Subdivision) or as otherwise specified below:

Subsections (1)-(8), inclusive, no amendments.

Subsections (9) and (10) are added to read as follows:

- (9) A site consistent with the requirements of Section 2.2.3.4, as may be amended or otherwise agreed to between the City and the Participating Landowners, shall be identified as acceptable to the City as suitable and feasible for use as the new Corporation Yard with access to sewer, water and all required utility services. The City's determination of feasibility may include the identification of an alternative site, consistent with the foregoing, as a back-up for the primary site, as well as an evaluation of the time, cost and likelihood of obtaining any necessary entitlements or other governmental approvals for use of the land as a corporation yard, with the final determination of feasibility subject to the sole and reasonable discretion of the City. If Landowner proposes final maps in phases, Landowner may apply to the City Manager to permit individual phases to move forward to final map if substantial progress is being made to identify an acceptable site as described above. The City Manager's determination of substantial progress shall be in his/her sole discretion; and
- (10)A site or sites identified as suitable by the City, in consultation with the Folsom Cordova Unified School District, for use as the future high school and middle school in the Folsom Plan Area shall be identified and approved by the City in consultation with the Folsom Cordova Unified School District. If a supplemental fee is required to support the development of such site(s), Landowner agrees to support the establishment of such fee in accordance with the Mitigation Fee Act and to pay such fee, so long as such fee is equitably shared by all similar development within the Plan Area. If Landowner proposes final maps in phases, Landowner may apply to the City Manager to permit individual phases to move forward to final map if substantial progress is being made to identify an acceptable site as described above. The City Manager's determination of substantial progress shall be in his/her sole discretion."

h. Section 3.5 – <u>EIR Mitigation Measures</u>. The provisions of Section 3.5 of Amendment No. 1 remain in full force and effect, but are hereby revised to add the following as related to Lots 24-32, only:

"3.5 <u>EIR Mitigation Measures</u>. Notwithstanding any other provision in the Restated Agreement or Amendment No. 1, as amended hereby, to the contrary, as and when Landowner elects to Develop Lots 24 – 32 of the Property, or any portion or phase of Lots 24-32, Landowner shall be bound by, and shall perform, or cause to be performed, all mitigation measures contained in the Project EIR, the Addendum, the Specific Plan

EIR/EIS, the Backbone Infrastructure IS/MND, and the Addendum to the FPASP EIR/EIS, and any additional environmental mitigation measures referenced therein, and any Supplemental Environmental Review(s) related to Development of Lots 24-32 of the Property which are adopted by City and are identified in the Mitigation and Monitoring and Reporting Program as being a responsibility of Landowner for Development of Lots 24- 32 of the Property."

i. Section 3.6 – <u>Mitigation Monitoring and Reporting Program</u>. The provisions of Section 3.6 of Amendment No. 1 remain in full force and effect, but are hereby revised to add the following as related to Lots 24-32, only:

"3.6 <u>Mitigation Monitoring and Reporting Program</u>. Separate from and in addition to the requirements in Section 3.5 of Amendment No. 1, as amended hereby, Landowner shall be responsible for all of the costs and expenses associated with the Mitigation Monitoring and Reporting Program under CEQA as part of the FPASP EIR/EIS, the Backbone Infrastructure IS/MND and the Addendum to the FPASP EIR/EIS and any Supplemental Environmental Review(s) that are identified as applicable to this Project and Lots 24-32 in the Project EIR related to the Development. In furtherance of this provision, Landowner shall pay all costs required by the City associated with the Mitigation Monitoring and Reporting Program as set forth in the conditions of approval on the Entitlements and the Subsequent Entitlements."

j. Section 3.7.1 – <u>White Rock Road Improvements</u>. Section 3.7.1 of the Amendment No. 1 is hereby revised to read as follows with respect to Lots 24-32 of the Property:

"On February 11, 2016, Landowner and the Capital SouthEast Connector Joint Powers Authority (the "Connector JPA") entered into an Agreement for Right of Way Dedication and Acquisition for the Mainline D3 Segment of the Capital Southeast Connector (the "Right of Way Agreement"), which agreement was recorded on February 25, 2016. Pursuant to the terms of the Right of Way Agreement, the Connector JPA and Landowner identified land to be reserved and ultimately dedicated for the construction of what is identified in the Right of Way Agreement as the "Mainline D3." The Connector JPA and Landowner also negotiated certain improvements that would be constructed by the Connector JPA that would have benefit to Landowner. The Connector JPA and Landowner also identified alternative compensation that would be paid by the Connector JPA to Landowner in the event that the identified improvements were not constructed by the Connector JPA by the timeline set forth in the Right of Way Agreement. Landowner will dedicate the land identified in the Right of Way Agreement (or as that Right of Way Agreement may be amended in the future with the consent of both the Connector JPA and Landowner) upon the terms set forth in the Right of Way Agreement. The Right of Way Agreement expressly excluded any compensation for additional right of way that may be required for other subsequent phases of the Connector project, and any such

compensation shall be subject to the terms set forth in this Section 3.7.1 for limited compensation from other public agencies. If the final Connector alignment results in excess property located between the Connector and south of Landowner's property line, Landowner will cooperate and support the City with any potential annexation of such excess property into the City, but Landowner shall have no rights or obligations associated with that excess property

2. <u>Additions of New Sections to Restated Development Agreement</u>. The following new Sections 1.5.1.1, 2.7 and 2.8 are added to the Restated Agreement and Amendment No. 1 as follows with respect to Lots 24-32 of the Property:

"Section 1.5.1.1 Consent to Amend PFFP for Additional a. Reclaimed/Recycled Water System in Backbone Infrastructure. Pursuant to Section 1.5.1 of the Restated Agreement, Landowner expressly consents to the City amending the PFFP in connection with an update to the Recycled Water Analysis Appendix to the Folsom Plan Area Water System Master Plan in order to provide funding for additional reclaimed/recycled water system backbone pipeline improvements to serve Zones 4, 5 and 6 of the FPASP east of Placerville Road, including but not limited to conveyance system and related backbone pipeline. An exhibit depicting said additional reclaimed/recycled water system backbone pipeline improvements prepared as part of the Water System Master Plan update and PFFP amendment will be incorporated into the Restated Agreement as Exhibit 1.5.1.1. All provisions in the Restated Agreement relating to PFFP shall include the amendment provided herein and the provisions of Section 2.2.4(4) of the Restated Agreement regarding the potential responsibility for Landowner's Project to provide funding for additional off-site transmission, on-site storage and other necessary infrastructure shall apply with respect thereto."

3. <u>Effect of Amendment</u>. This Amendment No. 2 amends, but does not replace or supersede, the Restated Agreement and Amendment No. 1. In the event of any conflict, the language of this Amendment No. 2 shall be controlling in all events or circumstances as such agreements pertain to Lots 24-32 and Section 2.2 and 2.2A as to the entire Russell Ranch Project. Except as modified hereby, all other terms and provisions of the Restated Agreement and Amendment No. 1 shall remain in full force and effect.

4. **Form of Amendment; Execution in Counterparts.** This Amendment No. 2 is executed in duplicate originals, each of which is deemed to be an original, and may be executed in counterparts.

IN WITNESS WHEREOF, the City of Folsom has authorized the execution of this Amendment No. 2 in duplicate by its Mayor, and attested to by the City Clerk under the authority of Ordinance No. _____ adopted by the City Council on the ____ day of _____, 2017.

CITY:

LANDOWNER:

CITY OF FOLSOM,

TNHC RUSSELL RANCH, LLC

a municipal corporation

a California limited liability company

Authorized Representative

By:_

Mark Stacy

Andrew J. Morin, Mayor

APPROVED AS TO CONTENT:

Evert W. Palmer, City Manager

APPROVED AS TO FORM:

Steven Wang, City Attorney

ATTEST:

Christa Freemantle, City Clerk

ACKNOWLEDGMENT

individual who signe	ther officer completing this certi- ed the document to which this certi- ey, or validity of that document.	ficate verifies only the identity of the rtificate is attached, and not the	
State of County of		43	
On personally appeared	, 201, before me,	(Here insert Name and Title of Officer)	_
	Name(s) of the basis of satisfactory evidence	Signer(s) e to be the person(s) whose name(s) is/are	

subscribed to the within instrument and acknowledged to me that he/she/they executed the same in his/her/their authorized capacity(ies), and that by his/her/their signature(s) on the instrument the person(s), or the entity upon behalf of which the person(s) acted, executed the instrument.

I certify under PENALTY OF PERJURY under the laws of the State of California that the foregoing paragraph is true and correct.

WITNESS my hand and official seal.

NOTARY PUBLIC SIGNATURE

NOTARY PUBLIC SEAL

EXHIBIT A-3 [PROPERTY DESCRIPTION, LOTS 24-32, AND MAP]

EXHIBIT "A-3"

LEGAL DESCRIPTION OF PROPERTY

All that certain real property situated in the County of Sacramento, State of California, described as follows:

Lots 24 through 32, inclusive, as shown on the Russell Ranch Large Lot Final Map (PN-16-22), filed for record September 21, 2017, in Map Book 398 at Page 1, Sacramento County Records.

A.P.N.: 072-3430-024 through 072-3430-032

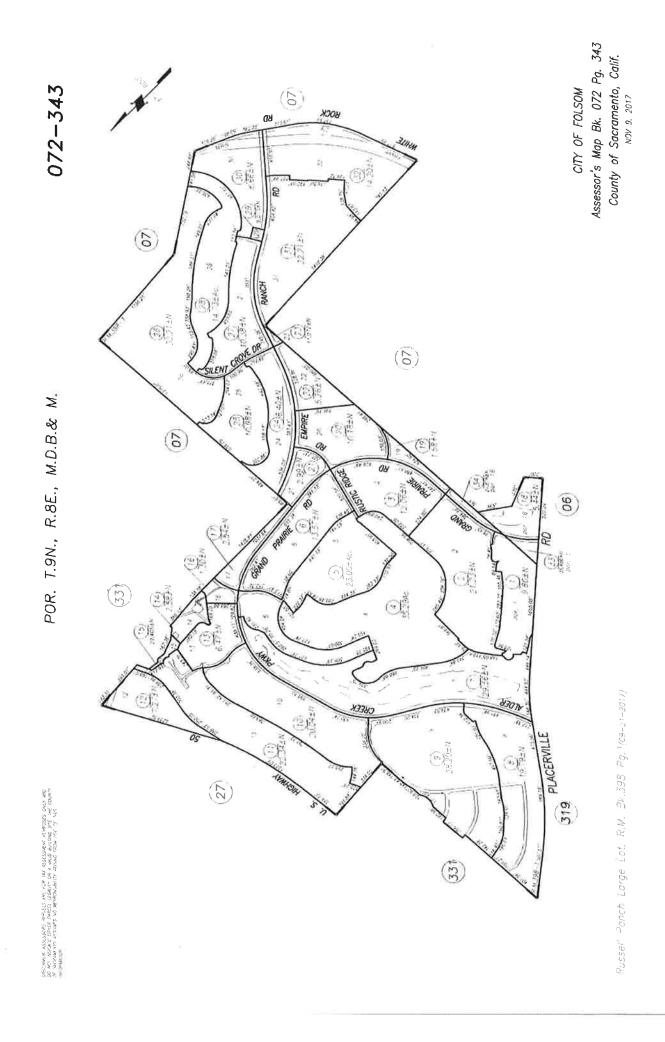
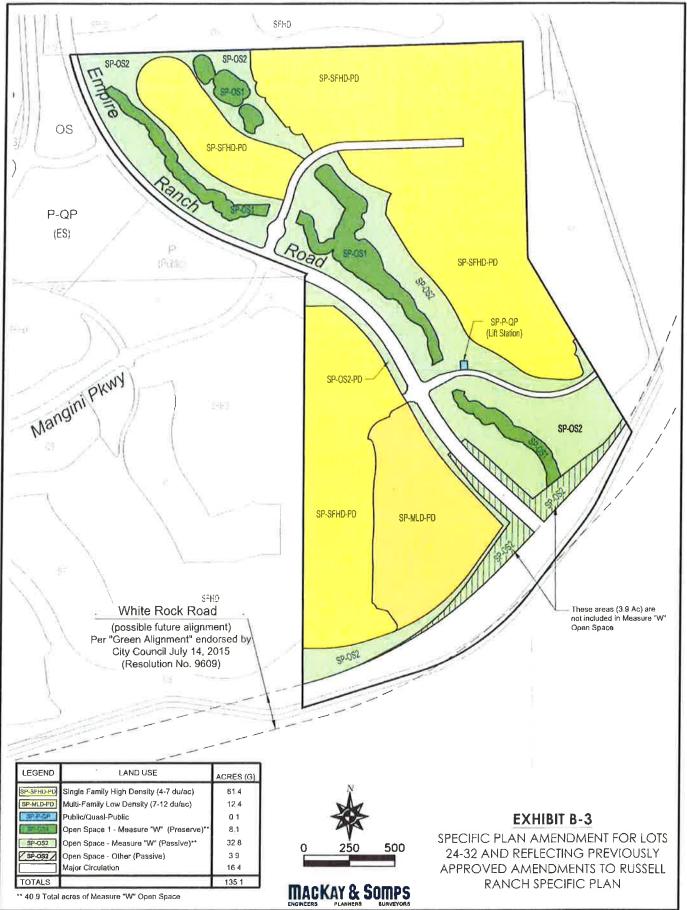


EXHIBIT B-2 AMENDMENTS PER 2016 ENTITLEMENTS



EXHIBIT B-3 SPECIFIC PLAN AMENDMENT FOR LOTS 24-32 AND REFLECTING PREVIOUSLY APPROVED AMENDMENTS TO RUSSELL RANCH SPECIFIC PLAN



Attachment 21

Capital Southeast Connector Agreement and Confirmation Letter

COPY

ORIGINAL Accepted for Recording COPY-NOT CERTIFIED

FOR THE BENEFIT OF THE CAPITAL SOUTHEAST CONNECTOR JOINT POWERS AUTHORITY

PURSUANT TO GOVERNMENT CODE § 6103

RECORDING REQUESTED BY EXECUTIVE DIRECTOR WHEN RECORDED MAIL TO:

EXECUTIVE DIRECTOR Capital SouthEast Connector Joint Powers Authority 10640 Mather Blvd., Suite 120 Mather, CA 95655 FEB 2 5 2016

Sacramento County Clerk-Recorder

201602250300

(SPACE ABOVE THIS LINE RESERVED FOR RECORDER'S USE)

AGREEMENT FOR RIGHT OF WAY DEDICATION AND ACQUISITION FOR THE MAINLINE D3 SEGMENT OF THE CAPITAL SOUTHEAST CONNECTOR BETWEEN THE NEW HOME COMPANY RUSSELL RANCH, LLC AND THE CAPITAL SOUTHEAST CONNECTOR JOINT POWERS AUTHORITY

This Agreement for Right of Way Dedication and Acquisition for the D3 Segment of the Capital SouthEast Connector ("Agreement") is entered into this _____day of February, 2016, by and between The New Home Company Russell Ranch, LLC ("TNHC") and the Capital SouthEast Connector Joint Powers Authority (the "Connector JPA") (with either entity referenced herein individually as a "Party" and collectively as the "Parties").

RECITALS

A. TNHC is the owner of land within the Folsom Plan Area Specific Plan ("FPASP"), identified on Exhibit A-1 and shown on Exhibit A-2, which is incorporated by this reference. TNHC's residential development is known as the Russell Ranch Project.

B. The Folsom City Council approved a Large Lot Vesting Tentative Subdivision Map and Small Lot Vesting Tentative Subdivision Map, and certified the Final Environmental Impact Report (State Clearinghouse No. 2014062018) for the Russell Ranch Project on May 12, 2015. The Large Lot Vesting Tentative Subdivision Map created 33 large lots, with four anticipated phases of development. The approved Small Lot Vesting Tentative Subdivision Map included Phases 1 – 3, with the approval of the Phase 4 Small Lot Vesting Tentative Subdivision Map deferred pending resolution of right of way necessary for construction of the Capital Southeast Connector Mainline D3 Segment (referenced herein as "Mainline D3" or "D3"). The area included within Phase 4 is identified on Exhibit A-2.

C. The Connector JPA approved for environmental review an alignment for D3 that prohibits the development of a portion of Phase 4 of the Russell Ranch Project. The D3 alignment identified for environmental review and the required right of way and Temporary Construction Easement ("TCE") from the Russell Ranch Project ("the Russell Ranch Right of Way") is depicted on **Exhibits B-1, C-1 and C-2,** which are incorporated herein by this reference. TNHC and the Connector JPA have entered into negotiations for the terms of dedication and/or acquisition of the Russell Ranch Right of Way, attempting to resolve (a) terms of dedication (<u>i.e.</u>, for no compensation) or for acquisition (<u>i.e.</u>, for compensation) required in light of Section 3.7.1 of Amendment No. 1 to the First Amended and Restated Tier 1 Development Agreement by and between the City of Folsom and TNHC Russell Ranch, LLC (the "Development Agreement"), (b) changes in the design and alignment of D3 in order to avoid

certain wetlands impacts and potential delays and cost increases in the construction of D3, and (c) the value of the property necessary for the right of way for D3.

D. The Parties have reached a compromise by which the Connector JPA will construct certain improvements early in the construction of D3 and thereby provide a fair exchange of value to TNHC for acreage that will otherwise be acquired for D3 and that will also allow the Connector JPA to proceed with the construction of D3 in a manner that is cost effective, avoids unreasonable delay and also minimizes loss of developable acreage for planned development adjacent to D3.

E. The Connector JPA will also require additional right of way from TNHC for the future construction of an interchange at Empire Ranch Road. This right of way is not subject to this Agreement and terms for reservation and acquisition of such right of way will be memorialized separately between the Parties.

NOW, THEREFORE, in consideration of the mutual covenants, promises and agreements contained herein, and for good and valuable consideration, the receipt and sufficiency of which is hereby acknowledged by each, the Parties agree as follows:

AGREEMENT

1. Intent of the Parties. This Agreement is intended to identify land to be reserved and ultimately dedicated for the construction of Mainline D3, determine the exchange of value for acreage to be acquired, and to resolve any disputes between the Parties about TNHC's claim for compensation for such acreage. The Parties acknowledge that a precise estimate of the value of the improvements to be constructed by the Connector JPA is difficult to achieve given (a) the fact that final design has not been approved by the Connector JPA, (b) differences and potential cost implications from alternative construction bids, (b) the timing of the construction of the improvements and potential changes in cost, (c) the value of eliminating certain improvement work that will not be required (and hence will not be subject to formal bidding process), and (d) the difficulty in allocating with precision the responsibility to construct certain improvements given the absence of precise timelines for construction of Russell Ranch Phase 4 or Mainline D3. In light of this uncertainty, the Parties have negotiated in good faith to agree upon the improvements identified herein as a fair exchange of value for the acreage required to construct Mainline D3 along White Rock Road across the Russell Ranch Project frontage.

2. <u>Slope Adjustments and Grading</u>. The Connector JPA and TNHC have identified the potential for cut slope adjustments from the currently proposed standard (i.e., 2H:1V) to a revised standard (i.e., 1.5H:1V) that will result in a reduction in the cost of grading and will eliminate the need for retaining walls at the Russell Ranch Project adjacent to D3 and preserve development area, resulting in benefits to both Parties. The cut slope conditions are identified on Exhlbits C-1 and C-2, which are incorporated by this reference. The adjustments in the cut slope are intended to provide TNHC with the ability to maximize its use of the area above the cut slope for development and to reduce the grading and fill costs that would otherwise be incurred by the Connector JPA. Subject to the availability of funds identified in Paragraph 5, and after concurrence and final approval of grading plans by the City of Folsom, the Connector JPA will complete grading to establish the permanent edge to future building pads in Russell Ranch Phase 4 as part of the D3 project. The final engineering for the projects shall identify the top of the slope under either slope scenario. Prior to the earlier of (a) City Council approval of the final Phase 4 map, or (b) the JPA Connector starting construction of the D3 Mainline Segment, a determination shall be made regarding the feasibility of the 1.5:1 slope. TNHC will provide a temporary

construction easement, or other interim and temporary access as may be agreed to between the Parties, to allow for completion of the grading by the Connector JPA.

3. <u>Retaining Wall Alternative</u>. Under current slope standards (<u>i.e.</u>, 2H:1V), it will be necessary to construct retaining walls across the Russell Ranch Project frontage with the D3 proposed right of way. If the steeper slope adjustments described in Paragraph 2 are technically infeasible as a result of unforeseen conditions encountered during final design or construction of D3, or are otherwise not approved by the City of Folsom, the Connector JPA shall contribute \$225,000.00 (Two Hundred, Twenty Five Thousand Dollars) to TNHC towards the construction of retaining walls at White Rock Road along the Russell Ranch Project frontage to D3.

4. <u>Additional Improvements</u>. The Connector JPA will construct certain additional improvements that have benefit to each of the Parties to avoid disruption to the public, streamline the construction process, and eliminate inefficient use of resources by minimizing "throw away" improvements that otherwise must be removed for the later phase construction of the Mainline D3. Additional improvements identified for completion by the Connector JPA are as follows:

- 4.1 Complete the installation of surface improvements and required intersection widenings at the future Empire Ranch Road to the curb returns;
- 4.2 Install the traffic signal "in ground" components at the future Empire Ranch Road intersection necessary to reduce impacts on future Connector operations, including conduit and pull boxes;
- 4.3 Ensure that the culvert identified for D3 at the drainage crossing of the Mainline is constructed to its ultimate size consistent with the Russell Ranch Amendment to the Folsom Plan Area Storm Drainage Master Plan; and
- 4.4 Other signalized intersection improvements exempting signal poles, signal controllers, street lights or any associated physical improvements outside the travelled way to be determined as required during final design of D3.

The additional improvements described above are shown on **Exhibit D-1**, which is incorporated by this reference.

5. <u>Alternative Compensation</u>. Construction of the improvements identified in Paragraphs 2 and 4 is subject to funding availability, but shall be included as a line item in the D3 project base budget. If the Connector JPA intends to remove funding for the improvements identified in Paragraphs 2 and 4 from the D3 project base budget, it shall provide notification to TNHC at least sixty (60) calendar days in advance of the submittal of any modified budget to the Connector JPA Board of Directors for approval. The identified improvements shall be constructed by the Connector JPA in advance of the grading for Phase 4 of the Russell Ranch Project. If the construction of D3 has not commenced, or if TNHC desires to commence grading for Phase 4 or a portion thereof prior to construction of D3, TNHC shall notify the Connector JPA of the timeline for commencement of Phase 4 of the Russell Ranch Project no less than 180 (one hundred eighty) calendar days in advance of the anticipated commencement of such grading work. If the Connector JPA has insufficient funds available to commence the identified improvements, the Parties agree that TNHC may elect to be compensated the \$225,000.00 (Two Hundred Twenty Five Thousand Dollars) identified in Paragraph 3 above, in lieu of the improvements identified in Paragraphs 2 and 4, unless the Parties negotiate an alternative means for

equivalent compensation of right of way. The alternative compensation amount identified herein is not subject to the funding availability limitation.

6. <u>Full Compensation</u>. The expenditure of funds and the completion of the construction of the improvements outlined in Paragraphs 2 and 4, or alternatively the payment of \$225,000.00 (Two Hundred Twenty Five Thousand Dollars) by the Connector JPA shall be considered as full compensation to TNHC for the Russell Ranch Right of Way for Mainline D3.

7. <u>Continuing Obligation</u>. The obligations for funding of improvements, or alternatively the payment of \$225,000.00 (Two Hundred Twenty Five Thousand Dollars) is a debt of the Connector JPA and in the event of dissolution the entity will either pay the obligation without demand or use its best efforts to assign the funding obligations to the successor entity that acquires Measure A funding for improvements on D3.

8. Irrevocable Offer of Dedication. Subject to the compensation terms identified in this Agreement, TNHC shall provide an Irrevocable Offer of Dedication ("IOD") for the Russell Ranch Right of Way for the Mainline D3 as identified on **Exhibit B-1** to the Connector JPA. The IOD shall be identified on the Final Subdivision Map for the property included in Phase 4 of the Russell Ranch Project.

9. <u>Right of Way for Interchange or Future Rail Crossing</u>. The Connector JPA and TNHC acknowledge that an additional right of way reservation for a future D3 Interchange at Empire Ranch Road will be purchased from TNHC, with the metric for valuation and timing for acquisition of acreage for the Interchange to be part of a separate agreement. The exchange of value identified herein also does not apply to potential acreage that may be necessary if grade crossings are required in the future to accommodate excursion rail, or any other rail operations.

10. <u>Condition of Approval</u>. The Parties have reviewed with the City of Folsom and have concurred in the following language for conditions of approval on any maps that include the Russell Ranch Right of Way:

Consistent with and subject to the payment terms in the Agreement for Right of Way Dedication and Acquisition for the D3 Mainline Segment of the Capital SouthEast Connector by and between The New Home Company Russell Ranch, LLC and the Capital SouthEast Connector Joint Powers Authority (the "Right of Way Agreement"), the owner/applicant shall dedicate by an Irrevocable Offer of Dedication ("IOD") the Russell Ranch Right of Way as depicted on Exhibit B-1 to the Right of Way Agreement. The IOD shall be shown on the large lot final subdivision map. No fee or other credits shall be provided for work done or paid for by parties other than The New Home Company or its successors. Nothing in the Agreement between The New Home Company and the Connector JPA alters obligations or rights in the Development Agreements with the City to dedicate rights of way for an interchange at Empire Ranch Road nor impose any obligation of the City to pay for such rights or waive rights held by The New Home Company to compensation from others. All maps shall reflect areas sufficient for dedication of full intersection improvements and the timing for and decision to construct the intersections at Empire Ranch Road shall be made by the Connector JPA in consultation with the City. Additionally, if The New Home Company proceeds with a Phase 4 Map in advance of the JPA Connector, it shall design a connection to existing White Rock Road consistent with generally accepted engineering standards for the connection.

11. <u>Continuing Cooperation</u>. The Connector JPA and TNHC will continue to work on a collaborative basis to evaluate the design for the improvements for the Mainline of D3 in a manner that (a) minimizes loss of and impacts to developable acreage for the Russell Ranch Project, (b) maximizes

buildable area remaining in the Russell Ranch Project, and (c) facilitates the timely and cost effective construction of the D3 Mainline and the potential future Interchange at Empire Ranch Road of the Capital Southeast Connector. Notwithstanding the mutual commitment for continuing cooperation, the terms and conditions of this Agreement shall control absent an amendment in writing, executed by authorized representatives of each Party.

12. Unforeseen Changes in Mainline D3 Alignment. The Parties acknowledge that events may occur that require additional alternatives in the Mainline D3 alignment. To the extent such adjustments are less than 0.25 acres in the aggregate, TNHC acknowledges that the provisions of Section 3.8.3 of the Development Agreement shall apply and that no additional compensation will be required. In the event that the adjustments exceed 0.25 acres, the provisions of Section 3.7.1 of the Development Agreement regarding limited compensation shall apply.

13. <u>Endorsement of Agreement by City of Folsom</u>. The Parties each have entered into this Agreement with the understanding that it will be presented for endorsement by the Folsom City Council, which is the public agency with land use authority over the approval of Phase 4 of the Russell Ranch Project. In the event that the Folsom City Council fails to endorse the terms of this Agreement, or modifies any term of this Agreement in a manner that appears material to either Party, this Agreement shall be rendered null and void and of no further force and effect. The Parties will thereafter resume negotiations for dedication and/or acquisition of right of way for D3.

14. <u>Cooperation and Defense in the Event of a Legal Challenge</u>. In the event of any legal challenge instituted by a third party or other governmental entity or official challenging the validity of any provision of this Agreement, the Parties hereby agree to cooperate in defending sald action.

15. <u>Successors and Assigns</u>. This Agreement shall inure to the benefit of and be binding upon the successors and assigns of the respective Parties hereto.

16. <u>Waiver</u>. In the event that either Party shall at any time waive any provision of this Agreement, or any breach of this Agreement by the other, such waiver shall not constitute a waiver of any other or succeeding provision or breach of this Agreement, whether of the same or any other covenant, condition or obligation. A waiver shall not be deemed effective unless it is contained in a writing executed by authorized representatives of both Parties.

17. <u>Venue</u>. This Agreement and all matters relating to thereto shall be governed by the laws of the State of California, and any action brought relating to this Agreement shall be held exclusively in a state court in the County of Sacramento.

18. <u>Amendment</u>. This Agreement shall not be amended, modified or otherwise changed unless done in a writing executed by authorized representatives of both Parties.

19. <u>Integration</u>. This Agreement constitutes the entire understanding and agreement of the Parties and supersedes all previous and/or contemporaneous understanding or agreement between the Parties with respect to all or any part of the subject matter hereof.

20. <u>Severability</u>. If any provision of this Agreement is held by a court of competent jurisdiction to be invalid, void or unenforceable, the remainder of this Agreement shall not be affected, except as necessarily required by the invalid provisions, and shall remain in full force and effect unless amended or modified by mutual consent of the parties.

21. <u>Authority to Execute</u>. The persons executing this Agreement on behalf of the Parties hereto warrant and represent that he/she has the authority to execute this Agreement on behalf of the

respective entity, and also that he/she has the authority to bind the respective entity to the performance of the obligations stated in this Agreement.

22. <u>Notices</u>. All notices required by this Agreement shall be in writing and delivered to the person or sent by certified mail, postage pre-paid as follows:

Notice to the Capital SouthEast Connector Joint Powers Authority:

Tom Zlotkowski Executive Director Capital SouthEast Connector Joint Powers Authority 10640 Mather Blvd., Suite 120 Mather, CA 95655

With copies to:

Nancy Miller Renne Sloan Holtzman Sakai LLLP 555 Capitol Mali, Suite 600 Sacramento, CA 95814

And

Notice to The New Home Company Russell Ranch, LLC:

Mark Stacy and Bonnie Chiu TNHC Russell Ranch, LLC 2220 Douglas Blvd., Suite 240 Roseville, CA 95661

With copies to:

Martha Clark Lofgren Brewer Lofgren LLP 650 University Avenue, Suite 220 Sacramento, CA 95825

Any party or addressee may change the address stated herein by giving notice in writing to the other parties, and thereafter, notices shall be delivered to the new address. Notice shall be deemed effective on the date of delivery (if hand delivered) or five days after mailing, if sent by certified mail.

IN WITNESS HEREOF, the parties have caused this Agreement to be executed on the dates set forth below.

THE CAPITAL SOUTHEAST CONNECTOR JOINT POWERS AUTHORITY

By: Thomas Z otkowski Executive Director of the Capital SouthEast Connector Joint Powers Authority Dated:

ACKNOWLEDGMENT

A notary public or other officer completing this certificate verified only the identity of the individual who signed the document to which this certificate is attached, and not the truthfulness, accuracy, or validity of that document.

State of California County of Sacramento

On February 11, 2016, before me, Janet Dailey, a notary public, personally appeared THOMAS ZLOTKOWSKI, who proved to me on the basis of satisfactory evidence to be the person(s) whose name(s) is/are subscribed to the within instrument and acknowledged to me that he/she/they executed the same in his/her/their authorized capacity(ies), and that by his/her/their signature(s) on the instrument the person(s), or the entity upon behalf of which the person(s) acted, executed the instrument.

I certify under PENALTY OF PERJURY under the laws of the State of California that the foregoing paragraph is true and correct.

WITNESS my hand and official seal.

Signature Satur Darley (Seal)

JANET DAILEY Commission # 2009483 Notary Public - California Sagramento County My Comm. Expires Mar 2, 2017

{99999.JGD / 00861319.DOCX.1 }

APPROVED AS TO FORM: By

Nancy Miller Legal Counsel to Capital SouthEast Connector Joint Powers Authority THE NEW HOME.COMPANY

TNHC RUSSELL RANCH LLC, a Delaware limited liability company

By: Mal Stary Title: Authorized Signatory Dated: <u>2/11/2018</u> Mark Stary

SIGNATURES MUST BE NOTARIZED AS DOCUMENT WILL BE RECORDED

A notary public or other officer completing this certificate verifies only the identity of the individual who signed the document to which this certificate is attached, and not the truthfulness, accuracy, or validity of that document.

State of UliforNIC
County of are er
On February 4, 2016 before me, Lynette Bhodes, Notary Public,
(bere insert name and title of the officer)
personally appeared Mark Stacy

who proved to me on the basis of satisfactory evidence to be the person(s) whose name(s) is/are subscribed to the within instrument and acknowledged to me that he/she/they executed the same in this/her/their authorized capacity(ies), and that by/his/her/their signature(s) on the instrument the person(s), or the entity upon behalf of which the person(s) acted, executed the instrument.

I certify under PENALTY OF PERJURY under the laws of the State of California that the foregoing paragraph is true and correct.

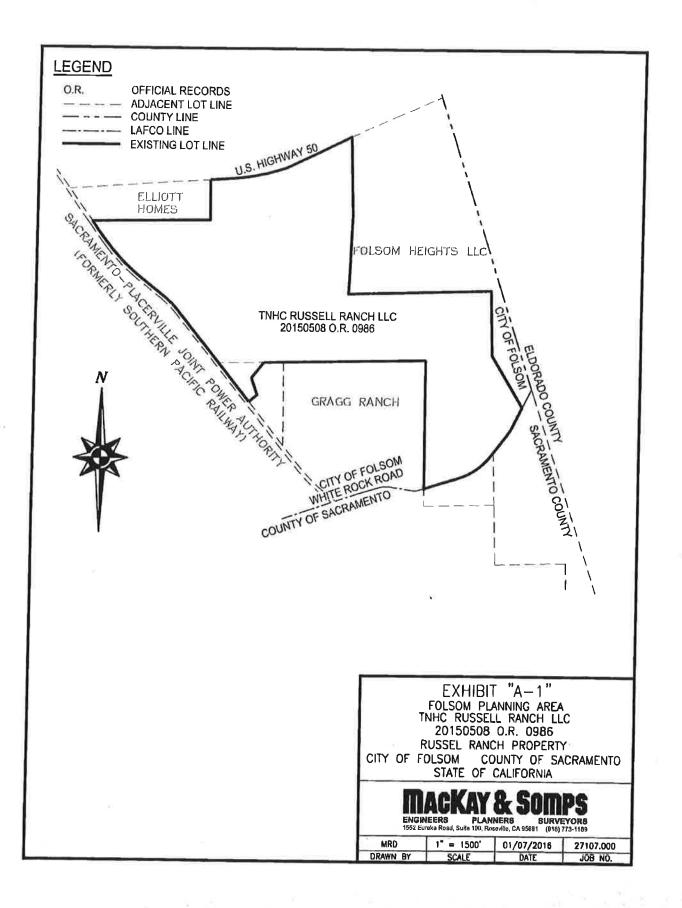
WITNESS my hand and official seal. Signature

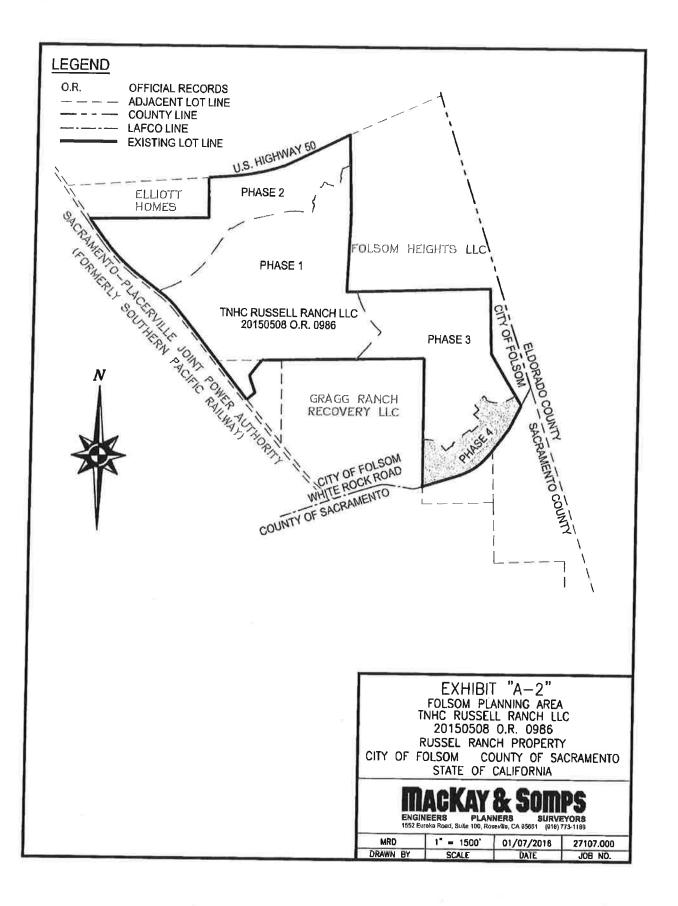
(Seal)

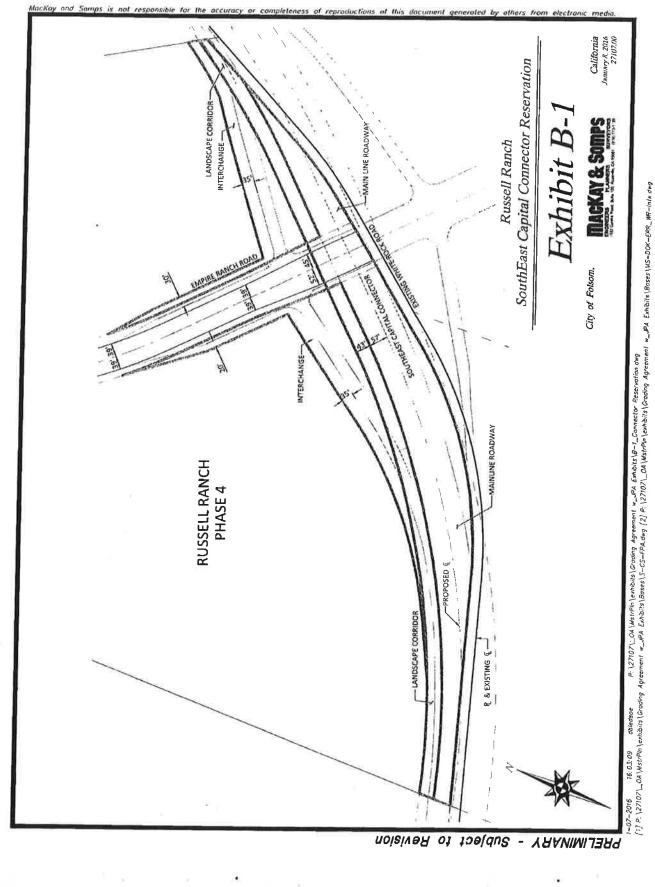


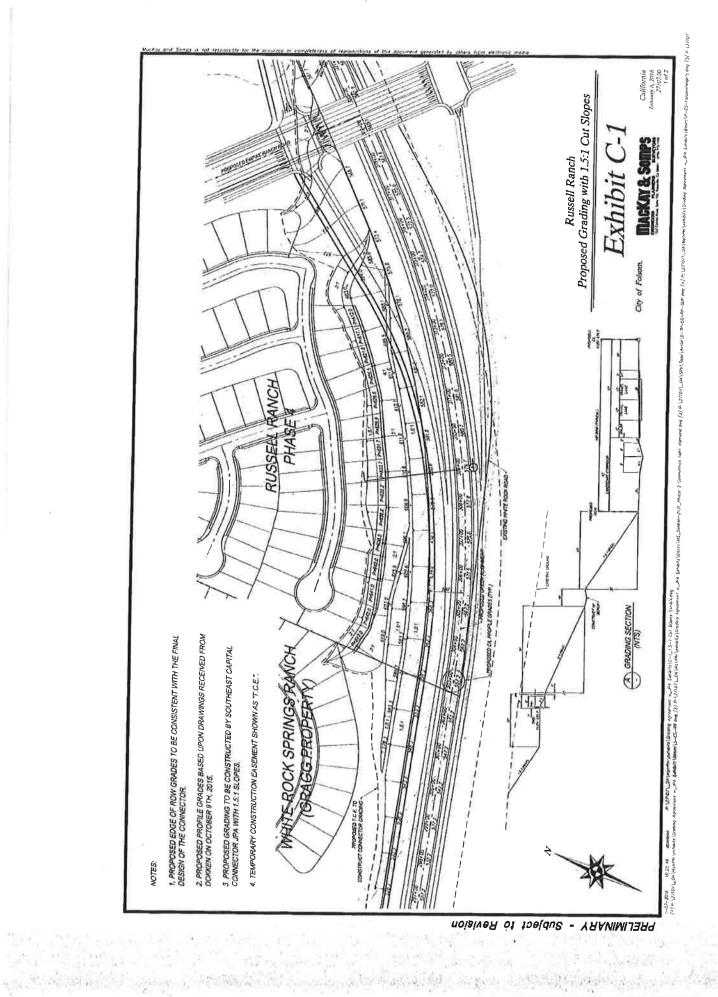
EXHIBITS

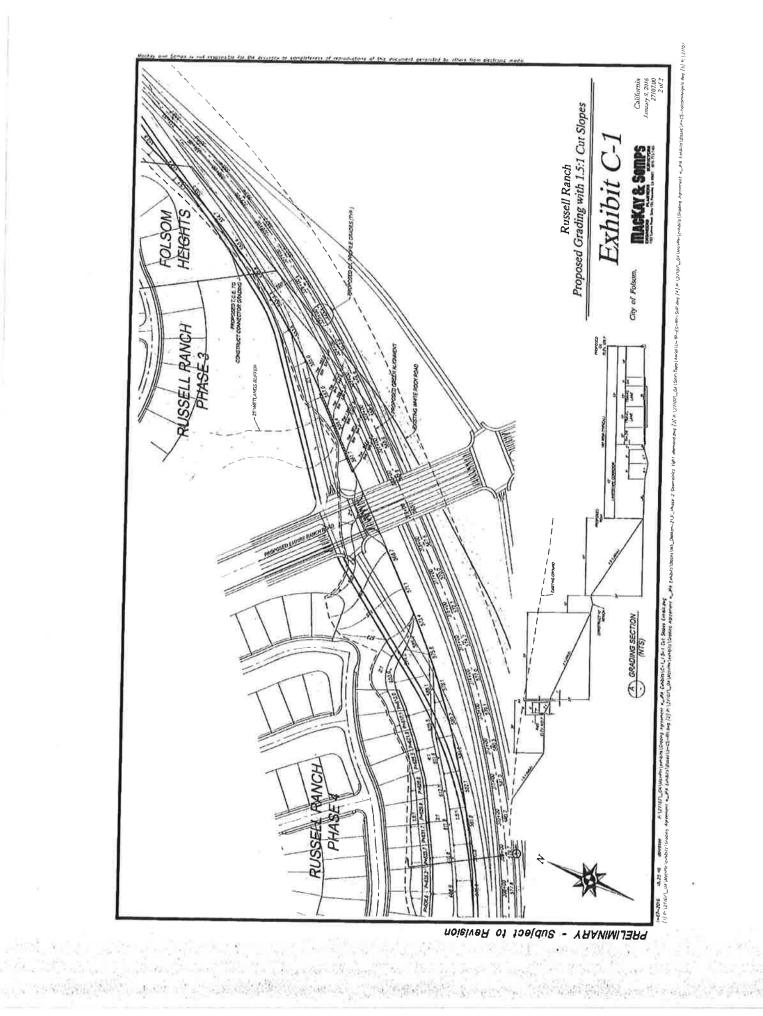
6

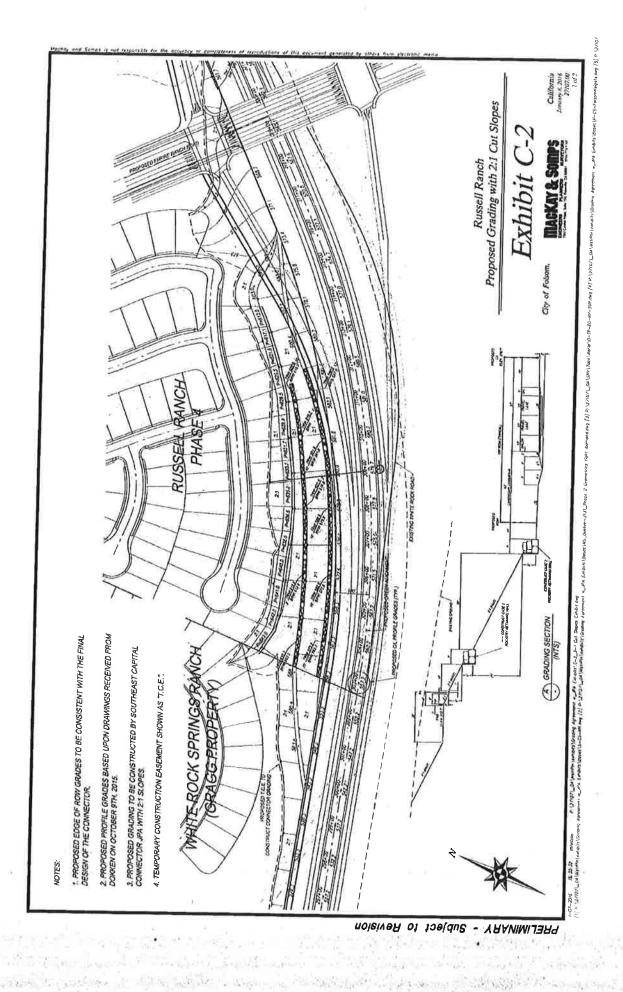




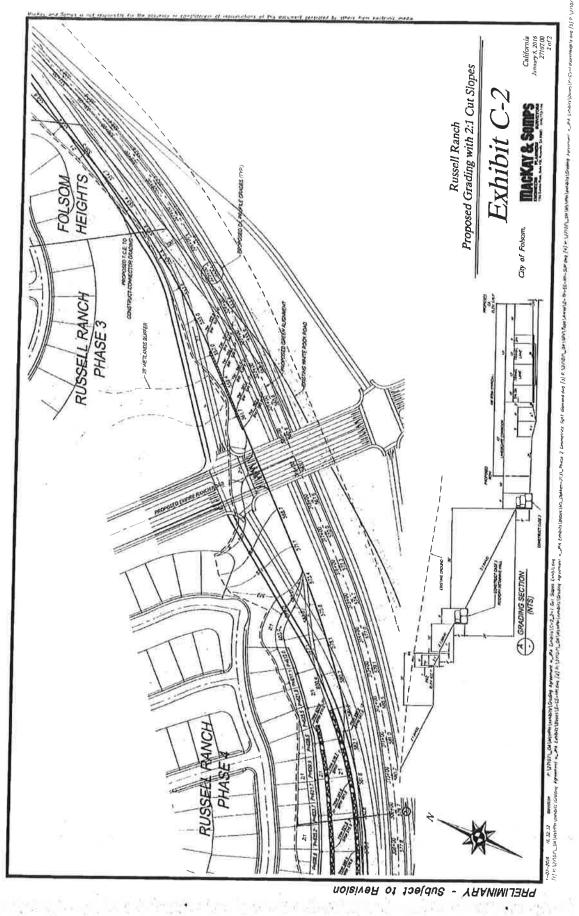








-



an in the second and a second state of the

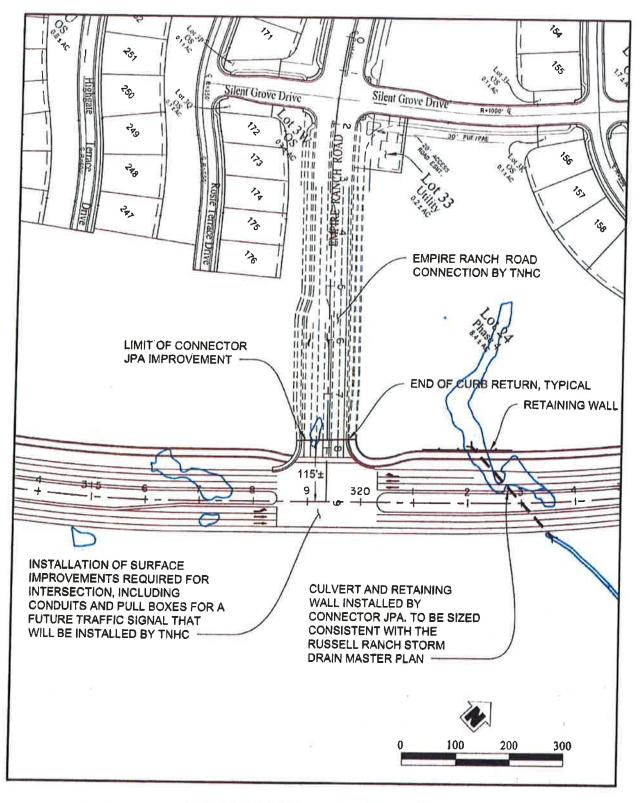


EXHIBIT D-1

and the second state of the second second

.



WWW.CONNECTORJPA.NET

 10640 Mather Blvd., Suite 120 · Mather, CA 95655

 Tel: 916.876.9094
 Fax: 916.854.9304

January 5, 2018

Steve Krahn City Engineer City of Folsom 50 Natoma Street Folsom, CA 95630

RE: Consistency Review of the Proposed Russell Ranch Lots 24 - 32 Project and the SouthEast Connector D3 Alignment

Dear Mr. Krahn,

The Capital SouthEast Connector Project D3/E1 Segment is located in the City of Folsom, Sacramento County, and El Dorado County, California. Specifically, the D3 Segment is adjacent to The New Home Company's property known as Russell Ranch lots 24 - 43. We are aware that The New Home Company has submitted an application for a Vesting Tentative Subdivision Map for Lots 24 - 32 and other associated entitlements to the City of Folsom and is seeking Project approvals by the Planning Commission and City Council.

Since our recent meeting on December 15, 2017, we have reviewed the proposed Vesting Subdivision Map for Russell Ranch Lots 24 - 32 and have determined that it is consistent with the final design and alignment for the Mainline D3 along the Russell Ranch property boundary at White Rock Road (i.e., "Green Alignment") endorsed by the Folsom City Council on July 14, 2015 (Resolution No. 9609) and also reflected in the Right of Way Dedication and Acquisition Agreement for the Mainline D3 Segment between The New Home Company and the Capital SouthEast Connector JPA (recorded on February 25, 2016). Further, we acknowledge the proposed map also provides for a reservation of land for a possible future interchange at the intersection of the future Empire Ranch Road and White Rock Road.

Thank you for the opportunity to review and comment on the proposed map for Lots 24 - 32 of Russell Ranch.

Sincerely,

Derek Minnema Executive Director

JPA BOARD OF DIRECTORS

DAVID SANDER City of Rancho Cordova City of Elk Grove

JOHN HIDAHL-CHAIR El Dorado County DON NOTTOLI-VICE CHAIR Sacramento County STEVE MIKLOS City of Folsom

Attachment 22

Russell Ranch Land Use Comparison Table (2011-2018)

^m
Ť
5
Æ
5
S
·=
1
111
E
e
0
S

0
4
0
0
1
E
_

Land Use Questry (Acres) Developed (Acres) Constrained (Acres) Propisciend (Acres) Prop	All Starte	00-2	Adopted 2011	011	An	Amended May 2015	, 2015	An	Amended June 2016	∋ 2016	Propos	Proposed Amendment 2018	ment 2018	Chan	Change from 2011 to 2018	11 to 2018
ritial Family ISP) 1915 574 1676 1048 297 867 365 316 223 646 224 654 Family High 0 0 97.5 468 1357 102.4 473 1381 81.7 353 1060 Family High 0 0 0 97.5 468 1357 102.4 473 1381 81.7 353 1060 Family High 0 0 0 0 0 0 22 0 0 Family High 0 0 0 0 0 0 0 22 466 446 Family High 0.0 0 <th>Land Use</th> <th>Gross Area (Acres)</th> <th>Dwelling Units</th> <th>Projected Population¹</th>	Land Use	Gross Area (Acres)	Dwelling Units	Projected Population ¹	Gross Area (Acres)	Dwelling Units	Projected Population ¹	Gross Area (Acres)	Dwelling Units	Projected Population ¹	Gross Area (Acres)	Dwelling Units	Projected Population ¹	Gross Area (Acres)	Dwelling Units	Projected Population ¹
Family (SF) 191.5 57.4 167.6 104.8 237 66.7 96.5 316 92.3 64.6 224 66.4 Family Hgh 0 0 0 97.5 488 1357 102.4 473 1381 81.7 363 1060 $(5FH0)$ - 00 0 0 0 0 0 22 0 0 $(5FH0)$ - 00 0 0 0 0 0 22 0 0 $(5FH0)$ - 00 0 0 0 0 0 23 416 $Aotit 17.5 163 316 11.4 138 268 11.4 114 221 23 250 260 0 0 Aotit 23.1 11.43 23.8 26.8 21.43 27.8 246 760 23 255 24.40 10.2 25.00 0 0 0 0 0 0 0 $	esidential															
Family High (SFHD)00097.54681357102.4473138181.73631060Family High (FHD)-10.00000000000Family High (FHD)-10.00000000000Family High (FHD)-10.0000000000Family High (MDD)0.0000000000CSHD)-10.00000000000Addit775163316114138268114114221238232450Addit22240678800000000000Addit2224057882730273220325252140102725602Addit22340573790325022140102725602222Addit22114473827302137903250221401027256022Addit23214113227272032522214010272222Addit3552425242222222 <td< td=""><td>ingle Family (SF)</td><td>191.5</td><td>574</td><td>1,676</td><td>104.8</td><td>297</td><td>867</td><td>98.5</td><td>316</td><td>923</td><td>64.6</td><td>224</td><td>654</td><td>-126.9</td><td>-350</td><td>-1,022</td></td<>	ingle Family (SF)	191.5	574	1,676	104.8	297	867	98.5	316	923	64.6	224	654	-126.9	-350	-1,022
Family High (SFHD)- 0.0 0 0.0 0 0 0 2.2 0 0 (SFHD)- 0.0 0 0 0 0 2.2 0 0 0 (SFHD)- 0.0 0 0 0 0 0 415 416 (SFHD)- 0.0 0 0 0 0 41.7 208 416 Adut 17.5 163 316 11.4 138 268 11.4 141 221 238 450 Adut 22.2 406 788 0.0 0 </td <td>ingle Family High ensity (SFHD)</td> <td>0</td> <td>0</td> <td>0</td> <td>97.5</td> <td>468</td> <td>1367</td> <td>102.4</td> <td>473</td> <td>1381</td> <td>81.7</td> <td>363</td> <td>1060</td> <td>81.7</td> <td>363</td> <td>1,060</td>	ingle Family High ensity (SFHD)	0	0	0	97.5	468	1367	102.4	473	1381	81.7	363	1060	81.7	363	1,060
Family High 00 0 00 0 00 0 01 113 208 416 416 Adult Adult 113 214 113 221 233 232 450 Adult 17.5 163 316 11.4 138 268 11.4 141 221 233 232 450 amily Low 17.5 163 316 11.4 138 268 11.4 141 221 233 232 450 amily Medium 22.2 406 788 0.0 0	ingle Family High ensity (SFHD) – rivate Recreation	0.0	0	0	0.0	0	0	0	0	o	2.2	0	0	2.2	0	0
amily Low (MLD)17.516331611.413826811.411422123.8232450amily Medium (MMD)22.24067880.0000000000amily Medium (MMD)22.24067880.00000000000amily Medium (MMD)22.24067880.0000000000al Residential231.21,1432,750213.79032,525214.01,0272,5800al Commercial550.02,129032,525214.01,0272,5800al Commercial550.07,16.7000000bace (OS)0.05.27,17,11bace (OS)0.07,17,11 <td>ingle Family High ensity (SFHD) – ctive Adult</td> <td>0.0</td> <td>0</td> <td>0</td> <td>0:0</td> <td>0</td> <td>0</td> <td>0</td> <td>0</td> <td>0</td> <td>41.7</td> <td>208</td> <td>416</td> <td>41.7</td> <td>208</td> <td>416</td>	ingle Family High ensity (SFHD) – ctive Adult	0.0	0	0	0:0	0	0	0	0	0	41.7	208	416	41.7	208	416
amity Medium2224067880.00000000000(MMD)2132132032502213.39032,525214.01,0272,5802Lat Residential231.21,1432,780213.79032,525214.01,0272,5802al Commercial59.50.05.20.02,50022,500	ulti-Family Low ensity (MLD)	17.5	163	316	11.4	138	268	11.4	114	221	23.8	232	450	6.3	69	134
Ial Residential 231.2 1,143 2,780 213.7 903 2,525 214.0 1,027 2,580 al Commercial 59.5 - - 0.0 - - 0.0 - - 2,580 - - - 2,580 - - - 2,580 - - - 2,690 -<	ulti-Family Medium ensity (MMD)	22.2	406	788	0:0	0	0	0:0	0	0	0.0	0	0	-22.2	406	-788
al Commercial 59.5 ·	ubtotal Residential	231.2	1,143	2,780	213.7	903	2,502	212.3	903	2,525	214.0	1,027	2,580	-17.2	116	-200
D)- Public 6.5 - 5.2 - 5.2 - 5.2 - - - - - - - - - - - 5.2 -	eneral Commercial	59.5	æ	÷ 1 0)	0.0		æ	0.0		Ĩ,	0:0	•;)	10	-59.5	8	Ņ
D) Private 0.0 - 7.1 - 7.1 - 7.1 - 7.1 - 7.1 - <td>ark (P)- Public</td> <td>6.5</td> <td>e</td> <td>•</td> <td>5.2</td> <td>ŝ</td> <td></td> <td>5.2</td> <td>ž</td> <td></td> <td>5.2</td> <td>•</td> <td>a</td> <td>-1.3</td> <td></td> <td></td>	ark (P)- Public	6.5	e	•	5.2	ŝ		5.2	ž		5.2	•	a	-1.3		
Space (OS)- 0.0 - - 49.9 - - 49.9 - 49.9 -<	ark (P)- Private	0.0	ĸ	∎:	7.1	i,		7.1	ÿ	×	7.1	x	×	7.1	*	1
103.2 - - 112.8 - - 106.8 - - 106.8 -	pen Space (OS)- ope	0.0	r	8	49.9		*	57.3	8	3	49.9		я	49.9	ÿ	÷
11.8 - 13.1 - 13.8 - 13.8 25.4 - - 35.8 - - 36.1	pen Space (OS)- easure "W"	103.2	ĸ	,	112.8	X		106.8	ï	,	106.8	•		3.6	•	
25.4 - 35.8 - 35.1 - 40.8 -	Jblic/Quasi-Public QP)-Lift Station	11.8		ĸ	13.1			13.8	4	3	13.8	э		2.0		8
	ajor Circulation	25.4	a		35.8			35.1	196	•	40.8	a.	E	15.4	i.	E.
Total Russell Ranch 437.6 1,143 2,780 437.6 903 2,502 437.6 903 2,525 437.6 1,027 2,580 0.0	otal Russell Ranch	437.6	1,143	2,780	437.6	903	2,502	437.6	903	2,525	437.6	1,027	2,580	0.0	-116	-200


City of Folsom Russell Ranch Lots 24-32 Environmental Review


2-1

Attachment 23

142

Site Photographs






Attachment 24

Environmental Checklist and Addendum Dated January 23, 2018

Russell Ranch Development (Lots 24 through 32) Environmental Checklist and Addendum



January 2018

ASCENT



FOLSOM

PREPARED FOR: Steve Banks, Principal Planner City of Folsom Community Development Department 50 Natoma Street Folsom, CA 95630



Russell Ranch Development (Lots 24 through 32)

Environmental Checklist and Addendum

PREPARED FOR:

City of Folsom 50 Natoma Street Folsom, CA 95630

CONTACT:

Steve Banks, Principal Planner (916) 355-7274

PREPARED BY:



Ascent Environmental, Inc. 455 Capitol Mall, Suite 300 Sacramento, CA 95814

CONTACT:

Amanda Olekszulin 916.444.7301

January 2018

Addendum to the Russell Ranch Project Final Environmental Impact Report for Russell Ranch Lots 24 through 32 Area

January 23, 2018 State Clearinghouse No. 2008092051

BACKGROUND AND ACTION TRIGGERING THE ADDENDUM

This addendum to the Final Environmental Impact Report (Final EIR) for the Lots 24 through 32 Area analyzes the tentative map development in comparison to how this area was analyzed within the Russell Ranch EIR and within the Folsom South of U.S. 50 Specific Plan Project (FPASP) EIR/Environmental Impact Statement (EIS). Specifically, this addendum analyzes an updated tentative map for Lots 24 through 32 of the Russell Ranch Project, with corresponding general plan and specific plan amendments.

As the lead agency under the California Environmental Quality Act (CEQA), the City of Folsom has determined that, in accordance with Section 15164 of the State CEQA Guidelines, the proposed tentative map and other changes differ sufficiently from the development scenario described in the Russell Ranch EIR for the adopted Russell Ranch entitlements to warrant preparation of an addendum.

PREVIOUS ENVIRONMENTAL ANALYSES

The environmental process for the Russell Ranch development (phases 1 -4) involved the preparation of the following documents that are relevant to the consideration of the proposed amendment to FPASP for the Russell Ranch Lots 24 through 32 Area.

- Draft EIR/EIS for the Folsom South of U.S. 50 Specific Plan Project, Volumes I-III and Appendices, June 2010, State Clearinghouse No. 2008092051;
- Final EIR for the Folsom South of U.S. Highway 50 Specific Plan Project, May 2011, State Clearinghouse No. 2008092051;
- CEQA Findings of Fact and Statement of Overriding Considerations for the Folsom South of U.S. Highway 50 Specific Plan Project, May 2011, State Clearinghouse No. 2008092051;
- ▲ Initial Study/Mitigated Negative Declaration for the South of Highway 50 Backbone Infrastructure Project (Backbone Infrastructure MND), December 2014, State Clearinghouse No. 2014122018;
- Draft EIR for the Russell Ranch Project, Volumes I-III, December 2014, State Clearinghouse No. 2014062018;
- ▲ Final EIR for the Russell Ranch Project, May 2015, State Clearinghouse No. 2014062018; and
- ▲ CEQA Findings of Fact and Statement of Overriding Considerations, and a Mitigation Monitoring and Report Program for the Russell Ranch Project, May 2015, State Clearinghouse No. 2014062018.

CALIFORNIA ENVIRONMENTAL QUALITY ACT GUIDELINES REGARDING AN ADDENDUM TO AN ENVIRONMENTAL IMPACT REPORT

Altered conditions, changes, or additions to the description of a project that occur after certification of an EIR may require additional analysis under CEQA. The legal principles that guide decisions regarding whether additional environmental documentation is required are provided in the State CEQA Guidelines, which establish three mechanisms to address these changes: a subsequent environmental impact report (SEIR), a supplement to an EIR, and an addendum to an EIR.

Section 15162 of the State CEQA Guidelines describes the conditions under which a SEIR would be prepared. In summary, when an EIR has been certified for a project, no Subsequent EIR shall be prepared for that project unless the lead agency determines, on the basis of substantial evidence in light of the whole record, one or more of the following:

- Substantial changes are proposed in the project which will require major revisions of the previous EIR due to the involvement of new significant environmental effects or a substantial increase in the severity of previously identified effects;
- (2) Substantial changes occur with respect to the circumstances under which the project is undertaken which will require major revisions of the previous EIR due to the involvement of new significant environmental effects or a substantial increase in the severity of previously identified significant effects; or
- (3) New information of substantial importance, which was not known and could not have been known with the exercise of reasonable diligence at the time the previous EIR was certified as complete, shows any of the following:
 - (A) The project will have one or more significant effects not discussed in the previous EIR;
 - (B) Significant effects previously examined will be substantially more severe than shown in the previous EIR;
 - (C) Mitigation measures or alternatives previously found not to be feasible would in fact be feasible, and would substantially reduce one or more significant effects of the project, but the project proponents decline to adopt the mitigation measures or alternatives; or
 - (D) Mitigation measures or alternatives which are considerably different from those analyzed in the previous EIR would substantially reduce one or more significant effects on the environment, but the project proponents decline to adopt the mitigation measure or alternative.

Section 15163 of the State CEQA Guidelines states that a lead agency may choose to prepare a supplement to an EIR rather than a Subsequent EIR if:

- (1) any of the conditions described above for Section 15162 would require the preparation of a SEIR; and
- (2) only minor additions or changes would be necessary to make the previous EIR adequately apply to the project in the changed situation.

An addendum is appropriate where a previously certified EIR has been prepared and some changes or revisions to the project are proposed, or the circumstances surrounding the project have changed, but none of the changes or revisions would result in significant new or substantially more severe environmental impacts, consistent with CEQA Section 21166 and State CEQA Guidelines Sections 15162, 15163, 15164, and 15168.

This addendum is intended to evaluate and confirm CEQA compliance for proposed amendment to the FPASP, which would be a change relative to what is described and evaluated in the Russell Ranch EIR and FPASP EIR/EIS. This addendum is organized as an environmental checklist, and is intended to evaluate all environmental topic areas for any changes in circumstances or the project description, as compared to the

Ascent Environmental

approved Final Russell Ranch EIR and Final FPASP EIR/EIS, and determine whether such changes were or were not adequately covered in the certified environmental documents. This checklist is not the traditional CEQA Environmental Checklist, per Appendix G of the CEQA Guidelines. As explained below, the purpose of this checklist is to evaluate the checklist categories in terms of any "changed condition" (i.e., changed circumstances, project changes, or new information of substantial importance) that may result in a different environmental impact significance conclusion from the Russell Ranch EIR or FPASP EIR/EIS. The column titles of the checklist have been modified from the Appendix G presentation to help answer the questions to be addressed pursuant to CEQA Section 21166 and State CEQA Guidelines Section 15162, 15163, 15164 and 15168.

This page intentionally left blank.

TABLE OF CONTENTS

Sec	tion	Page
ACR	ONYMS A	AND ABBREVIATIONS
1	INTRO	DDUCTION AND PROJECT HISTORY1-1
-	1.1	History of the Russell Ranch Entitlements
	1.2	Summary of Prior Environmental Analysis
_		
2		ECT DESCRIPTION
	2.1	Project Overview
	2.2	Project location2-9
	2.3	Existing Setting2-9
	2.4	Project Objectives2-9
	2.5	Summary of Project
	2.6	Required Discretionary Actions
3	SUPP	LEMENTAL ENVIRONMENTAL REVIEW CHECKLIST INSTRUCTIONS
	3.1	Explanation of Checklist Evaluation Categories
	3.2	Discussion and Mitigation Sections
4		RONMENTAL CHECKLIST
4	4.1	
		Aesthetics
	4.2	Agriculture and Forest Resources
	4.3	Air Quality
	4.4	Biological Resources
	4.5	Cultural Resources4-4
	4.6	Geology and Soils4-8
	4.7	Greenhouse Gas Emissions 4-10
	4.8	Hazards and Hazardous Materials 4-16
	4.9	Hydrology and Water Quality
	4.10	Land Use and Planning
	4.11	Mineral Resources
	4.12	Noise
	4.13	Population and Housing4-1
	4.14	Public Services
	4.15	Recreation
	4.16	Transportation/Traffic
	4.17	Utilities and Service Systems
5		OF PREPARERS AND PERSONS CONSULTED
	5.1	List of Preparers
6	REFER	RENCES
App	endices	(to be found on a CD on the back cover)
A		Memo
В		ical Resources Memo
C	_	al Resources
D		Mitigations Analysis Memo
E		Demand Chart
		Supply/Demand Table
G	Prelim	inary Stormwater/Drainage Analysis Memo

Exhibits

Exhibit 1-1	Regional Location	1-2
Exhibit 1-2	Project Vicinity	1-3
Exhibit 1-3	Approved Small Lot Vesting Subdivision Map (May 2016)	1-4
Exhibit 2-1	Small Lot Vesting Tentative Subdivision Map	2-13
Exhibit 2-2	General Plan Amendment Land Use Comparison	2-14
Exhibit 2-3	Specific Plan Amendment Land Use Comparison	2-15
Exhibit 2-4	Large Lot Vesting Tentative Subdivision Map	2-17
Exhibit 2-5	Village 5 Small Lot Vesting Tentative Subdivision Map	

Tables

Table 2-1	Adopted FPASP Land Use Summary (Russell Ranch Lots 24 through 32 Area, as	
	amended May 2016)	2-11
Table 2-2	Proposed Russell Ranch Lots 24 through 32	2-11
Table 2-3	Summary of Changes Associated with the Project	2-12
Table 2-4	Entitlements, Approvals and Permits	2-16
Table 4.16-1	Trip Generation Comparison	4-6

ACRONYMS AND ABBREVIATIONS

°C	degrees Celsius
AB	Assembly Bill
CAAQS	California Ambient Air Quality Standard
CAFE	corporate average fuel economy
CARB	California Air Resources Board
CEQA	California Environmental Quality Act
EIS	EIR/Environmental Impact Statement
EO	Executive Order
FAPA	First Amended Programmatic Agreement
Final EIR	Final Environmental Impact Report
FPASP	Folsom South of U.S. 50 Specific Plan Project
FPASP	Folsom Plan Area Specific Plan
GPA	General Plan Amendment
HAER	Historic American Engineering Record
lb./day	pounds per day
MMT	million metric tons
mpg	miles per gallon
MPOs	Metropolitan Planning Organizations
MTP	Metropolitan Transportation Plan
NAAQS	National Ambient Air Quality Standards
NHSTA	National Highway Traffic Safety Administration
NOA	naturally occurring asbestos
NPDES	National Pollutant Discharge Elimination System
OAQMP	Operational Air Quality Mitigation Plan
SACOG	Sacramento Area Council of Governments
SANDAG	San Diego Association of Governments
SB	Senate Bill
SCS	Sustainable Communities Strategy

SEIR	subsequent environmental impact report
SHPO	State Historic Preservation Officer
SMAQMD	Sacramento Metropolitan Air Quality Management District
SNF	Sub-Notification Form
SPA	Specific Plan Amendment
tpy	tons per year
USACE	U.S. Army Corps of Engineers

÷.

1 INTRODUCTION AND PROJECT HISTORY

1.1 HISTORY OF THE RUSSELL RANCH ENTITLEMENTS

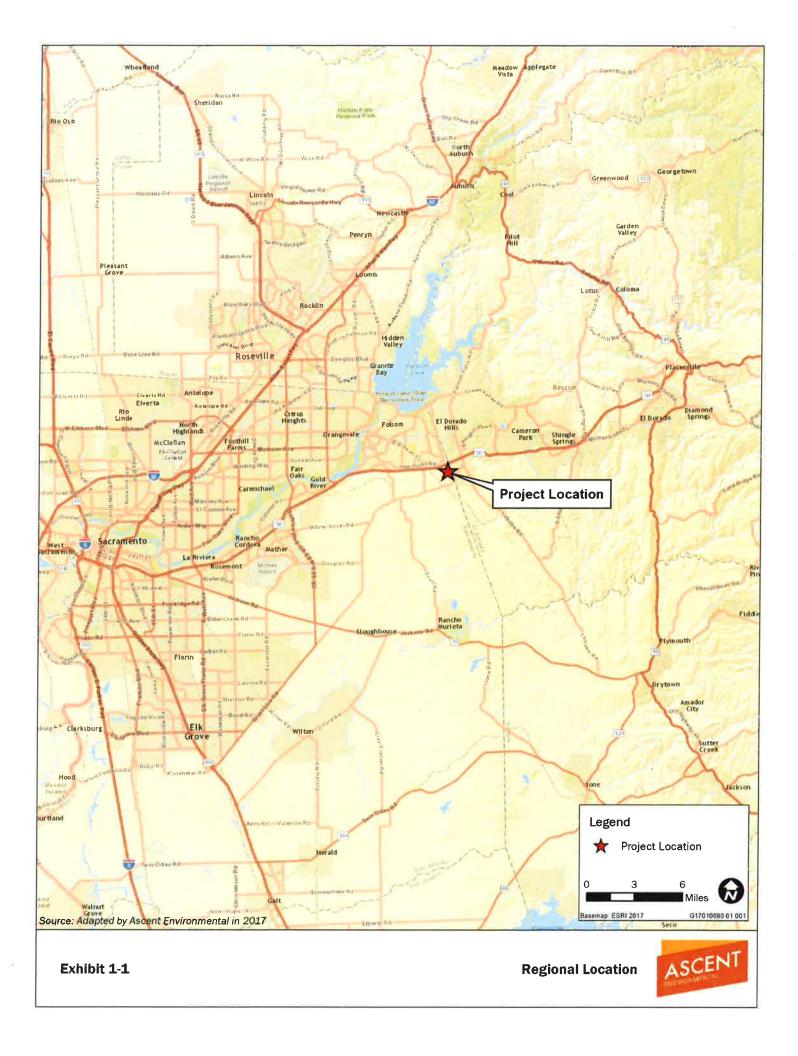
The Folsom City Council approved project-level entitlements for a portion of the Folsom Plan Area Specific Plan (FPASP)¹ known as the Russell Ranch Project in May 2015. The Russell Ranch Project is located south of U.S. Highway 50 (US 50) within the FPASP area (Exhibit 1-1 and Exhibit 1-2).

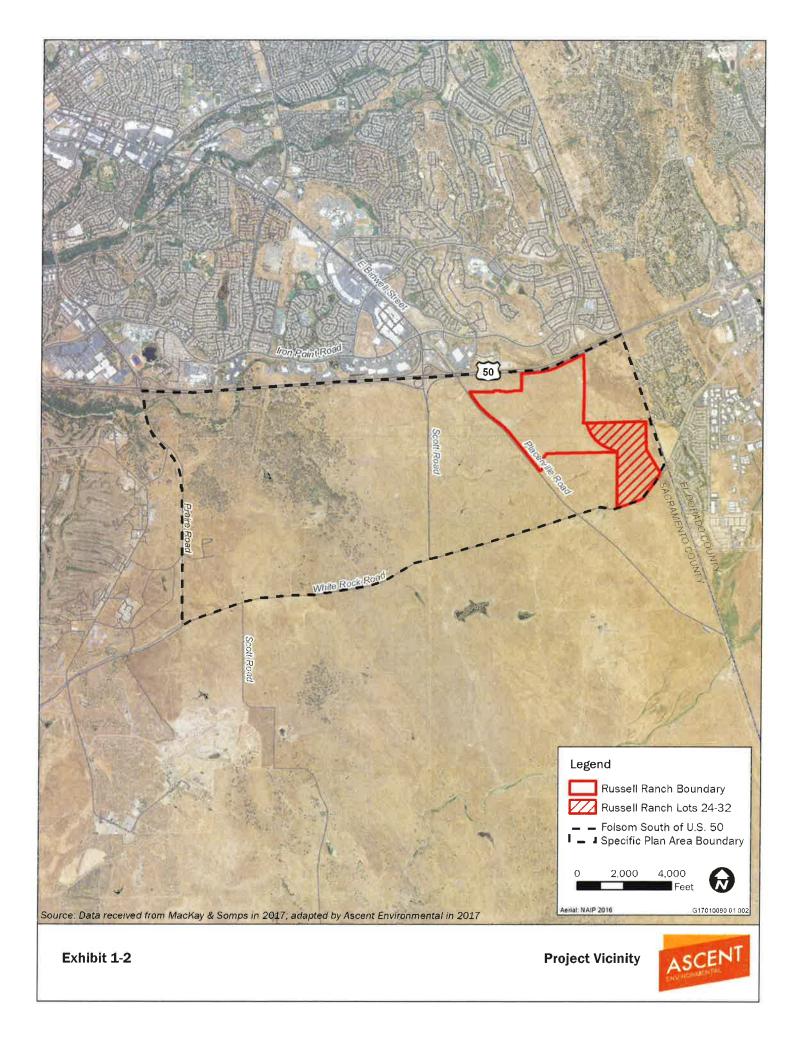
After certifying the Russell Ranch Environmental Impact Report (Russell Ranch EIR), and adopting Findings of Fact and Statement of Overriding Considerations for the 437.6-acre project, the City Council approved general and specific plan amendments, vesting large lot and small lot tentative subdivision maps with conditions of approval, an affordable housing agreement and affordable housing plan, planned development permit and design guidelines, conditions of approval, and an amended and restated development agreement. The City Council later approved an amended vesting large lot and small lot tentative subdivision maps in June 2016, with amended conditions of approval. The approved land use and zoning changes from the May 2015 amendment resulted in a decrease in single family (SF), the addition of new single family high density (SFHD), decrease in multi-family low density (MLD), elimination of multi-family medium density (MMD), elimination of general commercial (GC), and an increase in parks (P), open space (OS), and public/quasi-public (PQP) from the land uses approved in the FPASP. The June 2016 amendment sought only minor changes to the land use plan and included a transfer of 24 units from the Carr Trust property that was acquired by The New Home Company (applicant) for Russell Ranch. The approved lot configurations and phases for the 2015 and 2016 approved entitlements (approved entitlements) are depicted on Exhibit 1-3.

As noted on Exhibit 1-3, the approved entitlements defined the Russell Ranch Project in four phases. Phases 1 and 2 of the approved entitlements would not be changed by the current application. This application is limited to those lots included within what is identified as Phases 3 and 4 on Exhibit 1-3 (Lots 24 through 32). Although the Russell Ranch EIR evaluated the impacts of lots allocated to Phase 4, the City Council deferred approval of a small-lot tentative subdivision map for this phase pending resolution of right-of-way issues with the Capital SouthEast Connector Joint Powers Authority regarding the alignment of the Capital SouthEast Connector along the southern boundary of Russell Ranch at White Rock Road.

The right-of-way issues have been resolved, and this application includes the anticipated vesting small-lot tentative subdivision map for the lots included within Phase 4. In addition, the applicant has continued to evaluate market conditions and home buyer preferences. Based upon this research, the applicant identified unmet market segments within the Folsom, eastern Sacramento County, and El Dorado Hills markets: (1) future homebuyers that are 55 and older, desiring to live in an age-restricted community (active adult) and (2) first-time and other move-down homebuyers that prefer, or are more likely to qualify for the purchase of single-family homes on higher density lots. To attract the active adult market, move-down, and first-time homebuyer market segment, the applicant seeks to convert SF units within Lots 24 through 32 to smaller lots that are within the SFHD range, and to introduce MLD lots. An updated tentative map for Lots 24 through 32 of the Russell Ranch Project, with corresponding general plan and specific plan amendments, are required to accommodate these changes.

The City Council originally approved the FPASP on June 28, 2011 for development of up to 10,210 residential homes with a range of housing types, styles, and densities along with commercial, industrial/office park, and mixed-use land uses, open space, public schools, parks, and supporting infrastructure. The development would be located on approximately 3,514 acres (Resolution No. 8863). The FPASP has been amended as separate owners of portions of the FPASP have brought forward large and small lot maps for consideration, with each proposed amendment subject to its own environmental analysis based upon the scope of amendments presented by an individual project. The environmental analysis for the FPASP is summarized in Section 1.2.







The City is evaluating the project application to determine whether the project would be consistent with the FPASP and approved 2015 and 2016 entitlements and whether and what type of additional environmental review would be required. This analysis considers two previously-certified environmental documents that are applicable to Russell Ranch: (1) the project-level Russell Ranch EIR and (2) program-level Folsom South of U.S. Highway 50 Specific Plan Project EIR/EIS (FPASP EIR/EIS). This environmental checklist has been prepared to evaluate whether: (1) there are substantial changes proposed in the current application that would require major revisions to the previously reviewed and certified Russell Ranch EIR because of the introduction of new significant environmental effects or a substantial increase in the severity of previously identified significant effects; (2) whether circumstances have undergone a substantial change which would require major revisions to the certified Russell Ranch EIR because of the involvement of new significant environmental importance (which was not known and could not have been known with the exercise of reasonable diligence at the time the Russell Ranch EIR was certified) showing that new or substantially more severe environmental impacts would occur compared to that evaluated in the Russell Ranch EIR or the FPASP EIR/EIS (CEQA Guidelines Section 15162(a)(1)(3))

The evaluation then considers, under the same standards, whether there are any changes (and related impacts) caused by the project compared to the FPASP EIR/EIS that were not already addressed by the Russell Ranch EIR.

Based on the outcome of this analysis, additional environmental review through the subsequent review provisions of CEQA for changes to previously reviewed and approved projects may be warranted (CEQA Guidelines Sections 15162 through 15164).

1.2 SUMMARY OF PRIOR ENVIRONMENTAL ANALYSIS

The Russell Ranch Project has received extensive prior environmental review, both through the environmental analysis conducted on the original FPASP and the 2015 project approvals.

The FPASP EIR/EIS (June 2011) included an allocation of 1,119 units to the Russell Ranch Project. The City and the U.S. Army Corps of Engineers (USACE) prepared a joint EIR/EIS for the FPASP that evaluated the environmental impacts associated with development of the entire plan area based on the land use and zoning designations identified in the specific plan. The City was the Lead Agency with respect to preparation of the EIR and USACE was the Lead Agency with respect to preparation of the EIS.

The FPASP EIR/EIS was prepared at the program "first-tier" level of environmental review consistent with the requirements of CEQA Guidelines Sections 15152 and 15168. The program-level analysis considered the broad environmental impacts of the overall specific plan. In addition, the FPASP FEIR/FEIS also included a more detailed analysis of specific topic areas beyond the program level, including: Aesthetics; Cultural Resources; Geology, Soils, Minerals, and Paleontological Resources; Hazards and Hazardous Materials; and Land Use Planning and Agricultural Resources. The FPASP EIR/EIS acknowledged that development of the FPASP area would occur in multiple phases.

In 2015, the City certified the Russell Ranch Project EIR (May 2015). This document included extensive project-level analysis, including aesthetics (emphasizing impacts to the view shed), air quality modeling, biological resources impact assessment, tree survey, cultural resources impact assessment, noise analysis, water usage and availability, and transportation impact analysis. For each topic area, the EIR reviewed the potential impacts associated with the Russell Ranch development and considered whether the existing mitigation that was adopted with the FPASP EIR needed to be updated. In most cases, project-level mitigation was provided but, in some cases, the Russell Ranch EIR incorporated by reference the mitigation from the FPASP EIR. The Russell Ranch EIR (May 2015) evaluated impacts for 879 units, and mitigation measures were included based upon this unit count, which included an allocation of units for what was then identified as Phase 4.

In 2016, the amendments to the vesting large lot and small lot tentative subdivision maps increased the units for the approved entitlements to 903 units. This approval acknowledged the allocation of 51 units to Phase $4.^2$

As noted above, the Approved Entitlements, the impacts of which were evaluated in the Russell Ranch FEIR, included a General Plan Amendment (GPA), Specific Plan Amendment (SPA), Large-Lot and Small-Lot Vesting Tentative Subdivision Maps, planned development permit and design guidelines, conditions of approval, affordable housing plan and amendment to the development agreement.

Table 1-1 shows the number of units approved for Russell Ranch when the FPASP was adopted, and when Russell Ranch was amended in 2015 and 2016. The table also shows the proposed number of units to provide an overview of what was approved previously in comparison to what is requested now.

² The City Council made a finding in Resolution No. 9783 that no additional environmental analysis was required for the approval of these amendments because none of the requirements for subsequent environmental analysis (as described in the text, above) existed under CEQA Guideline 15162. The lot count identified above also included the transfer of lots from an adjacent property (known as Carr Trust) pursuant to a lot line adjustment. These lots were included in the original FPASP EIR/EIS and did not require further environmental review.

-
5
ā
E
=
5
Ξ.
>
ш
±
5
8
Š
\leq
10

0	>
Ŧ	ξ.
2	ś.
÷	5
9	5
÷	2
드	Ξ.

Land Use Gross Area (Acres) Dwelling Projected Acres Projected Area (Acres) Cross Area (Acres) Dwelling Acres Projected Acres Projected Area (Acres) Projected Acres Proi Proi Projected A	VILICING NOTO ALING TOTO	Proposed Amendment 2018	DIMENT 2018	Change	Change from 2011 to 2018	1 to 2018
mited and and and and and and family (SF) 191.5 57.4 1.616 104.8 297. 86.7 316 Family High 0 0 0 97.5 468 136.7 102.4 473 Family High 0 0 0 0 0.5 468 136.7 102.4 473 Family High 0 0 0 0 0 0 0 0 0 (SFHD)- 0.0 0	elling Projected nits Population ¹	Gross Dwelling Area Units (Acres)	Projected Population ¹	Gross D Area (Acres)	Dwelling Units	Projected Population ¹
Family (SF)191.557.41.676104.829786798.5316Family High00097.54681.3671.02.4473Family High00000000Y (SFHD) -0.00000000Family High00000000Y (SFHD) -0.00000000Y (SFHD) -0.00000000Y (SFHD) -0.00000000Ault17.516331611.413826811.4114Y (MLD)17.516331611.413826811.4114Y (MLD)22.24067880.000000Y (MLD)22.24067880.000000Y (MD)22.24067880.000000Y (MD)22.24067880.000000Y (MD)22.240678821.3790321.3790321.37Y (MD)22.240678821.3790321.3421.3421.3421.34Y (MD)59.555555555						
Family High (SFHD)00097.54681367102.447373Family High (SFHD)-0.0000.000000Family High (SFHD)-0.0000.0000000Family High (SFHD)-0.00000000000Family High (SHD)-0.00000000000Adult (SHD)17.516331611.413826811.4114114V(MUD) (MUD)2224067880.0000000Adult2224067880.0213.79032562212.39031V(MUD)2221.432.780213.79032.502212.39031Adult2221.432.780213.79032.502212.39031Adult2221.432.780213.79032.502212.39031Adult2221.432.780213.79032.502212.39031Adult2321.432.780213.79032.502212.39031Adult59.55.51.432.661.432.661.4412Adult6.5.51.43 </td <td>_</td> <td>64.6 224</td> <td>654</td> <td>-126.9</td> <td>-350</td> <td>-1,022</td>	_	64.6 224	654	-126.9	-350	-1,022
Family High V(SFHD)- 0.0 0		81.7 363	1060	81.7	363	1,060
Family High v(SFHD)- Adutt0.0000.00000Adutt Adutt17.516.331611.413826811.4114Adutt Adutt22.24067880.000000Y(MLD)22.24067880.0000.0000Y(MLD)22.24067880.0000000Y(MLD)22.24067880.0000000Y(MD)22.24067880.0000000Al Residential231.21.1432.780213.790325.02212.39030Al Residential59.57.190327.190327.190300Al Residential59.57.190327.190327.19037Al Connercial59.57.190327.19037.122Public6.57.12.79037.12222Public6.57.17.127.1222Public6.57.122222222Public6.57.1222222 <td></td> <td>2.2 0</td> <td>0</td> <td>2.2</td> <td>0</td> <td>0</td>		2.2 0	0	2.2	0	0
amily Low (MLD)17.516331611.413826811.4114amily Medium (MLD)22.24067880.000000amily Medium (MMD)22.24067880.0000000v (MMD) (MMD)22.24067880.0000000al Residential231.21.1432.780213.79032.502212.39030al Commercial59.5••0.0•0•0000bublic6.5••0.0•7.1•7.1••0bublic6.5••7.1•*7.1••*0bublic6.5••7.1•*7.1****bublic6.5••5.2•*7.1*****bublic6.5••7.1**7.1*** </td <td></td> <td>41.7 208</td> <td>416</td> <td>41.7</td> <td>208</td> <td>416</td>		41.7 208	416	41.7	208	416
amily Medium (MMD)22.24067880.000000y (MMD)23.121,1432,780213.79032,502212.39037al Residential231.21,1432,780213.79032,502212.39037al Commercial59.50.00.07.190377bl Commercial59.50.05.20.07.17.177br bublic6.57.110.110.110.110.110.110.110.1brace (OS)0.049.910.1112.810.1106.8106.8106.8brace (OS)103.2103.2103.2112.8112.8106.8106.8106.8106.8currention25.425.425.413.113.113.113.113.1		23.8 232	450	6.3	69	134
all Residential 231.2 1,143 2,780 213.7 903 212.3 903 <td></td> <td>0.0</td> <td>0</td> <td>-22.2</td> <td>406</td> <td>-788</td>		0.0	0	-22.2	406	-788
I Commercial 59.5 • 0.0 • 0.0 • Public 6.5 • • 5.2 • 5.2 • • • Public 6.5 • • 7.1 • 7.1 • • • Private 0.0 • 7.1 • 7.1 •		214.0 1,027	2,580	-17.2	116	-200
Public 6.5 · 5.2 · 5.2 · 5.2 · <	л. Ю	. 0.0		-59.5	a	ų
Private 0.0 - 7.1 - 7.1 - - Space (OS) 0.0 - 49.9 - 57.3 - - Space (OS) 0.0 - 49.9 - 57.3 - - space (OS) 103.2 - 112.8 - 106.8 - - re "W" 103.2 - 112.8 - 106.8 - - Oussi-Public 11.8 - 13.1 - 13.8 - - Oussi-Public 11.8 - 35.4 - 35.1 - -		5.2		-1.3	3	Ę.
bpace (OS) 0.0 - 49.9 - 57.3 - - ppace (OS) 103.2 - 112.8 - 106.8 - 106.8 - 100.8 - -		7.1	,	7.1	ĝ	33
103.2 • 112.8 • 106.8 • 11.8 • 13.1 • 13.8 • 25.4 • 35.8 • 35.1 •	2.05	49.9		49.9	÷	8
11.8 - 13.1 - 13.8 - 25.4 - 35.8 - 35.1 -	at a	106.8	•	3.6	×	8
25.4 35.8 35.1 35.1	122	13.8	e	2.0	÷	ŝ.
		40.8	×	15.4	â	8
Total Russell Ranch 437.6 1,143 2,780 437.6 903 2,525 437.6 903 2,525	03 2,525	437.6 1,027	2,580	0.0	-116	-200
Notes: ¹ Population calculated using 2.92 persons per single family unit, 1.94 persons per multi-family unit, and 2.0 persons per age-restricted unit (Abbas Metzker, pers.comm., 2018).	er age-restricted unit (Abb	as Metzker, pers.com	m., 2018).			

City of Folsom Russell Ranch Lots 24-32 Environmental Review

1-7

Introduction

Ascent Environmental

This page intentionally left blank.

City of Folsom Russell Ranch Lots 24-32 Environmental Review

2 PROJECT DESCRIPTION

2.1 **PROJECT OVERVIEW**

The applicant seeks to (1) obtain approval of a small-lot vesting tentative subdivision map for the prior Phase 4; and (2) an amendment of a portion of the approved small-lot vesting tentative subdivision map for the prior Phase 3. These two phases are now collectively called Lots 24 through 32 on Russell Ranch Large Lot Final Map (PN 16-122), filed on September 21, 2017 in Book 398, Page 1 in the Office of the Sacramento County Recorder (Document No. 201709210431). The currently proposed GPA, SPA, and Large-Lot and Small-Lot Vesting Tentative Subdivision Maps (project) would modify the approved Russell Ranch entitlements approved in 2015 and 2016 by increasing the unit count and density allocations within Lots 24 through 32.

2.2 PROJECT LOCATION

The Russell Ranch project area is located within the FPASP area within the City of Folsom, south of US 50 and north of White Rock Road, between Prairie City Road and the El Dorado County line (Exhibit 1-1). Lots 24 through 32 of the Russell Ranch project area are located along the southeastern boundary of the FPASP area, south of US 50, immediately west of the Folsom Heights development and east of Placerville Road (Exhibit 1-2).

2.3 EXISTING SETTING

The project area is in the process of being developed with backbone infrastructure, including roadways and utilities. It was previously grassland, used for cattle grazing. Developed land north of the project area consists of large residential and commercial developments. The topography of the area consists of gently rolling hills.

2.4 PROJECT OBJECTIVES

As shown below, project objectives from the Russell Ranch EIR were developed by the applicant and continue to be relevant to Lots 24 through 32, as well as Russell Ranch in general:

- 1. Provide for a mix of private and public land uses, balanced with active and passive recreational and open space that integrates housing with increased public open spaces, enhances the regional recreational trail network, provides for an active public park area as well as a private recreational facility, and provides for an elementary school facility site consistent with the FPASP, and all in an overall design consistent with Folsom design standards and Smart Growth Principles to the extent feasible.
- 2. Create a residential community in an area within the SACOG Blueprint for regional planned growth that provides for a range of lot sizes and home types that will accommodate choices for various age and income demographics within the FPASP area south of US 50.
- 3. Develop a residential hillside community that will allow for lower density development that integrates new homes on the hillside in a manner that blends into the natural surroundings, and preserves and increases natural resource and open space areas.

- Accommodate projected regional growth in a location contemplated by the SACOG Blueprint, and which is adjacent to existing and planned infrastructure, urban services, transportation corridors, and major employment centers within the FPASP south of US 50.
- 5. Place residential uses near existing jobs and services to reduce vehicle miles traveled.
- 6. Create pedestrian-friendly development that promotes and enhances opportunities for non-motorized transportation including bicycling, jogging, and walking via designated bike lanes and/or a pedestrian friendly trail system.
- 7. Design a residential community that promotes social and community connectivity by providing pedestrian linkages within the project site from neighborhood to neighborhood, to active park spaces, through passive open space areas and connection to future planned areas within the FPASP and other areas within the City of Folsom located north of US 50.

The following objectives were added for the current application:

- 8. Obtain approval of a vesting small-lot tentative subdivision map for the prior Phase 4 area, as contemplated by the approved entitlements and provided for in Amendment No. 1 to the First Amended and Restated Development Agreement between the City of Folsom and TNHC Russell Ranch, LLC Relative to the Russell Ranch Project.
- 9. Modify the approved land use plan and densities within the FPASP to allow for active adult and higher density units to meet unmet market demand in the local housing market.

2.5 SUMMARY OF PROJECT

The project (Lots 24 through 32) is a subset of the overall Russell Ranch development. No changes are proposed to other portions of the Russell Ranch development and those areas will retain the design commitments of single-loaded streets, views, and a range of housing options from court homes to executive style housing.

Lots 24 through 32 are comprised of 135.1 acres. The project would retain the originally-intended residential community character, quality, and design commitments of single-loaded streets on the west side of the future Empire Ranch Road in the SFHD area. The proposed entitlements would also create a new gated active-adult community with an additional private clubhouse on the east side of Empire Ranch Road. The proposed entitlements would be located within the approved development footprint for the Russell Ranch development.

2.5.1 Land Use Summary

As shown in Table 1-1, the 2011 FPASP originally allocated 1,119 units to the Russell Ranch development area, which was the number of units analyzed in the FPASP EIR/EIS. The Russell Ranch Project EIR (May 2015) analyzed impacts for 879 units proposed at that time, a reduction of 240 units. In 2016, changes to the vesting large-lot and small-lot tentative subdivision maps increased the units for Russell Ranch to 903 units (through a density transfer of 24 units from a portion of the Carr Trust property that was acquired by Russell Ranch). The project area comprises 135.1 acres of the 437.6-acre Russell Ranch development area, and is currently planned for 265 units (Table 2-1). The project would increase the unit count by 124 dwelling units within this area; removing 92 SF units and constructing an additional 98 SFHD units and 118 MLD units (Table 2-2).

Land Use	Gross Area (Acres)	% of Site	Density Range (du/ac)	DU	Projected Population ¹
Residential					
Single Family (SF)	33.9	25.1	1 to 4	92	269
Single Family High Density (SFHD)	38.2	28.3	4 to 7	173	505
Single Family High Density (SFHD) – Private Recreation	0	0	4 to 7	0	0
Single Family High Density (SFHD) – Active Adult	0	0	4 to 7	0	0
Multi-Family Low Density (MLD)	0.0	0	7 to 12	0	0
Subtotal Residential	72.1	53.4		265	774
Open Space					4
Open Space-Slope (OS)	11.3	8.4	-	. :	24
Open Space-Measure "W" (OS)	40.9	30.3	ii	:#:	
Circulation and Miscellaneous					
Lift Station (PQP)	0.1	<0.01			-
Major Circulation	10.7	7.9		-	
Total Russell Ranch Lots 24 through 32	135.1	100		265	774

 Table 2-1
 Adopted FPASP Land Use Summary of Russell Ranch Lots 24 through 32 Area, as amended May 2016

As shown in Table 2-3, the project would result in minor adjustments in acreage between land uses, but would not affect acreages in the project area previously approved for parks, schools, and "Measure W" open space. The proposed entitlements would increase the total unit count by 124 units, for a total of 1,027 units for the overall Russell Ranch development and 389 in the project area. While the unit count is proposed to increase by 124 units, this increase is still below the total original dwelling unit allocation adopted in the FPASP, which allocated 1,143 units to Russell Ranch (including the allocation of 24 units transferred from the Carr property, as explained above). The proposed allocation (1,027 units) is 116 units less than the 1,143 units allocated in 2011 to the Russell Ranch project and the portion of the Carr Trust property added to Russell Ranch by the boundary line adjustment in 2016.

Table 2-2 F	roposed Russell Ranch	Lots 24 through 3	2			
La	and Use	Gross Area (Acres)	% of Site	Density Range (du/ac)	DU	Projected Population
Residential						
Single Family (SF)		0.0	0.0	1 to 4	0	0
Single Family High Dens	ity (SFHD)	17.5	12.8	4 to 7	63	184
Single Family High Dens	ity (SFHD)-Private Recreation	2.2	1.6	-	щ÷.	
Single Family High Dens	ity (SFHD) – Active Adult	41.7	31.3	4 to 7	208	416
Multi-Family Low Density	/ (MLD)	12.4	8.8	7 to 12	118	229
Subtotal Residential		73.8	54.6	# 1	389	829
Open Space						
Open Space-Slope (OS)		3.9	2.9		-	=:
Open Space-Measure "V	V" (OS)	40.9	30.3			
Circulation and Miscella	aneous					
Lift Station (PQP)		0.1	< 0.01			
Major Circulation		16.4	12.2	-	-	=
Total Russell Ranch Lots	24 through 32	135.1	100	-	389	829

Notes: ¹ Population calculated using 2.92 persons per single family unit and 1.94 persons per multifamily unit (City of Folsom 2011). Population in age-restricted units was calculated using 2.0 persons (Abbas Metzker, pers.comm., 2018).

Land Use	Gross Area (Acres)	Dwelling Units	Projected Population (persons)
Single Family (SF)	-33.9	-92	-269
Single Family High Density (SFHD)	-20.7	-110	-321
Single Family High Density (SFHD)-Private Recreation	2.2	0	0
Single Family High Density (SFHD) – Active Adult	41.7	208	416
Multi-Family Low Density (MLD)	12.4	118	229
Subtotal Residential	1.7	124	8
Open Space-Slope (OS)	-7.4	H)	-
Open Space-Measure "W" (OS)	0	2 13	-
Lift Station (PQP)	0	= 1	
Major Circulation	5.7	÷	-
Total Russell Ranch Lots 24 through 32	0	124	55

Table 2-3 Summary of Changes Associated with Lots 24 th	through 32
---	------------

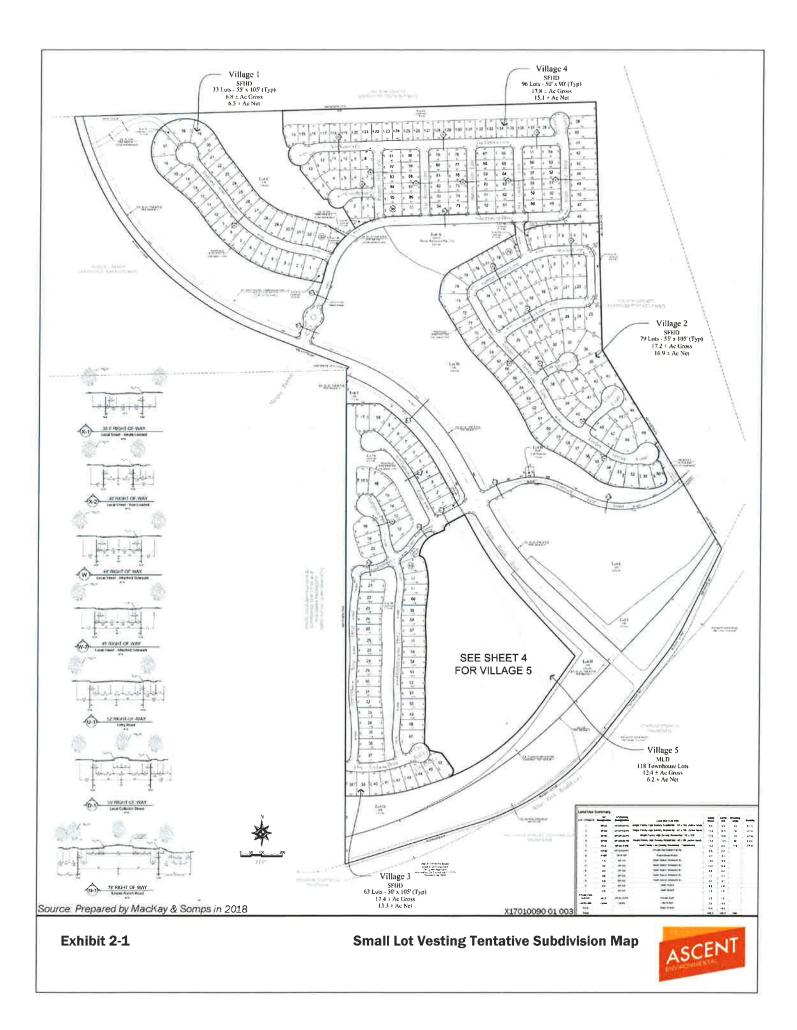
As shown on Exhibit 2-1, the project site would be developed in five villages. Villages 1, 2, and 4 would be part of an age-restricted active adult community, Village 3 would contain market-rate single-family homes, and Village 5 would contain townhomes. The projected population under the original 2011 FPASP allocation was estimated at 1,067 persons, whereas the population under the approved entitlements was estimated at 774 persons (Table 2-2). The projected population for Russell Ranch if this project is approved would be 829 persons. This is 200 fewer people than under the original 2011 FPASP, and 55 more people than the approved entitlements (Tables 1-1 and 2-3).

2.5.2 Open Space and Recreation

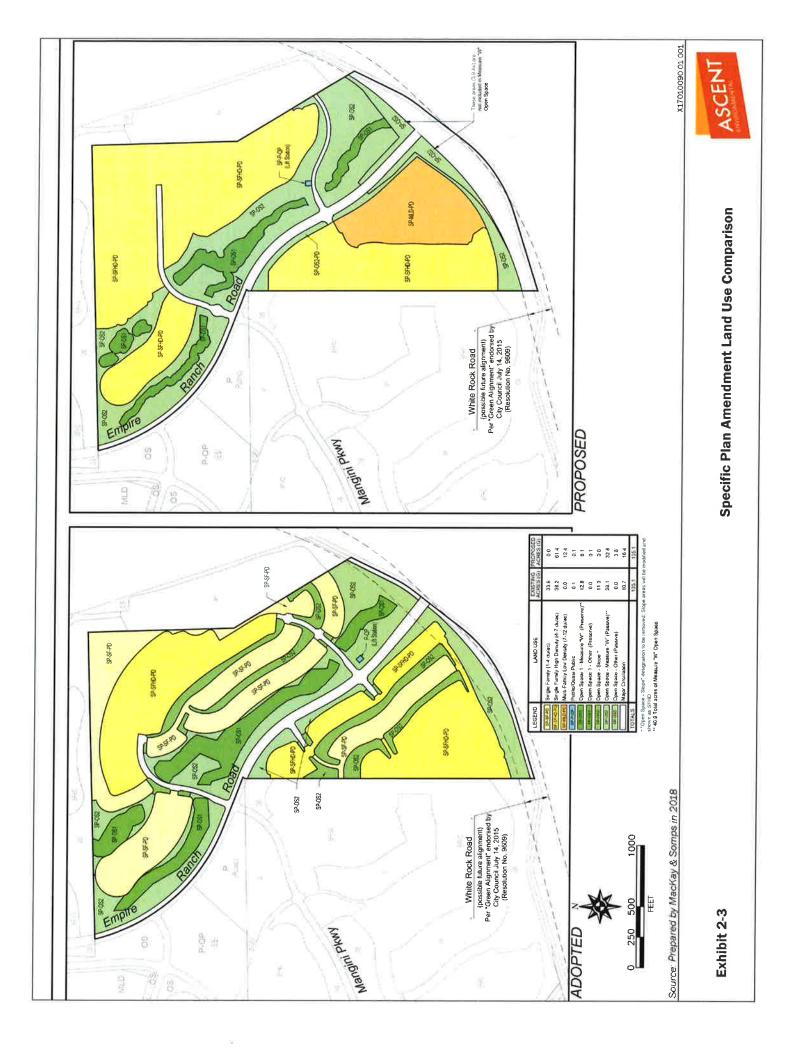
As shown in Table 2-3, and Exhibits 2-2 and 2-3, the proposed entitlements would not result in a change to "Measure W" OS acreage³. Consistent with the FPASP, Quimby park dedication requirements are satisfied by parks located throughout the entire FPASP area, with the project contributing its fair share through dedication within the project and an in-lieu fee. Pursuant to the approved entitlements, the applicant would satisfy its total project requirement through dedication of a 5.2-acre park that has been reserved and an in-lieu fee, consistent with FPASP requirements.

As part of the proposed entitlements, the applicant proposes an additional 2.2-acre area (east of Empire Ranch Road) for a private recreation facility that would serve the new active-adult community and a 0.7-acre private park (west of Empire Ranch Road) that would serve the new townhomes within the MLD land use (see Exhibits 2-2 and 2-3). As shown in Table 2-3, the addition of a new private recreation facility and private park results in an increase in private recreation amenities as compared to the Approved Entitlements.

³ In 2004, the City of Folsom's residents voted in favor of Measure W, an amendment to the City Charter regarding local control of the FPASP area. Among others, Measure W required 30 percent of the FPASP area to be maintained as natural open space to preserve oak woodlands and sensitive habitat areas.







2.5.3 Development Agreement

The entire Russell Ranch property is covered by Amendment No. 1 to the First Amended and Restated Development Agreement by and between the City of Folsom and TNHC Russell Ranch LLC Relative to the Russell Ranch Project. The proposed amendment to the Development Agreement related to Lots 24 through 32, only, and would be to incorporate the revised maps and related entitlements within the scope of the Development Agreement, to the extent determined necessary through consultation with the City Attorney and the applicant's legal counsel.

2.6 REQUIRED DISCRETIONARY ACTIONS

The applicant is requesting entitlements to enable development of an active-adult community east of Empire Ranch Road and accommodate MLD homes west of Empire Ranch Road (Exhibits 2-2 and 2-3). The requested entitlements include:

- ▲ Large-Lot (Exhibit 2-4) and Small-Lot Vesting Tentative Subdivision Maps (Exhibits 2-1 and 2-5);
- ▲ General Plan Amendment (Exhibit 2-3);
- ▲ Specific Plan Amendment (Exhibit 2-4);
- Planned Development (PD) Amendment; and
- ▲ Development Agreement Amendment.

2.6.1 Lead Agency

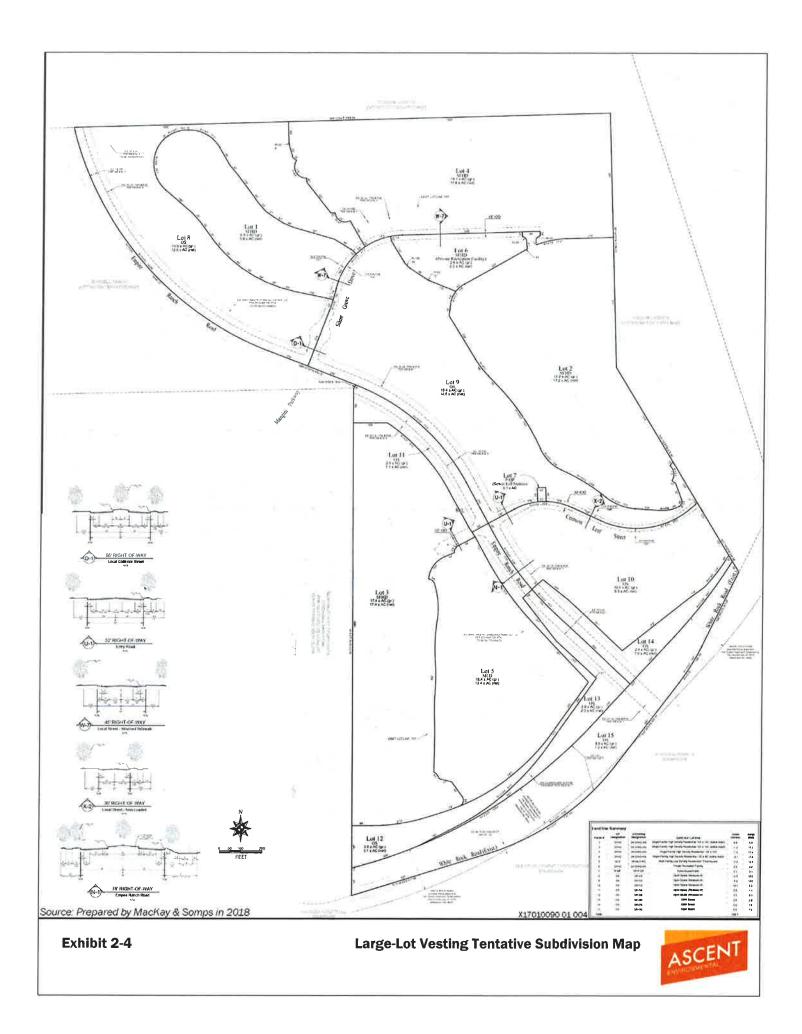
Table 2-4, below, shows the anticipated entitlements, approvals, and permits needed to develop the project as it moves forward through the entitlement process. It should be noted that if the addendum is approved, no physical development different from that allowed by the approved entitlements would commence until such time the applicant secures all entitlements noted below.

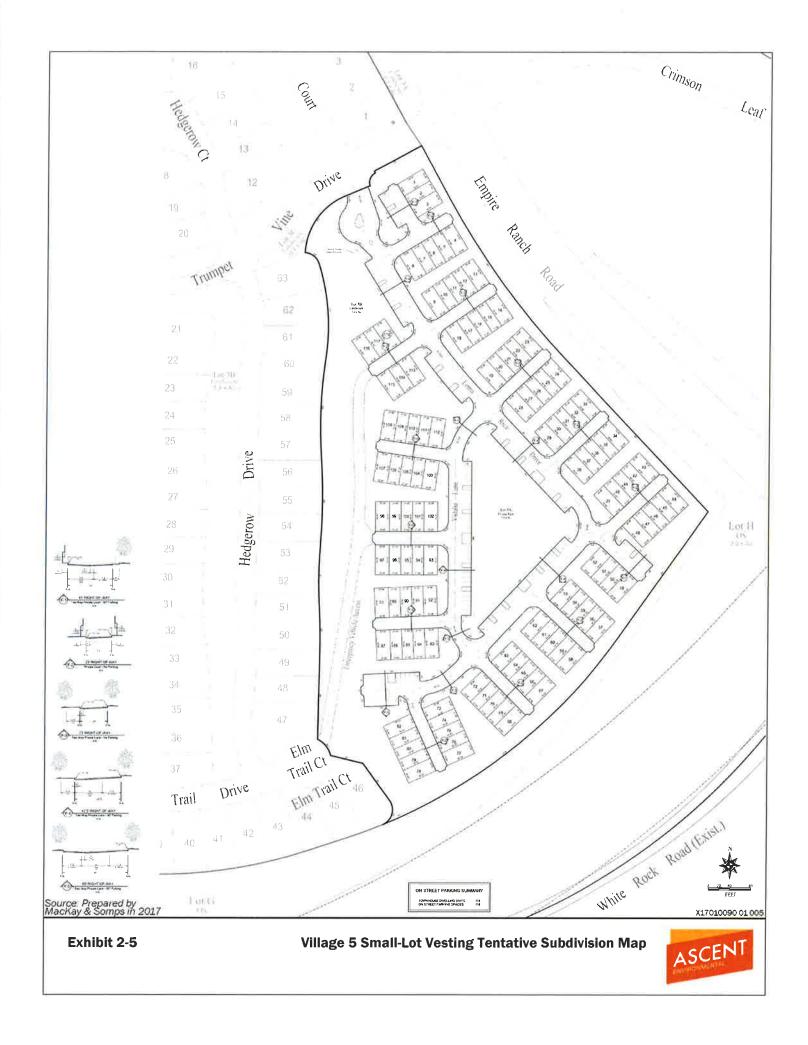
Table 2-4 Entitlements, Approvals and Permits

Entitlement/Approval or Permit Needed	Agency		
Large-Lot Vesting Tentative Subdivision Map	Folsom City Council		
Small-Lot Vesting Tentative Subdivision Map	Folsom City Council		
Development Agreement, Amendment No. 2	Folsom City Council		
Grading Permit	City of Folsom Engineer		

2.6.2 Responsible Agencies

In addition to the list of entitlements, approvals, and/or permits identified in Table 2-4 above that must be obtained from the City of Folsom, the following approvals, consultations, and/or permits may be required from other agencies prior to physical development of the site. However, none of the entitlements listed below would be required prior to consideration of this addendum. Where permits have been obtained or progress made, it is noted in specific resources chapters of this document.





FEDERAL ACTIONS/PERMITS

- ▲ U.S. Army Corps of Engineers: Department of the Army permit under Section 404 of the Clean Water Act ("CWA") for discharges of dredge or fill material into waters of the U.S.
- Consultation for impacts on cultural resources pursuant to Section 106 of the National Historic Preservation Act.
- ▲ U.S. Environmental Protection Agency: concurrence with Section 404 CWA permit.
- U.S. Fish and Wildlife Service: Consultation and issuance of incidental-take authorization for the take of federally listed endangered and threatened species pursuant to Section 7 of the Endangered Species Act ("ESA").

STATE ACTIONS/PERMITS

- California Department of Fish and Wildlife, Sacramento Valley—Central Sierra Region: California Endangered Species Act consultation and issuance of take authorization (if needed) (California Fish and Game Code Section 2081), streambed alteration agreement (California Fish and Game Code Section 1602), and protection of raptors (California Fish and Game Code Section 3503.5).
- California Department of Transportation: encroachment permits; approval of landscaping plans and specifications for landscape corridor adjacent to US 50.
- Central Valley Regional Water Quality Control Board (Region 5): National Pollutant Discharge Elimination System (NPDES) construction stormwater permit (Notice of Intent to proceed under General Construction Permit) for disturbance of more than 1 acre; discharge permit for stormwater; general order for dewatering; and Section 401 Clean Water Act ("CWA") certification or waste discharge requirements; CWA, Section 401 Water Quality Certification; NPDES permit coverage for hydrostatic testing of pipeline (coverage expected under General Order for Low Threat Discharges to Surface Water).
- State Historic Preservation Officer (SHPO): approval of a Programmatic Agreement and/or MOU for Section 106 compliance with the National Historic Preservation Act.
- California Department of Public Health: approval of an amendment to the City's Public Water System Permit.

REGIONAL AND LOCAL ACTIONS/PERMITS

- Sacramento Metropolitan Air Quality Management District: authority to construct (for devices that emit air pollutants), health risk assessment, and Air Quality Management Plan consistency determination.
- Sacramento County: approval of roadway encroachment permit for pipeline construction, rezoning, use permit, and approval of grading permit.
- City of Folsom: roadway encroachment permit for pipeline construction, tree removal permit (if needed), rezoning, and use permit.

This page intentionally left blank.

3 SUPPLEMENTAL ENVIRONMENTAL REVIEW CHECKLIST INSTRUCTIONS

3.1 EXPLANATION OF CHECKLIST EVALUATION CATEGORIES

The purpose of this checklist is to evaluate the categories in terms of any "changed condition" (i.e., changed circumstances, project changes, or new information of substantial importance) that may result in environmental impact significance conclusions different from those found in the Russell Ranch EIR. For the discussion that follows, the FPASP EIR/EIS and the Backbone MND is also referenced as the Russell Ranch EIR because the Russell Ranch EIR incorporated by reference applicable portions of the FPASP EIR/EIS and the Backbone MND. The row titles of the checklist include the full range of environmental topics, as presented in Appendix G of the State CEQA Guidelines. The column titles of the checklist have been modified from the Appendix G presentation to help answer the questions to be addressed pursuant to CEQA Section 21166 and State CEQA Guidelines Section 15162. A "no" answer does not necessarily mean that there are no potential impacts relative to the environmental category, but that there is no change in the condition or status of the impact because it was analyzed and addressed with mitigation measures in the Russell Ranch EIR. For instance, the environmental categories might be answered with a "no" in the checklist because the impacts associated with the project were adequately addressed in the Russell Ranch EIR, and the environmental impact significance conclusions of the Russell Ranch EIR remain applicable. The purpose of each column of the checklist is described below.

3.1.1 Where Topic⁴ was Analyzed

This column provides a cross-reference to the pages of the Russell Ranch EIR or FPASP EIR/EIS where information and analysis may be found relative to the environmental issue listed under each topic.

3.1.2 Do Proposed Changes Involve New Significant Impacts?

The significance of the changes proposed to the approved FPASP, as it is described and thereafter amended in the certified Russell Ranch EIR, is indicated in the columns to the right of the environmental issues.

3.1.3 Any new Circumstances Involving New or Substantially More Severe Significant Impacts?

Pursuant to Section 15162(a)(2) of the CEQA Guidelines, this column indicates whether there have been changes to the project site or the vicinity (circumstances under which the project is undertaken) that have occurred subsequent to the prior environmental documents, which would result in the current project having new significant environmental impacts that were not considered in the prior environmental documents or having substantial increases in the severity of previously identified significant impacts.

⁴ Traditionally, this is stated as "Where Impact was Analyzed", however, this could be confusing to some readers. The use of the word "impact" doesn't indicate that the topic had a significant impact on the environment. In this context, the word "impact" indicates an environmental topic for which CEQA provides a question on whether a significant impact may occur (Appendix G of the CEQA Guidelines). Therefore, "topic" is used in the checklist.

3.1.4 Any New Information Requiring New Analysis or Verification?

Pursuant to Section 15162(a)(3)(A-D) of the CEOA Guidelines, this column indicates whether new information of substantial importance which was not known and could not have been known with the exercise of reasonable diligence at the time the previous environmental documents were certified as complete is available, requiring an update to the analysis of the previous environmental documents to verify that the environmental conclusions and mitigation measures remain valid. If the new information shows that: (A) the project will have one or more significant effects not discussed in the prior environmental documents; or (B) that significant effects previously examined will be substantially more severe than shown in the prior environmental documents; or (C) that mitigation measures or alternatives previously found not to be feasible would in fact be feasible and would substantially reduce one or more significant effects or the project, but the project proponents decline to adopt the mitigation measure or alternative; or (D) that mitigation measures or alternatives which are considerably different from those analyzed in the prior environmental documents would substantially reduce one or more significant effects on the environment, but the project proponents decline to adopt the mitigation measure or alternative, the question would be answered "yes" requiring the preparation of a subsequent EIR or supplement to the EIR. However, if the additional analysis completed as part of this Environmental Checklist Review finds that the conclusions of the prior environmental documents remain the same and no new significant impacts are identified, or identified significant environmental impacts are not found to be substantially more severe, the question would be answered "no" and no additional EIR documentation (supplement to the EIR or subsequent EIR) would be required.

Notably, where the only basis for preparing a subsequent EIR or a supplement to an EIR is a new significant impact or a substantial increase in the severity of a previously identified impact, the need for the new EIR can be avoided if the project applicant agrees to one or more mitigation measures that can reduce the significant effect(s) at issue to less than significant levels. (See *River Valley Preservation Project v. Metropolitan Transit Development Board* (1995) 37 Cal.App.4th 154, 168.)

3.1.5 Do Prior Environmental Documents Mitigations Address/Resolve Impacts?

This column indicates whether the prior environmental documents and adopted CEQA Findings provide mitigation measures to address effects in the related impact category. In some cases, the mitigation measures have already been implemented. A "yes" response will be provided in either instance. If "NA" is indicated, this Environmental Checklist Review concludes that there was no impact, or the impact was less-than-significant and, therefore, no mitigation measures are needed.

3.2 DISCUSSION AND MITIGATION SECTIONS

3.2.1 Discussion

A discussion of the elements of the checklist is provided under each environmental category to clarify the answers. The discussion provides information about the particular environmental issue, how the project relates to the issue, and the status of any mitigation that may be required or that has already been implemented.

3.2.2 Mitigation Measures

Applicable mitigation measures from the prior environmental review that would apply to the proposed amendment are listed under each environmental category. New mitigation measures are included, if needed.

3.2.3 Conclusions

A discussion of the conclusion relating to the need for additional environmental documentation is contained in each section.

3.2.4 Acronyms Used in Checklist Tables

Acronyms used in the Environmental Checklist tables and discussions include:

EIR	Environmental Impact Report
EIR/EIS	Environmental Impact Report/Environmental Impact Statement
MM	Mitigation Measure
NA	not applicable
RR	Russell Ranch

This page intentionally left blank.

4 ENVIRONMENTAL CHECKLIST

4.1 **AESTHETICS**

	Environmental Issue Area	Where Topic Was Analyzed in the RR EIR or FPASP EIR/EIS	Do Any New Circumstances Involve New or Substantially More Severe Significant Impacts?	Any New Information Requiring New Analysis or Verification?	Do Prior Environmental Documents Mitigations Address/Resolve Impacts?
1.	Aesthetics. Would the project:				
a.	Have a substantial adverse effect on a scenic vista?	RR EIR Setting 4.1-3 to 4.1-12 Impact 4.1-1 FPASP EIR/EIS Setting pp. 3A.1-2 to 3A.1-22 Impact 3A.1-1	No	No	Yes, but impact still remains significant and unavoidable
b.	Substantially damage scenic resources, including but not limited to, trees, rock outcroppings, and historic buildings within a state scenic highway?	RR EIR Setting p. 4.0- 2 FPASP EIR/EIS Setting p. 3A.1-26 Impact 3A.1-2	No	No	Yes
c.	Substantially degrade the existing visual character or quality of the site and its surroundings?	RR EIR Setting 4.1-1 to 4.1-12 Impact 4.1-1 FPASP EIR/EIS Setting pp. 3A.1-1 to 3A.1-20 Impacts 3A.1-3 and 3A.1-4	No	No	Yes, but impact still remains significant and unavoidable
d.	Create a new source of substantial light or glare which would adversely affect day or nighttime views in the area?	RR EIR Setting 4.1-1 to 4.1-12 Impact 4.1-2 FPASP EIR/EIS Setting p. 3A.1-22 Impacts 3A.1-5, 3A.1-6	No	No	Yes

4.1.1 Discussion

No substantial change in the environmental and regulatory settings as related to aesthetics, described in the Russell Ranch EIR, Chapter 4.1, Aesthetics, has occurred since certification of the Russell Ranch EIR in 2015. While the current application changes the density and types of housing, it does not constitute a change in circumstances regarding aesthetics because the land uses are still proposed within the range of single-family to medium-density housing types.

The project does not introduce any new or unique visual features that were not analyzed in the Russell Ranch EIR, as the project is still proposed for residential use and maximum building height of the homes would remain as previously proposed (i.e., 35-feet maximum building height). No new circumstances or project changes have occurred nor has any new information been found requiring new analysis or

verification. The overall land use pattern would be consistent with the approved entitlements for Russell Ranch. The project would use the same development footprint and increase the density from what was analyzed in the Russell Ranch EIR.

Mitigation Measures

The following plan-level mitigation measures were referenced in the FPASP EIR/EIS analysis and incorporated by reference into the Russell Ranch EIR and would continue to remain applicable if the project were approved.

▲ Mitigation Measure 3A.1-4: Screen construction staging areas.

The following project-specific mitigation measures were included in the Russell Ranch EIR and would continue to remain applicable if the project were approved:

- Mitigation Measure 4.1-1. Screening and locating staging and material storage to reduce visual impacts
- Mitigation Measure 4.1-2. Lighting Plan

On May 12, 2015, the City of Folsom, as lead agency, adopted Resolution No. 9564 to certify the Final EIR, adopt Findings of Fact, and adopt a Statement of Overriding Considerations. As stated in the Findings of Fact, the Russell Ranch EIR concluded that, Mitigation Measure 4.1-1 would alleviate the impacts to future residents during construction; however, other feasible mitigation measures are not available to reduce impacts associated with the alteration of a scenic vista or degradation of the existing visual character or quality of the project site from project development to a less-than-significant level. The City Council found that specific economic, legal, social, technological, or other considerations, including provision of employment opportunities for highly trained workers make infeasible additional mitigation measures or project alternatives identified in the Final EIR. Therefore, the impact to visual character would remain significant and unavoidable.

The Russell Ranch EIR concluded that, with Mitigation Measure 4.1-2, impacts to light and glare would be reduced to a less-than-significant level.

CONCLUSION

No new circumstances or project changes have occurred nor has any new information been found requiring new analysis or verification. This project would result in similar patterns of development as the previously approved Russell Ranch entitlements; therefore, the impacts would remain the same as what was analyzed in the Russell Ranch EIR. No additional mitigation measures are available to reduce the significant impacts to visual character and scenic vistas. As stated in the adopted Findings of Fact and Statement of Overriding Considerations (May 2015), the City made findings that no feasible mitigation measures are possible to mitigate impacts associated with the alteration of a scenic vista or degradation of the existing visual character or quality of the project site from project development to a less-than-significant level and found that the benefits of the project outweigh the significant and unavoidable impacts due to economic, social, technological, and environmental benefits—general plan consistency, FPASP consistency, inclusion of smart growth principles, and the creation of tax revenue-creating activities. The conclusions of the Russell Ranch EIR remain valid and approval of the project would not result in new or substantially more severe significant impacts to aesthetics.

4.2 AGRICULTURE AND FOREST RESOURCES

	Environmental Issue Area	Where Topic Was Analyzed in the RR EIR or FPASP EIR/EIS	Any New Circumstances Involving New Significant Impacts or Substantially More Severe Impacts?	Any New Information Requiring New Analysis or Verification?	Do Prior Environmental Documents Mitigations Address/Resolve Impacts?
2.	Agriculture and Forestry Resources. Would	d the project:			
a.	Convert Prime Farmland, Unique Farmland, or Farmland of Statewide Importance (Farmland), as shown on the maps prepared pursuant to the Farmland Mapping and Monitoring Program of the California Resources Agency, to non- agricultural use?	RR EIR Appendix C No Impact FPASP EIR/EIS Setting pp. 3A.10-2, 3A.10-5, 3A.10-6 No Impact	No	No	NA
b.	Conflict with existing zoning for agricultural use, or a Williamson Act contract?	RR EIR Appendix C No Impact FPASP EIR/EIS Setting pp. 3A.10-2 to 3A.10- 4, 3A.10-6, 3A.10-7 Impacts 3A.10-3 and 3A.10-4	No	No	NA
C.	Conflict with existing zoning for, or cause rezoning of, forest land (as defined in Public Resources Code section 12220(g)), timberland (as defined by Public Resources Code section 4526), or timberland zoned Timberland Production (as defined by Government Code section 51104(g))?	RR EIR Appendix C No Impact	No	No	NA
d.	Result in the loss of forest land or conversion of forest land to non-forest land?	RR EIR Appendix C No Impact	No	No	NA
e.	Involve other changes in the existing environment which, due to their location or nature, could result in conversion of Farmland, to non-agricultural use or conversion of forest land to non-forest use?	RR EIR Appendix C No Impact	No	No	NA

4.2.1 Discussion

No substantial change in the environmental and regulatory settings related to Agriculture and Forest Resources, described in the Russell Ranch EIR Appendix C, Section II, Agriculture and Forest Resources, has occurred since certification of the Russell Ranch EIR in 2015. While the current application changes the density of residential land uses, it does not change the development footprint. These changes do not constitute a change in circumstances regarding agriculture and forest resources.

The project would not involve converting Prime Farmland, Unique Farmland, or Farmland of Statewide Importance to a non-agricultural use. The project site is not under a Williamson Act contract and is not designated or zoned for agricultural uses. The site does not contain forest land or timberland. The project would use the same development footprint and increase the density from what was analyzed in the Russell Ranch EIR. The project would not change what was previously analyzed regarding agricultural and forestry resources.

Mitigation Measures

None required.

CONCLUSION

No new circumstances have occurred nor has any new information been found requiring new analysis or verification. Therefore, the conclusions of the certified Russell Ranch EIR remain valid and implementation of the project would not result in any new significant impacts associated with agriculture and forest resources.

4.3 AIR QUALITY

	Environmental Issue Area	Where Topic Was Analyzed in the RR EIR or FPASP EIR/EIS	Any New Circumstances Involving New Significant Impacts or Substantially More Severe Impacts?	Any New Information Requiring New Analysis or Verification?	Do Prior Environmental Documents' Mitigations Address/Resolve Impacts?
3.	Air Quality. Would the project:				
a.	Conflict with or obstruct implementation of the applicable air quality plan?	RR EIR Setting pp 4.2- 2 to 4.2-33 Impact 4.2-1 and 4.2- 2 FPASP EIR/EIS Setting pp. 3A.2-10 to 3A.2- 10; Impact 3A.2-1 and Impact 3A.2-2	No	Yes	Yes, but impact remains significant and unavoidable
b.	Violate any air quality standard or contribute substantially to an existing or projected air quality violation?	RR EIR Setting pp 4.2- 2 to 4.2-33 Impact 4.2-1 and 4.2- 2 FPASP EIR/EIS Setting p. 3A.2-2 to 3A.2-8; Impact 3A.2-1, Impact 3A.2-2, and Impact 3A.2-3	No	Yes	Yes, but impact remains significant and unavoidable
c.	Result in a cumulatively considerable net increase of any criteria pollutant for which the project region is non-attainment under an applicable federal or state ambient air quality standard (including releasing emissions which exceed quantitative thresholds for ozone precursors)?	RR EIR Setting pp 4.2- 2 to 4.2-33 Impact 4.2-1 and 4.2- 2 FPASP EIR/EIS Cumulative analysis on p. 4-22 to 4-23	No	Yes	Yes, but impact remains significant and unavoidable
d.	Expose sensitive receptors to substantial pollutant concentrations?	RR EIR Setting pp 4.2- 2 to 4.2-33 Impact 4.2-3 FPASP EIR/EIS Setting p. 3A.2-7 to 3A.2-10 and 3A.2-20 to 3A.2- 23; Impact 3A.2-4; and Cumulative analysis on p. 4-23 to 4-26	No	Yes	Yes
e.	Create objectionable odors affecting a substantial number of people?	RR EIR Setting pp 4.2- 2 to 4.2-33 Impact 4.2-4 FPASP EIR/EIS Setting p. 3A.2-9; Impact 3A.2-6	No	Yes	Yes

4.3.1 Discussion

No substantial change in the environmental settings related to air quality, described in the Russell Ranch EIR, Chapter 4.2, Air Quality and Climate Change, has occurred since certification of the EIR in 2015. Sacramento County is in nonattainment with respect to the National Ambient Air Quality Standards (NAAQS) and California Ambient Air Quality Standard (CAAQS) for ozone. The County is in nonattainment for the NAAQS for particulate matter with an aerodynamic diameter of 2.5 micrometers or less (PM_{2.5}); and also, nonattainment of the CAAQS for particulate matter with an aerodynamic diameter of 10 micrometers or less (PM₁₀) (Sacramento Metropolitan Air Quality Management District [SMAQMD] 2016). In May 2015, SMAQMD adopted new thresholds of significance for PM_{2.5} and PM₁₀ of 82 pounds per day (lb./day) or 15 tons per year (tpy), and 80 lb./day or 14.6 tpy, respectively (SMAQMD 2015).

The project does not introduce any new air pollution sources or sensitive receptors. The refined land use map and lotting patterns reflect development that is substantially similar to the development assumptions analyzed in the Russell Ranch EIR and FPASP EIR/EIS. The Russell Ranch EIR concluded that air quality impacts would be similar in significance as those analyzed in the FPASP EIR/EIS. Furthermore, the Russell Ranch EIR included a project-specific mitigation measure regarding naturally occurring asbestos (NOA).

During construction of the project, various types of equipment and vehicles would be active on the project site. Construction exhaust emissions would be temporarily generated from use of construction equipment, vegetation clearing and earth movement activities, construction workers' commutes, and construction hauling for the construction period. These activities would require the use of diesel- and gasoline-powered equipment that would generate emissions of criteria air pollutants and toxic air contaminants (primarily diesel PM).

Operational sources of criteria air pollutants would be generated from mobile and stationary sources. Mobile sources such as residential vehicle use would comprise the majority of mobile source emissions. Emissions would also occur from area sources such as natural gas combustion from heating mechanisms, landscape equipment exhaust, and consumer projects (e.g., refrigerants, cleaning products, architectural coatings).

Construction and operational emissions were modeled in both the Russell Ranch EIR and the FPASP EIR/EIS. As discussed in Appendix A and in Section 4.16, Transportation/Traffic of this document, the project would result in fewer daily trips (7,942) than the approved entitlements (8,269). While construction activities for this portion of the Russell Ranch property may be greater under the project than the approved entitlements because of the increase in housing units, overall development intensity would be similar to that approved in the 2011 FPASP. Additionally, the FPASP EIR/EIS accounted for greater construction emissions impacts than currently proposed. Construction activities would occur over a shorter duration and would generate less emissions as compared to the 2011 FPASP because of the reduced level of ground disturbance associated with fewer units.

Although the project would contribute construction- and operational-related emissions to Sacramento County which could result in the violation of an air quality plan or exceedance of an applicable air quality standard, the impacts associated with operational emissions have decreased with the proposed amendments and the project would continue to be subject to the mitigation measures identified and/or refined in the Russell Ranch EIR due to the overall nonattainment status in Sacramento County. No new or substantially more severe air quality impacts would occur. The mitigation measures and overall conclusions of the FPASP EIR/EIS and Russell Ranch EIR remain valid and no additional analysis is required.

Mitigation Measures

The following plan-level mitigation measures were referenced in the FPASP EIR/EIS analysis and incorporated by reference into the Russell Ranch EIR and would continue to remain applicable if the project were approved.

Mitigation Measure 3A.2-1a: Implement Measures to Control Air Pollutant Emissions Generated by Construction of On-Site Elements.

- Mitigation Measure 3A.2-1b: Pay Off-site Mitigation Fee to SMAQMD to Off-Set NO_X Emissions Generated by Construction of On-Site Elements.
- Mitigation Measure 3A.2-1d: Implement SMAQMD's Basic Construction Emission Control Practices during Construction of all Off- site Elements located in Sacramento County.
- Mitigation Measure 3A.2-1f: Implement SMAQMD's Enhanced Exhaust Control Practices during Construction of all Off-site Elements.
- Mitigation Measure 3A.2-1g: Pay Off-site Mitigation Fee to SMAQMD to Off-Set NO_X Emissions Generated by Construction of Off-site Elements.
- Mitigation Measure 3A.2-1h: Analyze and Disclose Projected PM₁₀ Emission Concentrations at Nearby Sensitive Receptors Resulting from Construction of Off-site Elements.
- Mitigation Measure 3A.2-2: Implement All Measures Prescribed by the Air Quality Mitigation Plan to Reduce Operational Air Pollutant Emissions.

The following project-specific mitigation measures were referenced in the Russell Ranch EIR and would continue to remain applicable if the project were approved:

Mitigation Measure 4.2-3: Conduct a field survey of the project site to demonstrate that NOA does not exist on the project site to the satisfaction of SMAQMD. In the case that NOA is found, all soil containing NOA, replace all contaminated areas with clean soils or materials.

The Russell Ranch EIR included a project-level mitigation measure to conduct a field survey for the presence of NOA on the project site that would reduce potential exposure of sensitive receptors to NOA to a less-thansignificant level. As stated in the Findings of Fact (May 2015), Mitigation Measure 3A.2-2 would reduce operational emissions; however, significant and unavoidable impacts would remain. Additional feasible mitigation is not available to reduce the project's emissions to below the applicable thresholds of significance. Therefore, the impact would remain significant and unavoidable. This conclusion would not change with implementation of the project.

CONCLUSION

As required by many of the air quality mitigation measures adopted as part of the FPASP, the Russell Ranch EIR provided additional project-level air quality analysis. Notably, the air quality impacts in the proposed project are less than anticipated with the approved entitlements. Even with this reduction in impacts, feasible mitigation measures in addition to what is required per the FPASP EIR/EIS/Russell Ranch EIR and the FPASP OAQMP do not exist sufficient to reduce the project's emissions to below the applicable thresholds of significance such that a less-than-significant impact would occur. No new circumstances have occurred nor has any new information been found requiring new analysis or verification. As stated in the Statement of Overriding Considerations (May 2015), the City found that the benefits of the project outweigh the significant and unavoidable impacts due to economic, social, technological, and environmental benefits—general plan consistency, FPASP consistency, inclusion of smart growth principles, and the creation of tax revenue-creating activities. The conclusions of the Russell Ranch EIR remain valid and approval of the project would not result in new or substantially more severe significant impacts to aesthetics. The conclusions of the FPASP EIR/EIS and Russell Ranch EIR remain valid and no additional analysis is required.

4.4 BIOLOGICAL RESOURCES

	Environmental Issue Area	Where Topic Was Analyzed in the RR EIR or FPASP EIR/EIS	Any New Circumstances Involving New Significant Impacts or Substantially More Severe Impacts?	Any New Information Requiring New Analysis or Verification?	Do Prior Environmental Documents Mitigations Address/Resolve Impacts?
4.	Biological Resources. Would the project:				
a.	Have a substantial adverse effect, either directly or through habitat modifications, on any species identified as a candidate, sensitive, or special status species in local or regional plans, policies, or regulations, or by the California Department of Fish and Wildlife or U.S. Fish and Wildlife Service?	RR EIR Setting 4.3-1 to 4.3- 18 Impacts 4.3-1 to 4.3-10 FPASP EIR/EIS Setting pp. 3A.3-7 to 3A.3-21 Impacts 3A.3-2 and 3A.3-3	No	No	Yes, and mitigation has been updated
b.	Have a substantial adverse effect on any riparian habitat or other sensitive natural community identified in local or regional plans, policies, and regulations or by the California Department of Fish and Game or US Fish and Wildlife Service?	RR EIR Setting 4.3-1 to 4.3- 18 Impact 4.3-11 FPASP EIR/EIS Setting pp. 3A.3-21 to 3A.3-26 Impact 3A.3-4	No	No	Yes
C.	Have a substantial adverse effect on federally protected wetlands as defined by Section 404 of the Clean Water Act (including, but not limited to, marsh, vernal pool, coastal, etc.) through direct removal, filling, hydrological interruption, or other means?	RR EIR Setting 4.3-1 to 4.3- 18 Impact 4.3-11 FPASP EIR/EIS Setting pp. 3A.3-5 to 3A.3-7, 3A.3-18 to 3A.3-21 Impact 3A.3-1	No	No	Yes
d.	Interfere substantially with the movement of any native resident or migratory fish and wildlife species or with established native resident or migratory wildlife corridors, or impede the use of native wildlife nursery sites?	RR EIR Setting 4.3-1 to 4.3- 18 Impact 4.3-12 FPASP EIR/EIS Setting p. 3A.3-7 Impact 3A.3-6	No	No	Yes
e.	Conflict with any local policies or ordinances protecting biological resources, such as a tree preservation policy or ordinance.	RR EIR Setting 4.0-2 Impact 4.3-13 and 4.3-14 FPASP EIR/EIS Setting pp. 3A.3-23 to 3A.3-26 Impact 3A.3-5	No	No	Yes
f.	Conflict with the provisions of an adopted Habitat Conservation Plan, Natural Community Conservation Plan, or other approved local, regional, or state habitat conservation plan?	RR EIR Setting 4.0-2 No Impact FPASP Impact 3A.3-7	No	No	NA
g.	Have the potential to cause a commercial and/or recreational fishery to drop below self- sustaining levels?	FPASP EIR/EIS Setting p. 3A.3-17 No Impact	No	No	NA

4.4.1 Discussion

A November 2017 study by ECORP included a review of the project's potential impacts on biological resources in comparison to the approved entitlements (ECORP 2017a [Appendix B]). This assessment was completed in accordance with the requirements in the First Amended Programmatic Agreement (FAPA), which includes guidance on how the project is to comply with all applicable state and federal requirements that were in place at the time of its execution. The FAPA provides the framework for compliance and requires that each individual project (including this project), must comply with specific terms that include, but are not limited to the following:

- ▲ Development of a project-specific Area of Potential Effect ("APE"),
- Good-faith identification efforts including wetland delineations, threatened and endangered species surveys, and rare plant surveys, and
- Mitigation for any impacts to such resources.

As an applicant for a permit within the FPASP, The New Home Company must meet the requirements outlined in the FPASP EIR/EIS specific to the project. The steps taken to identify biological resources are outlined in the FAPA. These steps include wetland delineations, threatened and endangered species surveys, and rare plant surveys. ECORP reviewed special-status species to ensure no additions have been made to the list of species located within the project site. Throughout development of the FPASP, including Russell Ranch, more specific plans and additional construction details have been developed and implemented, resulting in minor changes to project boundaries. ECORP cross-referenced the changed areas of impacts for Russell Ranch to the original permits authorizing work in those areas to ensure no additional impacts would occur, or that additional impacts would be properly approved and mitigated through USACE permit modification. Total impacts within Russell Ranch do not exceed the total impacts authorized by the Russell Ranch EIR (ECORP 2017a).

Permits have already been obtained from the USACE as part of the mitigation implementation of the Russell Ranch EIR. With the slight changes associated with this project, a permit compliance letter will be submitted to USACE for approval of these acreage changes to the CWA Section 404 individual permit and the Regional Water Quality Control Board 401 certification. A 1602 Sub-Notification Form (SNF) will be submitted under the existing Master Streambed Alteration Agreement with the CDFW for approval.

No new or substantially more severe biological impacts would occur. Similar to what was discussed in the Russell Ranch EIR, the project could have a significant impact on biological resources; however, the project would continue to be subject to the mitigation measures identified and/or refined in the Russell Ranch EIR and the ECORP analysis, which are presented below. As described in the Russell Ranch EIR, with implementation of these measures, biological impacts would be reduced to a less-than-significant level. Therefore, the conclusions of the Russell Ranch EIR remain valid and approval of the project would not result in new or substantially more severe significant impacts to biological resources.

Mitigation Measures

The following project-level mitigation measures were referenced in the Russell Ranch EIR analysis and would continue to remain applicable if the project were approved.

- ▲ Mitigation Measure 4.3-1: Federally-listed vernal pool invertebrates.
- Mitigation Measure 4.3-3(a) Conduct environmental awareness training for construction employees.
- Mitigation Measure 4.3-3(b): Conduct Preconstruction Western Spadefoot Toad Survey.
- ▲ Mitigation Measure 4.3-4 Northwestern Pond Turtle.
- ▲ Mitigation Measure 4.3-5(a): Conduct preconstruction Swainson's hawk and other raptor surveys.
- Mitigation Measure 4.3-5(b): Prepare and implement Swainson's hawk mitigation plan.

- ▲ Mitigation Measure 4.3-6(a & b): Conduct preconstruction burrowing owl survey.
- Mitigation Measure 4.3-7: Conduct a preconstruction tricolored blackbird survey.
- ▲ Mitigation Measure 4.3-8(a & b): Preconstruction nesting bird survey.
- Mitigation Measure 4.3-10: Conduct preconstruction American badger burrow survey.
- Mitigation Measure 4.3-11(a) Clean Water Act Sections 401 and 404.
- ▲ Mitigation Measure 4.3-11(b) Master Streambed Alteration Agreement.
- Mitigation Measure 4.3-11(c) Valley Needlegrass.

The following mitigation measure is updated for this project:

Mitigation Measure 4.3-1: Special-status plant species. Prior to initiation of construction activities, a qualified biologist/botanist shall consult with the appropriate regulatory agencies (CDFW and USFWS) to determine if additional plant surveys are required. If additional surveys are required, protocol-level preconstruction special-status plant surveys will be conducted for all potentially occurring species in areas that have not previously been surveyed. If special-status plant populations are found, the Project Applicant shall consult with CDFW and USFWS, as appropriate, to determine appropriate mitigation measures. If impacts are likely, a mitigation and monitoring plan shall be developed before approval of grading plans or ground-breaking activity within 250 feet of special-status plant populations.

Upon approval of final proposed development plans by the USACE, a qualified biologist/botanist will consult with CDFW and USFWS to determine if additional surveys are required.

As described in the Russell Ranch EIR, with implementation of these measures, biological resources impacts would be reduced to a less-than-significant level.

CONCLUSION

Recent verification shows that there are no new or substantially more severe impacts to biological resources related to implementation of the project. Therefore, the findings of the Russell Ranch EIR remain valid and no further analysis is required.

4.5 CULTURAL RESOURCES

	Environmental Issue Area	Where Topic Was Analyzed in the RR EIR or FPASP EIR/EIS	Any New Circumstances Involving New Significant Impacts or Substantially More Severe Impacts?	Any New Information Requiring New Analysis or Verification?	Do Prior Environmental Documents Mitigations Address/Resolve Impacts?
5.	Cultural Resources. Would the project:				
a.	Cause a substantial adverse change in the significance of a historical resource as defined in §15064.5?	RR EIR Setting 4.4-1 to4.4-5 Impact 4.4-1	No	No	Yes, and mitigation has been updated
		FPASP EIR/EIS Setting pp. 3A.5-2 to 3B.5-5 Impact 3A.5-1			
b.	Cause a substantial adverse change in the significance of an archaeological resource pursuant to §15064.5?	RR EIR Setting 4.4-1 to 4.4-5 Impact 4.4-2	No	No	Yes, and mitigation has been updated
		FPASP EIR/EIS Setting pp. 3A.5-1 to 3B.5-3 Impacts 3A.5-1 and 3A.5-2			
C.	Directly or indirectly destroy a unique paleontological resource or site or unique geologic feature?	RR EIR Setting 4.4-5 Impact 4.4-3 FPASP EIR/EIS Setting pp. 3A.7-13 to 3A.7- 17 Impact 3A.7-10	No	No	Yes
d.	Disturb any human remains, including those interred outside the formal cemeteries?	FPASP EIR/EIS Setting p. 3A.5-13 to 3A.5-15 Impact 3A.5-3	No	No	Yes, and mitigation has been updated
e.	Would the project cause a substantial adverse change in the significance of a tribal cultural resource, defined in Public Resources Code section 21074 as either a site, feature, place, cultural landscape that is geographically defined in terms of the size and scope of the landscape, sacred place, or object with cultural value to a California Native American tribe?	RR EIR Setting 4.4-2 to 4.4-5 No Impact FPASP EIR/EIS Setting pp. 3A.5-1 to 3A.5-2; pp 3A.5-8 to 3A.5-16 Impacts 3A.5-1, 3A.5-	No	No	Yes

4.5.1 Discussion

No substantial change in the environmental and regulatory settings related to cultural resources has occurred since the Russell Ranch EIR. Further, the cultural setting was reviewed and updated as part of the Russell Ranch EIR, including addressing impacts to Tribal Cultural Resources, and it has not changed since that time. On September 14, 2017, ECORP published a memo documenting the cultural and tribal cultural resources for the entire Russell Ranch project area, inclusive of Lots 24 through 32. There are no changes to the cultural or tribal cultural resources.

Because the applicant is seeking a specific plan amendment to the FPASP, the City is required to initiate consultation with California Native American tribes under Senate Bill (SB) 18 (Burton, Chapter 905, Statutes of 2004). On August 18, 2017, the City requested a SB 18 contact list from the California NAHC. The NAHC responded with a list on August 31, 2017, and letters to each contact were mailed by the City on September 7, 2017. Consultation was carried out in accordance with the Tribal Consultation Guidelines: Supplement to General Plan Guidelines (November 14, 2005) published by the Governor's Office of Planning and Research. The consultation record for SB 18 tribal consultation will be provided under separate cover.

While the current application includes higher densities and additional housing units than what was evaluated in the Russell Ranch EIR, no additional land area would be developed as a result of the project. The Russell Ranch Project was previously found to have a significant impact on historical resources, as defined by CEQA. As described further below, however, all pre-construction mitigation measures, as required by the applicable Historic Property Treatment Plans (HPTPs), have been completed to the satisfaction of the USACE, in consultation with SHPO, the City, and the other parties to the FAPA. Compliance with the construction-related mitigation measures specified in the FPASP EIR/EIS and FAPA will further reduce that level to a less-than-significant level.

Nothing about the proposed changes would alter the cultural resources conclusions of the Russell Ranch EIR. No new or substantially more severe cultural resources impacts would occur. The project would continue to be subject to the mitigation measures identified and/or refined in the Russell Ranch EIR, which are presented below.

Mitigation Measures

The measures required to mitigate for significant impacts to historical resources are twofold. First, as part of the FPASP, the Russell Ranch development is subject to compliance with four mitigation measures in the FPASP EIR/EIS, from which the Russell Ranch EIR incorporates by reference. Second, the project is also subject to compliance with the treatment measures to resolve adverse effect to historic properties, as specified in the respective HPTPs that were prepared under the FAPA, which was required by the FPASP EIR/EIS and Russell Ranch EIR. A reconciliation of these requirements and a list of amended mitigation measures for the project are provided below.

- Mitigation Measure 4.4-1: Comply with the First Amended Programmatic Agreement and Carry Out mitigation.
 - The FAPA provides a management framework for identifying historic properties and Historical Resources through inventories and evaluations, determining adverse effects, and resolving those adverse effects with appropriate mitigation. Proof of compliance with the applicable procedures in the FAPA and implementation of applicable HPTP (Westwood and Knapp 2013b and 2013c) with regard to mitigation for the Keefe-McDerby Mine Ditch and Brooks Hotel Site is to be provided to the City's Community Development Department prior to authorization of any ground-disturbing activities. Proof of compliance is defined as written approval from the USACE of all applicable mitigation documentation generated from implementation of an approved HPTP and includes the following mitigation actions:
 - Historic American Engineering Record (HAER) Documentation of the Keefe-McDerby Mine Ditch
 (P-34-1475): in consultation with the National Park Service, the USACE shall require the completion of Historic American Engineering Record program documentation.
 - Data Recovery Excavations of the Brooks Hotel Site (P-34-2166): Data recovery shall follow the standards and guidelines in the HPTP. The results of excavation, laboratory analysis, artifact analysis, and archival research, shall be documented in a confidential data recovery technical report, which shall be submitted to the City's Community Development Department.

- Geoarchaeological Monitoring: Due to a potential for deeply buried archaeological resources down to a depth of 1.5m (approximately five feet) below soil formations known as the T-2 terrace, where colluvial deposits grade onto the T-2 terrace, and along the distal edge of tributary alluvial fans, all ground-disturbing activity in those areas shall be monitored by a qualified professional archaeologist with a specialization in geoarchaeology. Monitoring is no longer needed once subsurface disturbance extends beyond 1.5m below surface.
- Mitigation Measure 4.4-2(a): Conduct construction worker awareness training, on-site monitoring if required, stop work if cultural resources are discovered, asses the significance of the find, and perform treatment or avoidance as required.
 - To reduce potential impacts to previously undiscovered cultural resources, the Project applicant(s) shall retain a qualified archaeologist to conduct training for construction supervisors. Construction supervisors shall inform the workers about the possibility of encountering buried cultural resources and inform the workers of the proper procedures should cultural resources be encountered. Proof of the contractor awareness training shall be submitted to the City's Community Development Department in the form of a copy of training materials and the completed training attendance roster.
 - Should any cultural resources, such as structural features, bone or shell, artifacts, or architectural remains be encountered during any construction activities, work shall be suspended within 200 feet of the find and the City of Folsom and USACE shall be notified immediately. The City shall retain a qualified archaeologist who shall conduct a field investigation of the specific site and shall evaluate the significance of the find by evaluating the resource for eligibility for listing on the CRHR and the NRHP. If the resource is eligible for listing on the CRHR or NRHP and would be subject to disturbance or destruction, the actions required by the FAPA and subsequent documentation shall be implemented. The City of Folsom Community Development Department and USACE shall be responsible for approval of recommended mitigation if it is determined to be feasible in light of the approved land uses, and shall implement the approved mitigation and seek written approval on mitigation documentation before resuming construction activities at the archaeological site.
- Mitigation Measure 4.4-2(b): Suspend ground-disturbing activities if human remains are encountered and comply with California Health and Safety Code procedures.
 - In the event that human remains are discovered, construction activities within 150 feet of the discovery shall be halted or diverted and the requirements for managing unanticipated discoveries in Mitigation Measure 3A.5-3 shall be implemented. In addition, the provisions of § 7050.5 of the California Health and Safety Code, § 5097.98 of the California PRC, and Assembly Bill (AB) 2641 shall be implemented. When human remains are discovered, state law requires that the discovery be reported to the County Coroner (§ 7050.5 of the Health and Safety Code) and that reasonable protection measures be taken during construction to protect the discovery from disturbance (AB 2641). If the Coroner determines the remains are Native American, the Coroner shall notify the NAHC, which then designates a Native American Most Likely Descendant (MLD) for the Project (§ 5097.98 of the PRC). The designated MLD then has 48 hours from the time access to the property is granted to make recommendations concerning treatment of the remains (AB 2641). If the landowner does not agree with the recommendations of the MLD, the NAHC can mediate (§ 5097.94 of the PRC). If no agreement is reached, the landowner must rebury the remains where they will not be further disturbed (§ 5097.98 of the PRC). This will also include either recording the site with the NAHC or the appropriate information center; using an open space or conservation zoning designation or easement; or recording a deed restriction with the county in which the property is located (AB 2641).

As described in the Russell Ranch EIR, with implementation of these measures, cultural resources impacts would be reduced to a less-than-significant level.

CONCLUSION

No new significant or substantially more severe cultural resources impacts would occur with the project. Therefore, the findings of the certified Russell Ranch EIR remain valid and no further analysis is required.

4.6 GEOLOGY AND SOILS

	Environmental Issue Area	Where Topic Was Analyzed in the RR EIR or FPASP EIR/EIS	Any New Circumstances Involving New Significant Impacts or Substantially More Severe Impacts?	Any New Information Requiring New Analysis or Verification?	Do Prior Environmental Documents Mitigations Address/Resolve Impacts?
6.	Geology and Soils. Would the project:				
a.	 Expose people or structures to potential substantial adverse effects, including the risk of loss, injury, or death involving: Rupture of a known earthquake fault, as delineated on the most recent Alquist-Priolo Earthquake Fault Zoning Map issued by the State Geologist for the area or based on other substantial evidence of a known fault? Refer to Division of Mines 	RR EIR Setting 4.0-2 No Impact FPASP EIR/EIS Setting pp. 3A.7-3 to 3A.7-5, 3A.7-18, 3A.7-19 Impacts 3A.7-1, 3A.7-2	No	No	Yes
	and Geology Special Publication 42. ii. Strong seismic ground shaking? iii. Seismic-related ground failure, including liquefaction? iv. Landslides?	Đ			
b.	Result in substantial soil erosion or the loss of topsoil?	RR EIR Setting 4.0-2 No Impact FPASP EIR/EIS Setting pp. 3A.7-5 to 3A.7-6 Impact 3A.7-3	No	No	Yes
C.	Be located on a geologic unit or soil that is unstable, or that would become unstable as a result of the project, and potentially result in: on-or off-site landslide, lateral spreading, subsidence, liquefaction, or collapse?	RR EIR Setting 4.0-2 No Impact FPASP EIR/EIS Setting p. 3A.7-6 Impacts 3A.7-4, 3A.7-5	No	No	Yes
d.	Be located on expansive soil, as defined in Table 18- 1-B of the Uniform Building Code (1994), creating substantial risks to life or property?	RR EIR Setting 4.0-2 No Impact FPASP EIR/EIS Setting p. 3A.7-11 Impact 3A.7-6	No	No	Yes
e.	Have soils incapable of adequately supporting the use of septic tanks or alternative waste water disposal systems where sewers are not available for the disposal of waste water?	RR EIR Setting 4.0-2 No Impact FPASP EIR/EIS Setting p. 3A.7-11 Impact 3A.7-7	No	No	Yes

4.6.1 Discussion

No substantial change in environmental and regulatory settings related to geology and soils, as described in Appendix C, Section VI, Geology and Soils or in the EIR/EIS Section 3A.7 Geology, Soils, Mineral, and Paleontological Resources – Land has occurred since the certification of the Russell Ranch EIR in 2015 and

the FPASP EIR/EIS in 2011. The same land area would be developed as examined in the Russell Ranch EIR and FPASP EIR/EIS. A project-specific geotechnical report was completed in December 2013 and included in the Russell Ranch EIR analysis, and this analysis does not require amendment or updating because there is no change in the land area to be developed. Nothing about the project changes would alter the conclusions of the Russell Ranch EIR and the mitigation measures discussed in the Russell Ranch EIR would mitigate potential impacts to a less-than-significant level.

Mitigation Measures

The following project-level mitigation measures were referenced in the FPASP EIR/EIS analysis and would continue to remain applicable if the project were approved.

- Mitigation Measure VI-1: Incorporate project-specific geotechnical recommendations and seek approval of grading plan.
- Mitigation Measure VI-2: Incorporate project-specific geotechnical recommendations and seek approval of foundation plans.
- ▲ Mitigation Measure VI-3: Geotechnical engineer monitoring of development.

As described in the Russell Ranch EIR, with implementation of these measures, geology and soil impacts would be reduced to a less-than-significant level.

CONCLUSION

No new circumstances or project changes have occurred nor has any new information been identified requiring new analysis or verification. Therefore, the conclusions of the Russell Ranch EIR remain valid and approval of the project would not result in new or substantially more severe significant impacts to geology and soils.

4.7 GREENHOUSE GAS EMISSIONS

	Environmental Issue Area	Where Topic Was Analyzed in the RR EIR or FPASP EIR/EIS	Any New Circumstances Involving New Significant Impacts or Substantially More Severe Impacts?	Any New Information Requiring New Analysis or Verification?	Do Prior Environmental Documents' Mitigations Address/Resolve Impacts?
7.	Greenhouse Gas Emissions. Would the pro	oject:			
a.	Generate greenhouse gas emissions, either directly or indirectly, that may have a significant impact on the environment?	RR EIR Setting 4.2.2 to 4.2.3 Impact 4.2-6. FPASP EIR/EIS Environmental Setting p. 3A.4-1 to 3A.4-4 and updated below; Regulatory Setting p. 3A.4-4 to 3A.4-9 and updated below; Impact 3A.4-1 and Impact 3A.4-2.	No	No	NA
b.	Conflict with an applicable plan, policy or regulation adopted for the purpose of reducing the emissions of greenhouse gases?	Same as above,	No	No	Yes

4.7.1 Discussion

Since the FPASP EIR/EIS was certified in 2011 and the Russell Ranch EIR was certified in 2015, new policies, laws, and regulations have been passed regarding the treatment of greenhouse gas (GHG) emissions. For these reasons, an updated regulatory setting containing new policies, laws, and regulations not previously contained in the FPASP EIR/EIS or Russell Ranch EIR pertaining to GHGs are provided in this document.

REGULATORY SETTING

GHG emissions and responses to global climate change are regulated by a variety of federal, state, and local laws and policies. Key regulatory and conservation planning issues applicable to the project are discussed below.

Federal

National Program to Cut Greenhouse Gas Emissions and Improve Fuel Economy for Cars and Trucks

In October 2012, EPA and the National Highway Traffic Safety Administration (NHSTA), on behalf of the Department of Transportation, issued final rules to further reduce GHG emissions and improve corporate average fuel economy (CAFE) standards for light-duty vehicles for model years 2017 and beyond (77 FR 62624). NHTSA's CAFE standards have been enacted under the Energy Policy and Conservation Act since 1978. This national program requires automobile manufacturers to build a single light-duty national fleet that meets all requirements under both federal programs and the standards of California and other states. This program would increase fuel economy to the equivalent of 54.5 miles per gallon (mpg) limiting vehicle emissions to 163 grams of CO2 per mile for the fleet of cars and light-duty trucks by model year 2025 (77 FR 62630).

In January 2017, EPA Administrator Gina McCarthy signed her determination to maintain the current GHG emissions standards for model year 2022-2025 vehicles. However, on March 15, 2017, the new EPA Administrator, Scott Pruitt, and Department of Transportation Secretary Elaine Chao announced that EPA intends to reconsider the final determination. EPA intends to make a new Final Determination regarding the appropriateness of the standards no later than April 1, 2018 (EPA 2017a).

State

Executive Order S-3-05

Executive Order (EO) S-3-05, which was signed by Governor Schwarzenegger in 2005, proclaims that California is vulnerable to the impacts of climate change. It declares that increased temperatures could reduce the Sierra Nevada snowpack, further exacerbate California's air quality problems, and potentially cause a rise in sea level. To combat those concerns, the Executive Order established total GHG emission targets. Specifically, emissions are to be reduced to the 2000 level by 2010, the 1990 level by 2020, and to 80 percent below the 1990 level by 2050.

As described below, legislation was passed in 2006 (Assembly Bill [AB] 32) to limit GHG emissions to 1990 levels by 2020 with continued "reductions in emissions" beyond 2020, but no specific additional reductions were enumerated in the legislation. Further, Senate Bill (SB) 375 (sustainable community strategies/transportation) established goals for emissions from light duty truck and automobiles for 2020 and 2035.

This executive order was the subject of a California Appellate Court decision, *Cleveland National Forest Foundation v. San Diego Association of Governments* (SANDAG) (November 24, 2014) 231 Cal.App.4th 1056, which was reviewed by the California Supreme Court in January 2017. The Supreme Court decided a singular question in the case, which was released on July 13, 2017. The California Supreme Court ruled that SANDAG did not abuse its discretion by declining "to adopt the 2050 goal as a measure of significance in light of the fact that the Executive Order does not specify any plan or implementation measures to achieve its goal."

In addition to concluding that an EIR need not use this executive order's goal for determining significance, the Court described several principles relevant to CEQA review of GHG impacts, including: (1) EIRs should "reasonably evaluate" the "long-range GHG emission impacts for the year 2050;" (2) the 2050 target is "grounded in sound science" in that it is "based on the scientifically supported level of emissions reduction needed to avoid significant disruption of the climate;" (3) in the case of the SANDAG plan, the increase in long-range GHG emissions by 2050, which would be substantially greater than 2010 levels, was appropriately determined to be significant and unavoidable; (4) the reasoning that a project's role in achieving a long-range emission reduction target is "likely small" is not valid for rejecting a target; and (5) "as more and better data become available," analysis of proposed plan impacts will likely improve, such that "CEQA analysis stays in step with evolving scientific knowledge and state regulatory schemes." The Court also ruled that "an EIR's designation of a particular adverse environmental effect as 'significant' does not excuse the EIR's failure to reasonably describe the nature and magnitude of the adverse effect." The Court also recognized that the 40 percent reduction in 1990 GHG levels by 2030 is "widely acknowledged" as a "necessary interim target to ensure that California meets its longer-range goal of reducing greenhouse gas emission 80 percent below 1990 levels by the year 2050." Senate Bill (SB) 32 has since defined the 2030 goal in statute (discussed below).

Executive Order B-30-15

On April 20, 2015 Governor Edmund G. Brown Jr. signed EO B-30-15 to establish a California GHG reduction target of 40 percent below 1990 levels by 2030. The Governor's executive order aligns California's GHG reduction targets with those of leading international governments such as the 28-nation European Union which adopted the same target in October 2014. California is on track to meet or exceed the current target of reducing GHG emissions to 1990 levels by 2020, as established by AB 32. California's new emission reduction target of 40 percent below 1990 levels by 2030 will make it possible to reach the ultimate goal of

reducing emissions 80 percent under 1990 levels by 2050. This is in line with the scientifically established levels needed in the U.S. to limit global warming below 2 degrees Celsius (°C)—the warming threshold at which there will likely be major climate disruptions such as super droughts and rising sea levels according to scientific consensus.

AB 32 Climate Change Scoping Plan and Update

In December 2008, the California Air Resources Board (CARB) adopted its Climate Change Scoping Plan, which contains the main strategies California will implement to achieve reduction of approximately 118 million metric tons (MMT) of CO₂e emissions, or approximately 21.7 percent from the State's projected 2020 emission level of 545 MMT of CO₂e under a business-as-usual scenario (this is a reduction of 47 MMT CO₂e, or almost 10 percent, from 2008 emissions). CARB's original 2020 projection was 596 MMT CO₂e, but the current 545 MMT CO₂e 2020 projection takes into account the economic downturn that occurred in 2008 and associated reductions in statewide GHG emissions (CARB 2011). The Scoping Plan reapproved by CARB in August 2011 includes the Final Supplement to the Scoping Plan Functional Equivalent Document, which further examined various alternatives to Scoping Plan measures. The Scoping Plan also includes ARB-recommended GHG reductions for each emissions sector of the State's GHG inventory. CARB estimates the largest reductions in GHG emissions to be achieved by 2020 will be by implementing the following measures and standards (CARB 2011):

- improved emissions standards for light-duty vehicles (estimated reductions of 26.1 MMT CO₂e);
- ▲ the Low-Carbon Fuel Standard (15.0 MMT CO₂e);
- energy efficiency measures in buildings and appliances (11.9 MMT CO₂e); and
- ▲ a renewable portfolio and electricity standards for electricity production (23.4 MMT CO₂e), and the Capand-Trade Regulation for certain types of stationary emission sources (e.g., power plants).

In May 2014, CARB released, and has since adopted, the *First Update to the Climate Change Scoping Plan* to identify the next steps in reaching AB 32 goals and evaluate the progress that has been made between 2000 and 2012 (CARB 2014). According to the update, California is on track to meet the near-term 2020 GHG limit and is well positioned to maintain and continue reductions beyond 2020 (CARB 2014). The update also reports the trends in GHG emissions from various emission sectors.

The update summarizes sector-specific actions needed to stay on the path toward the Executive Order S-3-05 2050 target. While the update acknowledges certain reduction targets by others (such as in the Copenhagen Accord), it stops short of recommending a specific target for California, instead acknowledging that mid-term targets need to be set "consistent with the level of reduction needed [by 2050] in the developed world to stabilize warming at 2°C (3.6°F) [above pre-industrial levels]."

Actions are recommended for the energy sector, transportation (clean cars, expanded zero-emission vehicle program, fuels policies, etc.), land use (compliance with regional sustainability planning targets), agriculture, water use (more stringent efficiency and conservation standards, runoff capture, etc.), waste (elimination of organic material disposal, expanded recycling, use of Cap and Trade program, etc.), green building (strengthen Green Building Standards), and other sectors. Many of the actions that result in meeting targets will need to be driven by new or modified regulations.

On January 20, 2017, CARB released the Proposed 2030 Climate Change Scoping Plan which lays out the framework for achieving the 2030 reductions as established in EO B-30-15 and SB 32 and AB 197 (discussed below). The Proposed Scoping Plan Update identifies reductions to be made by each sector to achieve a 40 percent reduction of 1990 levels of GHGs by 2030. The Proposed Scoping Pan Update contains language recommending that land use development projects demonstrate a "zero net" increase in GHG emissions as compared to baseline conditions to ensure consistency with statewide GHG reduction goals. CARB also recognizes that this approach will not be feasible for all projects and therefore recommends that lead agencies develop bright-line numerical thresholds consistent with the state's long-

term GHG goals (40 percent of 1990 levels by 2030) or consistency with GHG reduction plans (e.g., Climate Actions Plans) be demonstrated if applicable. At the time of writing this environmental checklist, CARB has not yet approved the Proposed Scoping Plan Update (CARB 2017a).

SB 32 and AB 197, Statutes of 2016

In August 2016, Governor Brown signed SB 32 and AB 197, which serve to extend California's GHG reduction programs beyond 2020. SB 32 amended the Health and Safety Code to include Section 38566, which contains language to authorize CARB to achieve a statewide GHG emission reduction of at least 40 percent below 1990 levels by no later than December 31, 2030. SB 32 codified the targets established by EO B-30-15 for 2030, which set the next interim step in the State's continuing efforts to pursue the long-term target expressed in EOs S-3-05 and B-30-15 of 80 percent below 1990 emissions levels by 2050.

SB 32 is contingent upon AB 197, which grants the State Legislature stronger oversight over CARB's implementation of its GHG reduction programs. AB 197 amended the existing Health and Safety Code sections and established new statutory directions, including the following provisions. Section 9147.10 establishes a six-member Joint Legislative Committee on Climate Change Policies to ascertain facts and make recommendations to the Legislature. CARB is required to appear before this committee annually to present information on GHG emissions, criteria pollutants, and toxic air contaminants from sectors covered by the Scoping Plan. Section 38562.5 requires that CARB consider social cost when adopting rules and regulations to achieve emissions reductions, and prioritize reductions at large stationary sources and from mobile sources. Section 38562.7 requires that each Scoping Plan update identify the range of projected GHG and air pollution reductions and the cost-effectiveness of each emissions reduction measure.

Senate Bill 375

SB 375, signed by the Governor in September 2008, aligns regional transportation planning efforts, regional GHG emission reduction targets for cars and light duty trucks, and land use and housing allocation. SB 375 requires Metropolitan Planning Organizations (MPOs) to adopt a Sustainable Communities Strategy (SCS) or Alternative Planning Strategy, showing prescribed land use allocation in each MPO's Regional Transportation Plan. CARB, in consultation with the MPOs, is to provide each affected region with reduction targets for GHGs emitted by passenger cars and light trucks in their respective regions for 2020 and 2035.

The applicable MPO in Sacramento County is the Sacramento Area Council of Governments (SACOG. SACOG adopted its Metropolitan Transportation Plan (MTP)/SCS in 2012 and updated the plan in February 2016. SACOG was initially tasked by CARB to achieve a 7 percent per capita reduction by 2020 and a 16 percent per capita reduction by 2035, which CARB confirmed the region would achieve by implementing its MTP/SCS (CARB 2016). In June 2017, CARB released the proposed Target Update for the SB 375 targets tasking SACOG to achieve a 7 percent and a 19 percent per capita reduction by 2020 and 2035, respectively (CARB 2017b). At the time of writing this environmental checklist, the Target Update has not been approved by CARB.

IMPACT ANALYSIS

Although there have been updates to statewide and local regulations as identified above, no substantial change in the environmental impacts related to GHGs, described in the Russell Ranch EIR, Chapter 4.2, Air Quality and Climate Change, has occurred since certification of the EIR in 2015.

Regulations of emissions of GHGs as they relate to the contribution of global climate change are inherently dynamic and frequently changing as developing science manifests to more accurately predict the future impacts associated with climate change. Further, in line with guidance from the Executive Orders listed above, California continues to pass legislation (i.e., AB 32 and SB 32) to serve as legally binding targets for the state to achieve its goals of reducing GHGs to 80 percent below 1990 levels by 2050. Although legislation does not currently exist that solidifies this target, interim targets such as achieving 1990 levels of GHG emissions by 2020 (i.e., AB 32) and a 40 percent reduction in GHG emissions by 2030 (i.e., SB 32) can be interpreted as benchmark goals on the pathway to achieving the 2050 target.

The project does not introduce any new GHG sources. The refined land use map and lotting patterns reflect development that is substantially similar to the development assumptions analyzed in the FPASP EIR/EIS and Russell Ranch EIR. The Russell Ranch EIR concluded that because of the reduction in overall development, GHG impacts would be similar in significance as those analyzed in the FPASP EIR/EIS. In relation to the previous iteration of the Russel Ranch development, the project would result in an addition of eight persons to the project site while reducing VMT.

During construction of the project, various types of equipment and vehicles would be active on the project site. Direct emissions of GHGs would be temporarily emitted from use of construction equipment, construction workers' commutes, and construction hauling for the construction period. Direct and indirect operational sources of GHGs would be generated from mobile and area sources, energy consumption, waste disposal, and water and wastewater treatment. Mobile sources such as residential vehicle use would comprise the majority of mobile source emissions.

Construction and operational emissions were modeled in both the Russell Ranch EIR and the FPASP EIR/EIS. As discussed in Appendix A and in Section 4.16, Transportation/Traffic, the project would result in fewer daily trips (7,942) than the approved entitlements (8,269). While construction activities may be greater under the project than the approved entitlements because of the increase in housing units within this portion of the site, the 2011 FPASP analyzed in the EIR/EIS accounted for greater construction activities would occur over a shorter duration and would generate less emissions as compared to the 2011 FPASP because of the reduced level of ground disturbance associated with fewer units.

The State CEQA Guidelines Section 15164 regarding addenda to previously certified EIRs states that the "lead agency or responsible agency shall prepare an addendum to a previously certified EIR if some changes or additions are necessary" but does not meet "the conditions described in Section 15162 [which calls] for preparation of a subsequent EIR." Conditions that may trigger the preparation of a subsequent EIR include (1) substantial changes to the project which would require major revisions to the EIR, (2) substantial changes occur with respect to the circumstances under which the project is undertaken, or (3) new information of substantial importance, which was not known or could not have been known at the time the previous EIR was certified becomes known.

As stated previously, the project would not include substantial changes to the project description as compared to that of the Russell Ranch EIR nor has new information of substantial importance become available as it pertains to the project. The analyses performed in Chapter 4.2, Air Quality and Greenhouse Gas Emissions, of the Russell Ranch EIR includes estimation of construction and operational emissions based upon the best available modeling tools (i.e., CalEEMod Version 2013.2.2) and project parameters (e.g., construction phasing, acres disturbed, projected VMT, energy and water usage) at the time of writing the EIR. The analysis concluded that amortized construction and operational emissions of GHGs would not be substantial to result in a significant contribution to global climate change.

Given that proposed changes under the project would result in lower overall VMT, and that mobile-source emissions of GHGs typically contribute the greatest level of GHG emissions as compared to other GHG-generating sectors (i.e., energy, area, waste, and water and wastewater), emissions of GHGs would be similar or less as that estimated in the Russell Ranch EIR.

The Russell Ranch EIR concluded a less-than-significant impact with respect to GHG emissions, and therefore did not recommend the application of mitigation measures identified in the FPASP EIR/EIS. Although no new or substantially more severe climate change impacts would occur, the following mitigation measures contained in the FPASP EIR/EIS should be applied to project to reduce GHGs to be consistent with statewide reduction targets. The conclusions of the FPASP EIR/EIS and Russell Ranch EIR remain valid and no additional analysis is required.

Mitigation Measures

The following plan-level mitigation measures were referenced in the FPASP EIR/EIS analysis and would continue to remain applicable if the project were approved.

- Mitigation Measure 3A.4-1: Implement Additional Measures to Control Construction-Generated GHG Emissions.
- ▲ Mitigation Measure 3A.4-2a: Implement Additional Measures to Reduce Operational GHG Emissions.
- Mitigation Measure 3A.4-2b: Participate in and Implement an Urban and Community Forestry Program and/or Off-Site Tree Program to Off-Set Loss of On-Site Trees.

The FPASP EIR/EIS concluded that the mitigation measures help reduce GHG emissions; however, it concluded significant and unavoidable impacts based on the program-level analysis and lack of project-level details. The Russell Ranch EIR concluded that even without plan-level mitigation (for a total of 903 units), buildout of the project would not result in a cumulatively considerable contribution to climate change. While the number of units is higher under this project than the approved entitlements, this change would not cause a new or more substantially significant impact than was analyzed under the FPASP EIR/EIS (for a total of 1,143 units).

CONCLUSION

No new circumstances or project changes have occurred nor has any new information been identified requiring new analysis or verification. Therefore, the conclusions of the FPASP EIR/EIS and Russell Ranch EIR remain valid and approval of the project would not result in new or substantially more severe significant impacts to GHGs. No additional analysis is required.

4.8 HAZARDS AND HAZARDOUS MATERIALS

	Environmental Issue Area	Where Topic Was Analyzed in the RR EIR or FPASP EIR/EIS	Any New Circumstances Involving New Significant Impacts or Substantially More Severe Impacts?	Any New Information Requiring New Analysis or Verification?	Do Prior Environmental Documents Mitigations Address/Resolve Impacts?
8.	Hazards and Hazardous Materials. Would	the project:			
a.	Create a significant hazard to the public or the environment through the routine transport, use, or disposal of hazardous materials?	RR EIR Setting 4.0-3 No Impact FPASP EIR/EIS Setting pp. 3A.8-11, 3A.8-12 Impact 3A.8-1	No	No	NA
b.	Create a significant hazard to the public or the environment through reasonably foreseeable upset and accident conditions involving the release of hazardous materials into the environment?	RR EIR Setting 4.0-3 No Impact FPASP EIR/EIS Setting p. 3A.8-13 Impact 3A.8-2	No	No	NA
c.	Emit hazardous emissions or handle hazardous or acutely hazardous materials, substances, or waste within one-quarter mile of an existing or proposed school?	RR EIR Setting 4.0-3 No Impact FPASP EIR/EIS Setting p. 3A.8-13 Impact 3A.8-2	No	No	NA
d.	Be located on a site which is included on a list of hazardous materials sites compiled pursuant to Government Code Section 65962.5 and, as a result, would it create a significant hazard to the public or the environment?	RR EIR Setting 4.0-3 No Impact FPASP EIR/EIS Setting p. 3A.8-2 to 3A.8-9 Impact 3A.8-3	No	No	NA
e.	For a project located within an airport land use plan or, where such a plan has not been adopted, within two miles of a public airport or public use airport, would the project result in a safety hazard for people residing or working in the project area?	RR EIR Setting 4.0-3 No Impact FPASP EIR/EIS Setting p. 3A.8-18 No Impact	No	No	NA
f.	For a project within the vicinity of a private airstrip, would the project result in a safety hazard for people residing or working on the project area?	RR EIR Setting 4.0-3 No Impact FPASP EIR/EIS Setting pp. 3A.8-18, 3A.8-19 No Impact	No	No	NA
g.	Impair implementation of or physically interfere with an adopted emergency response plan or emergency evacuation plan?	RR EIR Setting 4.0-3 No Impact FPASP EIR/EIS Setting p. 3A.8-14 Impact 3A.8-4	No	No	NA
h.	Expose people or structures to a significant risk of loss, injury or death involving wildland fires, including where wildlands are adjacent to	RR EIR Setting 4.0-3 No Impact	No	No	NA

	Environmental Issue Area	Where Topic Was Analyzed in the RR EIR or FPASP EIR/EIS	Any New Circumstances Involving New Significant Impacts or Substantially More Severe Impacts?	Any New Information Requiring New Analysis or Verification?	Do Prior Environmental Documents Mitigations Address/Resolve Impacts?
8.	Hazards and Hazardous Materials. Would	the project:			
	urbanized areas or where residences are intermixed with wildlands?	FPASP EIR/EIS Setting pp. 3A.8-18, 3A.8-19 No Impact			C
î.	Create a significant hazard to the public through use of explosive materials in grading or earth- moving activities?	FPASP Setting pp.3A.8- 13, 3A.8-14 Impact 3A.8-5	No	No	Yes
j.	Expose project residents to excessive electrical or magnetic fields?	FPASP Setting pp. 3A.8- 7, 3A.8-11, 3A.8-12, 3A.8-13, 3A.8-15 Impact 3A.8-6	No	No	NA
k.	Create public health hazards from increased exposure to mosquitoes by providing substantial new habitat for mosquitoes or other vectors?	FPASP Setting pp. 3A.8- 10, 3A.8-15 Impact 3A.8-7	No	No	Yes

4.8.1 Discussion

There have been no substantial changes in the environmental and regulatory settings related to hazards and hazardous materials as described in the Russell Ranch EIR Appendix C, Section VIII, Hazards and Hazardous Materials. A project-specific Phase 1 Environmental Site Assessment was prepared in 2013 and used in the Russell Ranch EIR analysis. The types of activities occurring at the site would be the same as those analyzed in the Russell Ranch EIR. The same land area would be developed. The Russell Ranch EIR explains how the project would be required by law to implement and comply with existing hazardous material regulations. This project would not change that requirement. Nothing about the project changes would alter the analysis of hazards and hazardous materials in the Russell Ranch EIR. No new or substantially more severe hazardous materials impacts would occur. In addition, the project-specific analysis found that no mitigation measures were required.

Mitigation Measures

The following plan-level mitigation measures were referenced in the FPASP EIR/EIS analysis and incorporated by reference into the Russell Ranch EIR and would continue to remain applicable if the project were approved.

- Mitigation Measure 3A.7-4: Prepare a Seismic Refraction Survey and Obtain Appropriate Permits for all On-Site and Off-site Elements East of Old Placerville Road.
- Mitigation Measure 3A.8-7: Prepare and Implement a Vector Control Plan in Consultation with the Sacramento-Yolo Mosquito and Vector Control District.

CONCLUSION

No new circumstances or project changes related to hazards and hazardous materials have occurred nor has any new information been identified requiring new analysis or verification. Therefore, the conclusions of the Russell Ranch EIR remain valid and approval of the project would not result in new or substantially more severe significant impacts. No additional analysis is required.

4.9 HYDROLOGY AND WATER QUALITY

	Environmental Issue Area	Where Topic Was Analyzed in the RR EIR or FPASP EIR/EIS	Any New Circumstances Involving New Significant Impacts or Substantially More Severe Impacts?	Any New Information Requiring New Analysis or Verification?	Do Prior Environmental Documents Mitigations Address/Resolve Impacts?
9.	Hydrology and Water Quality. Would the p	roject:	a po de ser	S	
a.	Violate any water quality standards or waste discharge requirements?	RR EIR Setting4.7-1 to 4.7-6 Impact 4.7-2 FPASP Setting pp. A.9- 10 to 3A.9-23	No	No	Yes
		Impacts 3A.9-1 and 3A.9-3			
b.	Substantially deplete groundwater supplies or interfere substantially with groundwater recharge such that there would be a net deficit in aquifer volume or a lowering of the local groundwater table level (e.g., the production rate of pre-existing nearby wells would drop to a level which would not support existing land uses or planned uses for which permits have been granted?	RR EIR Setting 4.7-11 to 4.7-15 Impact 4.7-12 FPASP EIR/EIS Setting pp. 3A.9-5 to 3A.9-6 Impact 3A.9-6	No	No	Yes
С.	Substantially alter the existing drainage pattern of the site or area, including through the alteration of the course of a stream or river, in a manner which would result in substantial erosion or siltation on- or off-site?	RR EIR Setting 4.7-11 to 4.7-15 Impact 4.7-10 FPASP EIR/EIS Setting pp. 3A.9-1 to 3A.9-5 Impacts 3A.9-1 and 3A.9-3	No	No	Yes
d.	Substantially alter the existing drainage pattern of the site or area, including through the alteration of the course of a stream or river, or substantially increase the rate or amount of surface runoff in a manner which would result in flooding on- or off-site?	RR EIR Setting 4.7-11 to 4.7-15 Impact 4.7-10 FPASP EIR/EIS Setting pp. 3A.9-1 to 3A.9-5 Impacts 3A.9-2	No	No	Yes
e.	Create or contribute runoff water which would exceed the capacity of existing or planned storm water drainage systems or provide substantial additional sources of polluted runoff?	RR EIR Setting 4.7-1 to 4.7-5 and 4.7-11 to 4.7-15 Impact 4.7-11 FPASP EIR/EIS Setting pp. 3A.9-1 to 3A.9-5 Impacts 3A.9-1 and 3A.9-3	No	No	Yes
f.	Otherwise substantially degrade water quality?	RR EIR Setting 4.7-1 to 4.7-5 and 4.7-11 to 4.7-15 Impact 4.7-1	No	No	Yes

	Environmental Issue Area	Where Topic Was Analyzed in the RR EIR or FPASP EIR/EIS	Any New Circumstances Involving New Significant Impacts or Substantially More Severe Impacts?	Any New Information Requiring New Analysis or Verification?	Do Prior Environmental Documents Mitigations Address/Resolve Impacts?
9.	Hydrology and Water Quality. Would the p	roject:			
		FPASP EIR/EIS Setting pp. 3A.9-6 to 3A.9-9 Impacts 3A.9-1 and 3A.9-3			
g.	Place housing within a 100-year flood hazard area as mapped on a federal Flood Hazard Boundary or Flood Insurance Rate Map or other flood hazard delineation map?	RR EIR Setting 4.0-3 No Impact FPASP EIR/EIS Setting pp. 3A.9-5 to 3A.9.1-7 Impact 3A.9-5	No	No	Yes
h.	Place within a 100-year flood hazard area structures which would impede or redirect flood flows?	RR EIR Setting4.0-3 No Impact FPASP EIR/EIS Setting pp. 3A.9-5 to 3A.9.1-7 Impact 3A.9-5	No	No	Yes
i.	Expose people or structures to a significant risk of loss, injury or death involving flooding, including flooding as a result of the failure of a levee or dam?	RR EIR Setting 4.0-3 No Impact FPASP EIR/EIS Setting p. 3A.9-20 Impact 3A.9-4	No	No	Yes
j.	Inundation by seiche, tsunami, or mudflow?	RR EIR Setting 4.0-3 No Impact FPASP EIR/EIS Setting pp. 3A.7-5 No Impact	No	No	NA

4.9.1 Discussion

No substantial change in the environmental and regulatory settings related to hydrology and water quality as described in the Russell Ranch EIR Chapter 4.7, Public Services, Utilities, and Hydrology, has occurred since certification of the Russell Ranch EIR in 2015. The project would add additional units above what was analyzed in Russell Ranch EIR; however, the number of units in the project would be fewer than what was analyzed in the FPASP EIR/EIS (by 116 units). The same land area would be developed, resulting in the same types of impacts as previously analyzed. The project would continue to be subject to the mitigation measures identified and/or refined in the Russell Ranch EIR. MacKay & Somps evaluated the storm drainage system and concluded that the project design would maintain impacts equal to or below the existing predeveloped condition (Appendix G). The proposed changes would not change the use of groundwater and would not result in any new or substantially more significant flood hazards. No new or substantially more severe hydrology or water quality impacts would occur.

Mitigation Measures

The following plan-level mitigation measures were referenced in the FPASP EIR/EIS analysis and incorporated by reference into the Russell Ranch EIR and would continue to remain applicable if the project were approved.

- Mitigation Measure 3A.9-1: Acquire appropriate regulatory permits and prepare and implement SWPPP and BMPs.
- Mitigation Measure 3A.9-2: Prepare and submit final drainage plans and implement requirements contained in those plans.
- ▲ Mitigation Measure 3A.9-3: Develop and implement a BMP and water quality maintenance plan.
- Mitigation Measure 3A.9-4: Inspect and evaluate existing dams within and upstream of the project site and make improvements if necessary.

As described in the Russell Ranch EIR, with implementation of these measures, hydrology and water quality impacts would be reduced to a less-than-significant level.

CONCLUSION

No new circumstances or project changes have occurred nor has any new information been found requiring new analysis or verification. Therefore, the conclusions of the Russell Ranch EIR remain valid and approval of the proposed amendment to the FPASP would not result in new or substantially more severe significant impacts to hydrology and water quality.

4.10 LAND USE AND PLANNING

	Environmental Issue Area	Where Topic Was Analyzed in the RR EIR or FPASP EIR/EIS	Any New Circumstances Involving New Significant Impacts or Substantially More Severe Impacts?	Any New Information Requiring New Analysis or Verification?	Do Prior Environmental Documents Mitigations Address/Resolve Impacts?
10.	Land Use and Planning. Would the project				
a.	Physically divide an established community?	RR EIR Setting 4.5-1 to 4.5-12 No Impact FPASP EIR/EIS Setting p. 3A.10-1 No Impact	No	No	NA
b.	Conflict with any applicable land use plan, policy, or regulation of an agency with jurisdiction over the project (including, but not limited to the general plan, specific plan, local coastal program, or zoning ordinance) adopted for the purpose of avoiding or mitigating an environmental effect?	RR EIR Setting 4.5-1 to 4.5-17 Impacts 4.5-1 to 4.5-3 FPASP EIR/EIS Setting pp. 3A.10-4 to 3A.10-28 Impacts 3A.10-1 and 3A.10-2	No	No	NA
C.	Conflict with any applicable habitat conservation plan or natural community conservation plan?	RR EIR Setting 4.5-1 to 4.5-10 No Impact FPASP Impact 3A.3-7	No	No	NA

4.10.1 Discussion

No substantial change in the environmental and regulatory settings related to land use and planning, as described in the Russell Ranch EIR Chapter 4.5, Land Use and Planning, has occurred since certification of the Russell Ranch EIR in 2015.

There is no existing community that would be divided by this development and no approved habitat conservation plan, natural community conservation plan, or local, regional, or state habitat conservation plan has yet been adopted and the draft South Sacramento HCP does not include the City of Folsom. The Russell Ranch EIR found that no mitigation was needed as the project would not have a significant effect related to land use or planning. The project would not create new or substantially more significant impacts.

Mitigation Measures

None required.

CONCLUSION

No new circumstances or project changes have occurred nor has any new information been identified requiring new analysis or verification. Therefore, the conclusions of the Russell Ranch EIR remain valid and approval of the project would not result in new or substantially more severe significant impacts to land use and planning.

4.11 MINERAL RESOURCES

	Environmental Issue Area	Where Topic Was Analyzed in the RR EIR or FPASP EIR/EIS	Any New Circumstances Involving New Significant Impacts or Substantially More Severe Impacts?	Any New Information Requiring New Analysis or Verification?	Do Prior Environmental Documents Mitigations Address/Resolve Impacts?
11.	Mineral Resources. Would the Project:				
a.	Result in the loss of availability of a known mineral resource that would be of value to the region and the residents of the state?	RR EIR Setting 4.0-3 No Impact FPASP EIR/EIS Setting pp. 3A.7-12 and 3A.7- 13 Impacts 3A.7-8, 3A.7-9	No	No	NA
b.	Result in the loss of availability of a locally- important mineral resource recovery site delineated on a local general plan, specific plan or other land use plan?	RR EIR Setting 4.0-3 No Impact FPASP EIR/EIS Setting pp. 3A.7-12 and 3A.7- 13 Impacts 3A.7-8, 3A.7-9	No	No	NA

4.11.1 Discussion

There have been no substantial changes in the environmental and regulatory settings related to mineral resources since that described in the Russell Ranch EIR and FPASP EIR/EIS. The Russell Ranch EIR details how the project area is not identified as containing locally important mineral resources that would be considered to have local, regional, or statewide importance by either the City of Folsom or Sacramento County General Plans. The only source of minerals on the project site is around the Alder Creek drainage area which would not be developed as part of this project. The project would be located on the same area of land as that examined in the Russell Ranch EIR and would not impact the mineral resources. No new or substantially more severe mineral resources impacts would occur.

Mitigation Measures

None required.

CONCLUSION

No new circumstances or project changes have occurred nor has any new information been found requiring new analysis or verification. Therefore, the conclusions of the Russell Ranch EIR remain valid and approval of the project would not result in new or substantially more severe significant impacts to mineral resources.

4.12 NOISE

	Environmental Issue Area	Where Topic Was Analyzed in the RR EIR or FPASP EIR/EIS	Any New Circumstances Involving New or Substantially More Severe Significant Impacts?	Any Substantially Important New Information Requiring New Analysis or Verification?	Do Prior Environmental Documents' Mitigations Address/Resolve Impacts?
12.	Noise. Would the project result in:	1994 - 1995 - 1997 - 1997 - 1997 - 1997 - 1997 - 1997 - 1997 - 1997 - 1997 - 1997 - 1997 - 1997 - 1997 - 1997 -			
a.	Exposure of persons to or generation of noise levels in excess of standards established in the local general plan or noise ordinance, or applicable standards of other agencies?	RR EIR Setting 4.6.2 to 4.6.3 Impact 4.6-1, 4.6-2, and 4.6-3.	No	No	Yes
		FPASP EIR/EIS Setting p. 3A.11-12 to 3A.11- 17 Impacts 3A.11-4, 3A.11-5, and 3A.11-7			
b.	Exposure of persons to or generation of excessive groundborne vibration or groundborne noise levels?	RR EIR Setting 4.6.2 to 4.6.3 Impact 4.6-1 and 4.6-3. FPASP EIR/EIS Setting p. 3A.11-4 Impact 3A.11-3	No	No	NA
с.	A substantial permanent increase in ambient noise levels in the project vicinity above levels existing without the project?	RR EIR Setting 4.6.2 to 4.6.3 Impact 4.6-2 and 4.6-4. FPASP EIR/EIS Setting pp. 3A.11-5 to 3A.11-11 Impacts 3A.11-4, 3A.11-5, and 3A.11-7	No	No	Yes
d.	A substantial temporary or periodic increase in ambient noise levels in the project vicinity above levels existing without the project?	RR EIR Setting 4.6.2 to 4.6.3 Impact 4.6-1. FPASP EIR/EIS Setting pp. 3A.11-5 to 3A.11-11 Impact	No	No	NA
e.	For a project located within an airport land use plan or where such a plan has not been adopted, within two miles of a public airport or public use airport, would the project expose people residing or working in the project area to excessive noise levels?	RR EIR Setting 4.6.2 to 4.6.3 No Impact FPASP EIR/EIS Setting pp. 3A.11-5, 3A.11-10, 3A.11-11 Impact 3A.11-6 overflight	No	No	NA
	For a project within the vicinity of a private airstrip, would the project expose people residing or working in the project area to excessive noise levels?	RR EIR Setting 4.6.2 to 4.6.3 No Impact	No	No	NA

	Environmental Issue Area	Where Topic Was Analyzed in the RR EIR or FPASP EIR/EIS	Any New Circumstances Involving New or Substantially More Severe Significant Impacts?	Any Substantially Important New Information Requiring New Analysis or Verification?	Do Prior Environmental Documents' Mitigations Address/Resolve Impacts?
12.	Noise. Would the project result in:				
		FPASP EIR/EIS Setting pp. 3A.11-5, 3A.11-10, 3A.11-11 No Impact			ž

4.12.1 Discussion

No substantial change in the environmental and regulatory settings related to noise and vibration, described in the Russell Ranch EIR, Chapter 4.6, Noise, has occurred since certification of the EIR in 2015. No new noise sources or new sensitive receptors have been introduced near the planning area. The current application includes construction of additional units compared to that evaluated in the Russell Ranch EIR, but, as described in Section 4.16, Transportation/Traffic, the adult housing units would result in a lower trip generation rate and fewer trips overall. This reduction would lead to a minimal reduction in traffic-related noise. There are no other noise impact changes related to this project. In September 2017 (Appendix D), j.c. brennan & associates, Inc. reviewed the project and the mitigation measures to determine if any changes would need to be made to respond to the changes in the project. "Barrier heights, Barrier heights as described in Mitigation Measure 4.6-3(a) and in Table 4.6-12, and Figure 4.6-2 of the Russell Ranch EIR are appropriate based upon the grading plans" (j.c brennan & associates 2017). Similar to what was discussed in the Russell Ranch EIR, they found that the mitigation measures, with a few changes (reflected below) would be sufficient to reduce the potential impact related to noise to less than significant. Nothing about the project changes would alter the conclusions of the Russell Ranch EIR or would be different from the issues identified and analyzed in the FPASP EIR/EIS.

Mitigation Measures

The following plan-level mitigation measures were referenced in the FPASP EIR/EIS analysis and incorporated by reference into the Russell Ranch EIR and would continue to remain applicable if the project were approved. Where clarifying text was provided during the review by j.c. brennan & associates, Inc., the full mitigation measure is included below.

- Mitigation Measure 3A.11-1: Implement Noise-Reducing Construction Practices, Prepare and Implement a Noise Control Plan, and Monitor and Record Construction Noise near Sensitive Receptors.
- Mitigation Measure 3A.11-3: Implement Measures to Prevent Exposure of Sensitive Receptors to Groundborne Noise or Vibration from Project Generated Construction Activities.
 - To the extent feasible, blasting activities shall not be conducted within 275 feet of existing or future sensitive receptors.
 - To the extent feasible, bulldozing activities shall not be conducted within 50 feet of existing or future sensitive receptors.
 - All blasting shall be performed by a blast contractor and blasting personnel licensed to operate in the State of California.

- A blasting plan, including estimates of vibration levels at the residence closest to the blast, shall be submitted to the enforcement agency for review and approval prior to the commencement of the first blast.
- Each blast shall be monitored and documented for groundbourne noise and vibration levels at the nearest sensitive land use and associated recorded submitted to the enforcement agency.
- To reduce the potential for annoyance because of blasting and blast-induced air overpressures, the peak value overpressures should not exceed 0.01 psi (equivalent to 110 dB Linear) at the nearest property line, which prevents damage or undue annoyance at neighboring properties. To the extent possible, blasting contractors will design blasts so that a worst-case blast would not exceed 0.01 psi. This generally is done through blast charge and interval delays.
- Mitigation Measure 3A.11-5: Implement Measures to Reduce Noise from Project-Generated Stationary Sources.

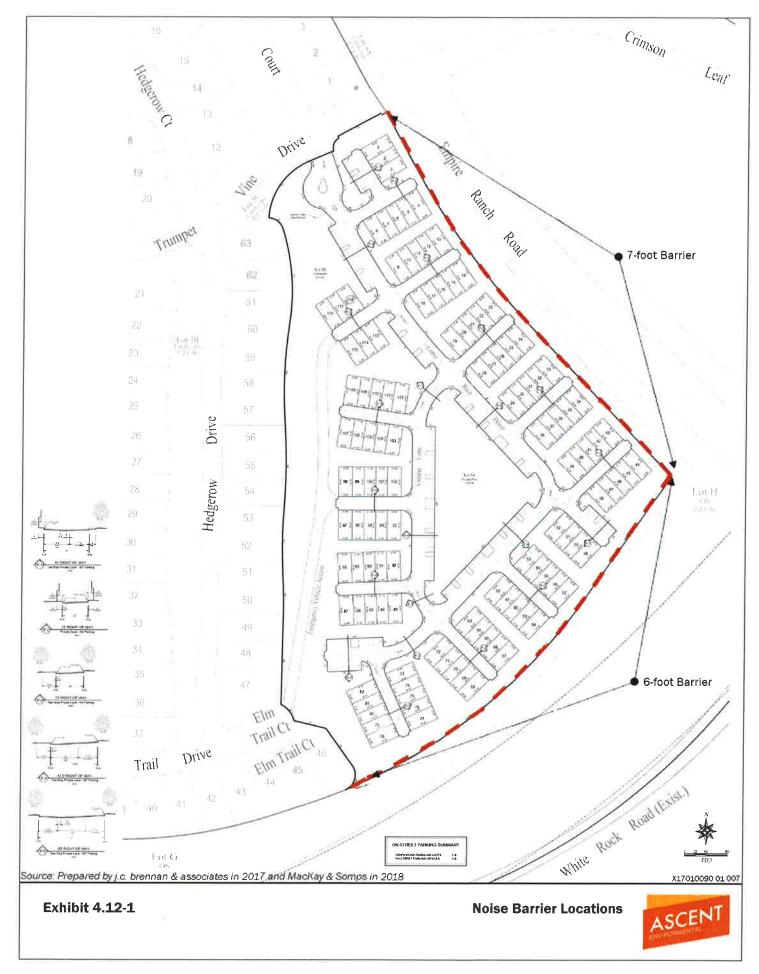
The following project-specific mitigation measures were referenced in the Russell Ranch EIR and would continue to remain applicable if the project were approved. In addition, the map related to Mitigation Measure 4.6-3(a) was updated to show where noise barriers are required for this project (see Exhibit 4.12-1):

- Mitigation Measure 4.6-3(a): Construct noise barriers along U.S. 50, White Rock Road, and Empire Ranch Road, and conduct site-specific acoustical analysis to confirm that the development would meet the adopted City noise standard.
- Mitigation Measure 4.6-3(c): Implement mechanical ventilation in all residential land uses to promote acoustical isolation.

The Russell Ranch EIR concluded that with plan- and project-level mitigation, buildout of the project would result in less-than-significant impacts related to noise.

CONCLUSION

No new circumstances or project changes have occurred nor has any new information been found requiring new analysis or verification. Therefore, the conclusions of the Russell Ranch EIR remain valid and approval project would not result in new or substantially more severe significant noise impacts. No additional analysis is required.



4.13 POPULATION AND HOUSING

	Environmental Issue Area	Where Topic Was Analyzed in the RR EIR or FPASP EIR/EIS	Any New Circumstances Involving New Significant Impacts or Substantially More Severe Impacts?	Any New Information Requiring New Analysis or Verification?	Do Prior Environmental Documents Mitigations Address/Resolve Impacts?	
13.	3. Population and Housing. Would the project:					
a.	Induce substantial population growth in an area, either directly (for example, by proposing new homes and businesses) or indirectly (for example, through extension of roads or other infrastructure)?	RR EIR Appendix C FPASP EIR/EIS Setting pp. 3A.13-1 to 3A.13-6 Impacts 3A.13-1, 3A.13-2	No	No	NA	
b.	Displace substantial numbers of existing housing, necessitating the construction of replacement housing elsewhere?	RR EIR Appendix C FPASP EIR/EIS Impact 3A.13-3	No	No	NA	
C.	Displace substantial numbers of people, necessitating the construction of replacement housing elsewhere?	RR EIR Appendix C FPASP EIR/EIS Impact 3A.13-3	No	No	NA	

4.13.1 Discussion

No substantial change in the regulatory settings related to population and housing has occurred, as described in the Russell Ranch EIR, Appendix C, Section XIII, Population and Housing since the EIR was certified in 2015. The project site is currently vacant and does not have any on-site housing so there would be no displacement of existing housing or people. This project would create some additional residents but nothing greater than was analyzed in the FPASP EIR/EIS.

Population is estimated based on an average number of persons per dwelling unit and differs between multifamily and single-family units. In addition, age-restricted housing has a separate average number of persons per dwelling unit. Using standard persons per household, there is a slight increase in estimated population (+55 persons) as shown in Tables 2-1 through 2-3 of this document However, even with this increase of 55 persons, the overall population would be lower than the population estimated in the FPASP EIR/EIS which allocated a total of 1,143 units as compared to the proposed total of 1,027 units. This does not constitute a substantial change in growth compared to that evaluated in the Russell Ranch EIR. No new significant population and housing impacts would occur.

Mitigation Measures

None required.

CONCLUSION

No new circumstances or project changes have occurred nor has any new information been found requiring new analysis or verification. Therefore, the conclusions of the Russell Ranch EIR remain valid and approval of the project would not result in new or substantially more severe significant impacts to population and housing.

4.14 PUBLIC SERVICES

	Environmental Issue Area	Where Impact Was Analyzed in the RR EIR and FPASP EIR/EIS	Any New Circumstances Involving New Significant Impacts or Substantially More Severe Impacts?	Any New Information Requiring New Analysis or Verification?	Do Prior Environmental Documents Mitigations Address/Resolve Impacts?
14.	Public Services.				
a.	Would the project result in substantial adverse physical impacts associated with the provision of new or physically altered governmental facilities, need for new or physically altered governmental facilities, the construction of which could cause significant environmental impacts, to maintain acceptable service ratios, response times or other performance objectives for any public services:				
	i. Fire protection?	RR EIR Setting 4.7-6 to4.7-7 and 4.7-21 to 4.7-22 Impact 4.7-5 FPASP EIR/EIS Setting pp. 3A.14-1 to 3A.14-2 Impacts 3A.14-1, 3A.14-2, 3A.14-3	No	No	Yes
		RR EIR Setting 4.7-5 to 4.7-6 Impact 4.7-4 FPASP EIR/EIS Setting pp. 3A.14-2 to 3A.14-3 Impact 3A.14-4	No	No	NA
		RR EIR Setting 4.7-7 to 4.7-8 Impact 4.7-6 FPASP EIR/EIS Setting pp. 3A.14-3 to 3A.14-5 Impacts 3A.14-5, 3A.14-6	No	No	Yes
	iv. Parks?	See below in Section 4.15, Recreation			

4.14.1 Discussion

No substantial change in the environmental and regulatory settings related to public services, described in the Russell Ranch EIR, Chapter 4.7, Public Services, has occurred since the certification of EIR in 2015. The project would not lead to any changes to the public service needs presented in the Russell Ranch EIR. As stated in Section 4.13, above, no substantial increase in population is anticipated to occur. In addition, the FPASP EIR/EIS accounted for a larger population in this area and the associated public facilities and services. The project would continue to be required to pay its fair share for facilities and services. Similar to

what was discussed in the Russell Ranch EIR, the project has potential for some impacts to fire protection services; however, the project would continue to be subject to mitigation measures which would reduce the impacts to less than significant. No new or substantially more severe public service impacts would occur.

Mitigation Measures

The following mitigation measures were referenced in the FPASP EIR/EIS analysis and would continue to remain applicable if the project were approved.

- Mitigation Measure 3A.14-2: Incorporate California Fire Code; City of Folsom Fire Code Requirements; and EDHFD Requirements, if necessary, into project design and submit project design to the City of Folsom Fire Department for review and approval.
- ▲ Mitigation Measure 3A.14-3: Incorporate fire flow requirements into project designs.

As described in the Russell Ranch EIR, with implementation of these measures, public services impacts would be reduced to a less-than-significant level.

CONCLUSION

No new circumstances or project changes have occurred nor has any new information been found requiring new analysis or verification. Therefore, the conclusions of the Russell Ranch EIR remain valid and approval of the project would not result in new or substantially more severe significant impacts to public services.

4.15 RECREATION

	Environmental Issue Area	Where Topic Was Analyzed in the RR EIR or FPASP EIR/EIS	Any New Circumstances Involving New Significant Impacts or Substantially More Severe Impacts?	Any New Information Requiring New Analysis or Verification?	Do Prior Environmental Documents Mitigations Address/Resolve Impacts?		
15.	15. Recreation.						
а.	Would the project increase the use of existing neighborhood and regional parks or other recreational facilities such that substantial physical deterioration of the facility would occur or be accelerated?	RR EIR Setting 4.7-8 to 4.7-11 Impact 4.7-8 FPASP EIR/EIS Setting pp. 3A.12-1 to 3A.12-11 Impacts 3A.12-1, 3A.12-2	No	No	NA		
b.	Does the project include recreational facilities or require the construction or expansion of recreational facilities which might have an adverse physical effect on the environment?	RR EIR Setting 4.7-8 to 4.7-11 Impact 4.7-8 FPASP EIR/EIS Setting pp. 3A.12-1 to 3A.12-11 Impact 3A.12-1	No	No	NA		

4.15.1 Discussion

No substantial change in regulatory settings related to recreation, described in the Russell Ranch EIR Chapter 4.7, Public Services, Utilities, and Hydrology, has occurred since the certification of the Russell Ranch EIR in 2015. Currently, the project site is empty without existing neighborhood and regional parks so there would not be a significant impact upon parks in the area. The plan would also not have a significant impact upon the environment with regards to constructing a park. The plan includes open spaces that could be used as recreation. These open spaces were included in previous analyses in the Russell Ranch EIR and FPASP EIR/EIS. As discussed in the project description, Quimby park dedication requirements are satisfied by parks located throughout the entire FPASP area, with the project contributing its fair share through dedication of 5.3 acres of neighborhood parkland within the project and payment of an in-lieu fee pursuant to the Public Facilities Financing Plan (PFFP) for the FPASP area. Nothing about the project changes, including the estimated population increase by 8 persons, would alter the conclusions of the Russell Ranch EIR.

Mitigation Measures

None required.

CONCLUSION

No new circumstances or project changes have occurred nor has any new information been identified requiring new analysis or verification. Therefore, the conclusions of the Russell Ranch EIR remain valid and approval of project would not result in new or substantially more severe significant impacts to recreation.

4.16 TRANSPORTATION/TRAFFIC

	Environmental Issue Area	Where Topic Was Analyzed in the RR EIR or FPASP EIR/EIS	Any New Circumstances Involving New Significant Impacts or Substantially More Severe Impacts?	Any New Information Requiring New Analysis or Verification?	Do Prior Environmental Documents Mitigations Address/Resolve Impacts?
16.	Transportation/Traffic. Would the	project:	ant ging		
а.	Conflict with an applicable plan, ordinance or policy establishing measures of effectiveness for the performance of the circulation system, taking into account all modes of transportation including mass transit and non-motorized travel and relevant components of the circulation system, including but not limited to intersections, streets, highways and freeways, pedestrian and bicycle paths, and mass transit?	RR EIR Setting pp. 4.8-1 to 4.8-23 Impacts 4.8-1, 4.8-2, 4.8-3 FPASP Setting pp. 3A.15-2 to 3A.15-24 Impacts 3A.15-1, 3A.15-2, 3A.15-4	No	No	Yes
b.	Conflict with an applicable congestion management program, including, but not limited to level of service standards and travel demand measures, or other standards established by the county congestion management agency for designated roads or highways?	RR EIR Setting pp. 4.8-1 to 4.8-23 Impacts 4.8-1, 4.8-2, 4.8-3 FPASP Setting pp. 3A.15-2 to 3A.15-24 Impacts 3A.15-1, 3A.15-2, 3A.15-4	No	No	Yes
C.	Result in a change in air traffic patterns, including either an increase in traffic levels or a change in location that results in substantial safety risks?	Not addressed, no impact	No	No	NA
d.	Substantially increase hazards due to a design feature (e.g., sharp curves or dangerous intersections) or incompatible uses (e.g., farm equipment)?	Not addressed, no impact	No	No	NA
e.	Result in inadequate emergency access?	Discussed under 4.14, Public Services	No	No	Yes
f.	Conflict with adopted policies, plans, or programs regarding public transit, bicycle, or pedestrian facilities, or otherwise decrease the performance or safety of such facilities?	RR EIR Setting pp. 4.8-1 to 4.8-23 Impacts 4.8-1, 4.8-4, 4.8-5 FPASP Setting pp. 3A.15-2 to 3A.15-24	No	No	NA

4.16.1 Discussion

No substantial change in the environmental and regulatory settings related to transportation/traffic, as described in Chapter 4.8, Transportation, Traffic, and Circulation, has occurred since certification of the Russell Ranch EIR. Fehr & Peers conducted an analysis of the project change's potential impact on the transportation system in a January 2018 memo (Appendix A).

The project would result in a change to residential land uses and total number of residential units from that approved in the Russell Ranch EIR. The Russell Ranch EIR evaluated traffic impacts from 903 residential dwelling units, of which 789 were detached single-family units and 114 were multi-family units. The project would result in an increase of the total number of dwelling units to 1,027, of which 587 would be detached single-family units (no age restrictions), 208 would be age-restricted detached single-family units, and 232 would be multi-family units.

The change in trip generation was computed using trip rates contained in Trip Generation Manual, 9th Edition, published by the Institute of Transportation Engineers. Table 4.16-1 presents the resulting trip generation of the plan approved in the Russell Ranch EIR and the project.

As shown, the project would result in a decrease in trip generation by 231 daily trips, 27 AM peak hour trips, and 52 PM peak hour trips, as compared to the plan analyzed within the Russell Ranch EIR. Thus, in all three key time periods (i.e., daily, AM peak hour, and PM peak hour), the project would generate less traffic than the approved Russell Ranch land use plan. Even though the number of proposed units is higher than currently approved, the shift of unit type from single family to multi family and to age restricted results in a decrease in total trips.

	Approved Entitlements (for Lots 24-32)				Proposed Project (Lots 24-32)			
	Units	Daily	AM Peak Hour	PM Peak Hour	Units	Daily	AM Peak Hour	PM Peak Hour
Single Family Residential	789	7,511	592	789	587	5,588	440	587
Age-Restricted Residential	0	0	0	0	208	907	64	77
Multi-Family Residential	114	758	58	71	232	1,543	118	144
Total	903	8,269	650	860	1,027	8,038	622	808

Table 4.16-1Trip Generation Comparison

Source: Fehr & Peers 2018 (Appendix A)

Note: As shown in Appendix A, age-restricted residential land uses have much lower trip generation rates than residential units with no age restrictions and do not contribute significantly to peak hour traffic.

Cumulative Impacts Discussion

The Russell Ranch EIR was completed in 2015. The transportation/circulation chapter of that EIR included an evaluation of cumulative traffic impacts under Year 2035 traffic conditions. Cumulative impacts refer to the combined effect of project impacts with the impacts of other past, present, and reasonably foreseeable future projects. This cumulative impact analysis does not rely on a list of specific pending, reasonably foreseeable development proposals in the vicinity of the project; rather, it relies on existing and future development accommodated under the City of Folsom General Plan, which is included in regional travel demand modeling.

The SACOG regional traffic model was used to forecast cumulative year 2035 traffic volumes both within and outside of the FPASP area. The resulting cumulative scenario included buildout of the Russell Ranch development as well as the surrounding FPASP. The model also included land use growth in other portions of Folsom as well as the surrounding six-county region.

The year 2035 traffic model assumed a substantial increase in land use development north of US 50 as anticipated by the Folsom General Plan. As the Russell Ranch EIR had assumed a substantial amount of development north of US 50 under Year 2035, the proposed land use change would not result in any new significant traffic impacts under cumulative conditions.

Therefore, the project would not introduce new or substantially more significant impacts than was analyzed in prior environmental documents and no additional environmental review is required.

Mitigation Measures

The following mitigation measures were referenced in the Russell Ranch EIR analysis and would continue to remain applicable if the project were approved.

- Mitigation Measure 4.8-1 Construction traffic and parking management plan.
- Mitigation Measure 4.8-2(a) Fair share costs towards the modification to the westbound approach to the East Bidwell Street/Iron Point Road intersection.
- Mitigation Measure 4.8-2(b) Fair share through the PFFP fee towards a westbound right-turn lane to the White Rock Road/Placerville Road intersection.
- Mitigation Measure 4.8-3 Pay CIP fee, towards the construction of auxiliary lanes on US 50 from Sunrise Boulevard to East Bidwell Street/Scott Road.
- Mitigation Measure 4.8-6 Fair share fee towards the addition of right of way and add a channelized westbound right-turn lane to the Scott Road/Easton Valley Parkway intersection.

The FPASP EIR/EIS, and subsequently the Russell Ranch EIR, concluded that impacts to level of service of some facilities (intersection and freeway access ramps) would remain significant and unavoidable even with implementation of recommended mitigation. No additional mitigation measures are available to reduce or eliminate the impacts.

CONCLUSION

The January 2018 trip generation analysis determined that, although the number of proposed units for the project is higher than the number of units approved under the Russell Ranch EIR, the new mix of housing results in a decrease in total daily, AM peak hour, and PM peak hour trips. Further, the projected cumulative traffic operating conditions have not changed substantially since the Russell Ranch EIR was certified.

Thus, no new circumstances or project changes have occurred, nor has any new information been identified, requiring new analysis or verification. Therefore, the conclusions of the Russell Ranch EIR and FPASP EIR/EIS remain valid and approval of the project would not result in new or substantially more severe significant impacts to transportation.

4.17 UTILITIES AND SERVICE SYSTEMS

	Environmental Issue Area	Where Impact Was Analyzed in the RR EIR and FPASP EIR/EIS	Any New Circumstances Involving New Significant Impacts or Substantially More Severe Impacts?	Any New Information Requiring New Analysis or Verification?	Do Prior Environmental Documents Mitigations Address/Resolve Impacts?
17.	. Utilities and Service Systems. Would the	project:			the provident of the
a.	Exceed wastewater treatment requirements of the applicable Regional Water Quality Control Board?	RR EIR Setting 4.7-4 and 4.7-18 Impacts 4.7-1 and 4.7- 2 FPASP EIR/EIS Setting pp. 3A.16-1 to 3A.16-3 and 3A.18-1 to 3A.18-6 Impacts 3A.16-1, 3A.16-2, 3A.18-2, 3A.16-3, 3A.16-4, 3A.16-5	No	No	Yes
b.	Require or result in the construction of new water or wastewater treatment facilities or expansion of existing facilities, the construction of which could cause significant environmental effects?	RR EIR Setting 4.7-4 and 4.7-18 Impact 4.7-2 FPASP EIR/EIS Setting pp. 3A.16-1 to 3A.16-3 and 3A.18-1 to 3A.18-6 Impacts 3A.16-1, 3A.16-2, 3A.18-2, 3A.16-3, 3A.16-4, 3A.16-5	No	No	Yes
C.	Require or result in the construction of new storm water drainage facilities or expansion of existing facilities, the construction of which could cause significant environmental effects?	RR EIR Setting 4.7-11 to 4.7-14 Impact 4.7-10 FPASP EIR/EIS Setting p. 4-68	No	No	Yes
d.	Have sufficient water supplies available to serve the project from existing entitlements and resources, or are new or expanded entitlements needed?	RR EIR Setting 4.7-11 to 4.7-14 Impact 4.7-10 FPASP EIR/EIS Setting pp. 3A.18-1 to 3A.18-6 Impact 3A.18-1	No	No	Yes
e.	Result in a determination by the wastewater treatment provider which serves or may serve the project that it has adequate capacity to serve the project's projected demand in addition to the provider's existing commitments?	RR EIR Setting 4.7-11 to 4.7-14 Impact 4.7-10 FPASP EIR/EIS Setting pp. 3A.16-1 to 3A.16-3 Impacts 3A.16-2, 3A.16-3, 3A.16-4, 3A.16-5	No	No	Yes

	Environmental Issue Area	Where Impact Was Analyzed in the RR EIR and FPASP EIR/EIS	Any New Circumstances Involving New Significant Impacts or Substantially More Severe Impacts?	Any New Information Requiring New Analysis or Verification?	Do Prior Environmental Documents Mitigations Address/Resolve Impacts?
17.	Utilities and Service Systems. Would the p	roject:			
f	Be served by a landfill with sufficient permitted capacity to accommodate the project's solid waste disposal needs?	RR EIR Setting Impact 4.7-3 FPASP EIR/EIS Setting pp. 3A.16-3 to 3A.16-4 Impacts 3A.16-6, 3A.16-7	No	No	NA
g.	Comply with federal, state, and local statutes and regulations related to solid waste?	RR EIR Setting 4.7-5 Impact 4.7-3 FPASP EIR/EIS Setting p. 3A.16-4 Impacts 3A.16-6, 3A.16-7	No	No	NA
h.	Create demand for natural gas, electricity, telephone, and other utility services that cannot be met.	RR EIR Setting 4.7-11 Impact 4.7-9 FPASP EIR/EIS Setting pp. 3A.16-5 to 3A.16-7 Impacts 3A.16-8, 3A.16-9, 3A.16-10, 3A.16-11	No	No	NA
i.	Result in inefficient, wasteful, and unnecessary consumption of energy.	RR EIR Setting 4.7-11 Impact 4.7-9 FPASP EIR/EIS Setting pp. 3A.16-5to 3A.16-6, 3A.16-8 Impact 3A.16-12	No	No	NA

4.17.1 Discussion

No substantial change in environmental and regulatory settings related to utilities and service systems as described in Russell Ranch EIR Chapter 4.7, Public Services, Utilities, and Hydrology, has occurred since certification of the Russell Ranch EIR in 2015. The analysis was done in the middle of a drought which lasted from 2012 to 2017 (DWR 2017) and considered conservation efforts as part of the analysis. In addition, the current approved entitlements for FPASP include the addition of recycled water infrastructure to allow for water reuse in the future (RR EIR, Appendix C). The project would not substantially increase water demand or change the type of structures analyzed in the utilities section of the Russell Ranch EIR. Both the FPASP and Russell Ranch EIR examined the potable water needs for plan area. MacKay & Somps reviewed the project in January 2018 to determine whether the water supply would be sufficient (MacKay & Somps 2018a and MacKay & Somps 2018b). The water supply agreement for the FPASP area provides an overall cap of 5,600 acre-feet per year (Appendix E). With the changes to the project, Russell Ranch would maintain the same level of water use as the approved entitlements; the project area would continue to require 191 acre-feet of water per year (Appendix F).

MacKay & Somps also reviewed the wastewater and sewer transmission infrastructure requirements and compared the wastewater generation and sewer flow estimates for both the existing approved entitlements and the proposed land use changes in Appendix H. Per the memo in Appendix H, the analysis concludes the project would generate 0.1165 million gallons a day (mgd) Average Dry Weather Flow (ADWF) of effluent compared to the existing entitlements of 0.1060 mgd. The difference of 0.0105 mgd is considered insignificant (MacKay & Somps 2018c). A sewer master plan was prepared for the entire FPASP area which assumed 1,119 units would be developed in the Russell Ranch area (as shown in Table 1-1). The analysis conducted as part of the sewer master plan showed that the total flow of sewer and wastewater into the Sacramento Regional County Sanitation District (Regional San) system would be 6.23 mgd ADWF and 11.1 mgd in Peak Wet Weather Flow (PWWF) conditions. The Regional San Interceptor Master Plan prepared in 2000 provided for a flow excess of this demand. All the pipelines conveying the flow from the site to the regional Folsom South Lift Station have been planned and constructed to date at a capacity (maximum depth of flow to diameter of pipe) of not to exceed 0.7 full. The Regional San Interceptor Master Plan analyzed all the pipelines within the FPASP area and determined that flow in all pipelines would be substantially less than 0.7 full. Thus, the minor increase can be accommodated from the project site to the connection with Regional San. The increase in sewer flow caused by this project, if approved, would be accommodated without need to change the wastewater and sewer transmission facilities. Per Mitigation Measure 3A.16-1, before receiving final map approval, the applicant must show proof that an adequate wastewater conveyance system either has been constructed or is ensured through payment of the City's facilities augmentation fee. With the inclusion of this mitigation measure, the Russell Ranch EIR found that impacts to wastewater transmission and treatment facilities would be less than significant. As described in Appendix H, this project would not substantially change the conclusions of the Russell Ranch EIR.

The FPASP EIR/EIS analyzed the potential impacts to solid waste capacity for a higher unit count and determined that the landfill has adequate capacity and no mitigation measures were required to ensure that the impact would less than significant (RR EIR pp. 4.7 - 51). The appropriate landfills have enough capacity to serve both during construction and after build out.

MacKay & Somps evaluated the storm drainage system and concluded that the project design would maintain impacts equal to or below the existing predeveloped condition, as described in Appendix G (MacKay & Somps 2017.

No other changes related to storm drainage facilities, solid waste services, or electricity or natural gas services are proposed. No new significant or substantially more severe environmental impacts would occur.

Mitigation Measures

The following plan-level mitigation measures were referenced in the FPASP EIR/EIS analysis and incorporated by reference into the Russell Ranch EIR and would continue to remain applicable if the project were approved.

- Mitigation Measure 3A.16-1: Submit proof of adequate on- and off-site wastewater conveyance facilities and implement on- and off-site infrastructure service systems or ensure that adequate financing is secured.
- ▲ Mitigation Measure 3A.16-3: Demonstrate adequate SRWTP wastewater treatment capacity.
- Mitigation Measure 3A.18-1: Submit proof of surface water supply availability.
- Mitigation Measure 3A.18-2a: Submit proof of adequate off-site water conveyance facilities and implement off-site infrastructure service system or ensure that adequate financing is secured.
- Mitigation Measure 3A.3-1a: Design stormwater drainage plans and erosion and sediment control plans to avoid and minimize erosion and runoff to all wetlands and other waters that are to remain on the SPA and use low impact development features.

With implementation of the above measures, impacts related to utilities and service systems would be reduced to a less-than-significant level.

CONCLUSION

No changes in circumstances would result in new or substantially more severe significant environmental impacts related to utilities and service systems. Therefore, the conclusions of the certified Russell Ranch EIR remain valid and no additional analysis is required.

5 LIST OF PREPARERS AND PERSONS CONSULTED

5.1 LIST OF PREPARERS

Ascent Environmental

Amanda Olekszulin	Principal-in-Charge
Elizabeth Boyd	Project Manager
Megan Diliberti	Environmental Planner
Zachary Miller	Transportation Planner
Julia Wilson	AQ/GHG/Noise Analyst
Lisa Merry	GIS Analyst/Graphics
Michele Mattei	Document Production

6 **REFERENCES**

- Abbas Metzker, AICP, Sherri. 2018 (January 16). Consultant Planner. E-mail correspondence with Bonnie Chiu of The New Home Company regarding persons per age-restricted household.
- DWR. 2017. Drought Information. Available: http://www.water.ca.gov/waterconditions/index.cfm. Accessed: December 6, 2017.
- City of Folsom. 2010 (June). Public Draft EIR/EIS for the Folsom South of U.S. Highway 50 Specific Plan Project. SCH #2008092051. Available: http://folsomweb.civica.granicuslabs.com/city_hall/depts/community/annexation/current_documents.asp. Accessed February 8, 2017.
- _____. 2011 (May). Mitigation Monitoring and Reporting Program for the Folsom South of U.S. Highway 50 Specific Plan Project. SCH #2008092051. Available: http://folsomweb.civica.granicuslabs.com/city_hall/depts/community/annexation/current_documents.asp. Accessed February 8, 2017.
- ECORP. 2017a (November 20). Biological Resources Assessment to Support an Amendment to the Folsom Plan Area Specific Plan for the Russell Ranch Phase 2 Project. Prepared for the City of Folsom. Rocklin, CA.
- _____. 2017b (September 27). Cultural Resources Assessment to Support an Amendment to the Folsom Plan Area Specific Plan for the Russell Ranch Project. Prepared for the City of Folsom. Rocklin, CA.
- Fehr & Peers. 2018 (January 8). Russell Ranch Change in Trip Generation & Cumulative Impacts Discussion. Sacramento, CA. Letter memorandum to Bonnie Chiu of The New Home Company.
- j.c. brennan & associates. 2017 (September 29). Review of Noise Mitigation for the Russell Ranch Project Entitlements. Letter memorandum to Elizabeth Boyd of Ascent Environmental.
- MacKay & Somps. 2018a (January 17). Potable Water Demand Chart. Prepared for Bonnie Chiu of The New Home Company.
- _____. 2018b (January 17). Potable Water Demand Comparison. Prepared for Bonnie Chiu of The New Home Company.
- _____. 2018c (January 17). Waste Water and Sewer Transmission Analysis. Prepared for Bonnie Chiu of The New Home Company.
 - _____. 2017 (August 11). Preliminary Storm Drainage Evaluation for the Russell Ranch Phase 2 Development. Letter Memorandum Prepared for Bonnie Chiu of The New Home Company.
- U.S. Environmental Protection Agency. 2017a. Midterm Evaluation of Light-Duty Vehicle Greenhouse Gas Emissions Standards for Model Years 2022-2025. Available: https://www.epa.gov/regulationsemissions-vehicles-and-engines/midterm-evaluation-light-duty-vehicle-greenhouse-gas. Last updated August 10, 2017. Accessed: August 31, 2017.

This page intentionally left blank.

Appendix A

Traffic Memo

Fehr & Peers

Date:January 9, 2018To:Bonnie Chiu – The New Home CompanyFrom:Alan Telford – Fehr & PeersSubject:Russell Ranch – Change in Trip Generation & Cumulative Impacts Discussion

RS15-3345

Change in Trip Generation

The approved Russell Ranch project contains 903 residential dwelling units, of which 789 are detached single-family units and 114 are multi-family units. The New Home Company proposes to increase the total number of dwelling units to 1,027, of which 587 would be detached single-family units, 208 would be age-restricted units, and 232 would be multi-family units. You have asked Fehr & Peers to determine the change in trip generation due to the proposed change in the number and types of residential units.

The change in trip generation was computed using trip rates contained in Trip Generation Manual, 9th Edition, published by the Institute of Transportation Engineers. Table 1 shows the daily, AM peak hour, and PM peak hour trip rates for each residential unit type.

	ITE Code	Daily	AM Peak Hour	PM Peak Hour
Single-Family Residential ²	210	9.52	0.75	1.00
Age-Restricted Residential ³	251	4.36	0.31	0.37
Multi-Family Residential ²	220	6.65	0.51	0.62

 Table 1

 Trip Generation Rates by Residential Unit Type¹

¹ ITE Trip Generation Manual, 9th Edition

² Used average rates

³ Used fitted curve equations:

Daily: Ln(trip ends) = 0.89 * Ln(dwelling units) + 2.06

AM Peak Hour. trip ends = 0.17 * (dwelling units) + 29.95

PM Peak Hour: Ln(trip ends) = 0.75 * Ln(dwelling units) + 0.35

Fehr & Peers

Bonnie Chiu – The New Home Company January 9, 2018 Page 2 of 3

Tables 2 and 3 present the resulting trip generation of the approved and proposed plans. As shown, the proposed plan results in a decrease in trip generation by 231 daily trips, 27 AM peak hour trips, and 52 PM peak hour trips. Even though the number of proposed units is higher than currently approved, the shift of unit type from single-family to multi-family and to age-restricted results in a decrease in total trips.

	Approved Plan				Proposed Plan			
	Units	Daily	AM peak hour	PM peak hour	Units	Daily	AM peak hour	PM peak hour
Single Family Residential	789	7,511	592	789	587	5,588	440	587
Age-Restricted Residential	0	0	0	0	208	907	64	77
Multi-Family Residential	114	758	58	71	232	1,543	118	144
Total	9 03	8,269	650	860	1,027	8,038	622	808

Table 2Approved Plan and Proposed Plan Trip Generation

Table 3 Trip Generation Difference

	Daily	AM Peak Hour	PM Peak Hour
Approved Plan	8,269	650	860
Proposed Plan	8,038	622	808
Difference	-231	-28	-52

Bonnie Chiu – The New Home Company January 9, 2018 Page 3 of 3

Fehr & Peers

Cumulative Impacts Discussion

The Russell Ranch EIR was completed in 2015. The transportation/circulation chapter of that EIR included an evaluation of cumulative traffic impacts under Year 2035 traffic conditions. Cumulative impacts refer to the combined effect of project impacts with the impacts of other past, present, and reasonably foreseeable future projects. This cumulative impact analysis does not rely on a list of specific pending, reasonably foreseeable development proposals in the vicinity of the project; rather, it relies on existing and future development accommodated under the City's General Plan, which is included in regional travel demand modeling.

The SACOG regional traffic model was used to forecast cumulative year 2035 traffic volumes both within and outside of the Specific Plan area. The resulting cumulative scenario included buildout of the Russell Ranch project as well as the surrounding Folsom Plan Area Specific Plan. The model also included land use growth in the other portions of Folsom as well as the surrounding six-county region.

The year 2035 traffic model assumed a substantial increase in land use development north of US 50 as anticipated by the Folsom General Plan. The following table shows the increase in households, retail employees, and non-retail employees that was assumed in the traffic model:

	Base	Cumulative	Growth
Households	20,900	23,540	2,640 (13%)
Retail Employees	9,801	14,712	4,911 (50%)
Nonretail Employees	15,545	20,208	4,663 (30%)

Since the Russell Ranch EIR had assumed a substantial amount of development north of US 50 under Year 2035, the proposed land use change would not result in any new significant traffic impacts under cumulative conditions.

Appendix B

Biological Resources Memo



November 10, 2017

Mr. Scott A. Johnson, AICP Planning Manager City of Folsom Community Development Department 50 Natoma Street Folsom, California 95630

RE: Biological Resources Assessment to Support an Amendment to the Folsom Plan Area Specific Plan for the Russell Ranch Phase 2 Project

Dear Mr. Johnson,

The City of Folsom (City) is currently reviewing a request from The New Home Company (Applicant/Permittee) to amend the Folsom Plan Area Specific Plan (FPASP) to accommodate land use changes associated with the Russell Ranch Phase 2 project (Project). Included in the City's review is an assessment of the impacts to biological resources, as defined by the California Environmental Quality Act (CEQA). To assist the City in making appropriate findings pursuant to CEQA, ECORP Consulting, Inc. prepared the following biological resources assessment summary. Additional information, including regulatory context, detailed biological surveys, and other relevant information is provided in the various confidential technical studies prepared to date for the Project, and are hereby incorporated by reference.

1.0 PROJECT LOCATION

The Project is located at the eastern end of the FPASP, as shown in Figure 1 in Attachment A. The Project site is located south of U.S. Highway 50, east of Placerville Road, and north of White Rock Road, in Sacramento County, California.

2.0 **REGULATORY CONTEXT AND OVERVIEW**

This biological resources assessment summary for the Project is driven by a combination of compliance needs for the FPASP programmatic Environmental Impact Report/Environmental Impact Statement (EIR/EIS) (approved on June 28, 2011), Section 7 of the federal Endangered Species Act (ESA), and Section 1602 of the California Fish and Game Code, as they pertain to Clean Water Act (CWA) permits for authorized fill of Waters of the United States (U.S.) from the Sacramento District U.S. Army Corps of Engineers (USACE). Thus, the studies carried out to date had to take into consideration CEQA, the National Environmental Policy Act (NEPA), Sections 404 and 401 of the CWA, Section 7 of the ESA, Section 1602 of the California Fish and Game Code, and the fact that development will occur over an extended period through collaboration with adjacent developments in the FPASP.

There are multiple applicants that are part of the FPASP, composed of private developers and the City, each seeking Section 404 CWA permits from USACE. The applicants, one of which is The New Home

Company, own specific properties (projects) within the FPASP. The City will have jurisdiction over the portions of the projects that will be occupied by roadways, water and sewer lines, open space, and other infrastructure, collectively referred to as the Backbone Infrastructure (Backbone). The Backbone, which forms a web-like configuration across the $\pm 3,500$ -acre FPASP, is composed of portions of all the individual properties within the FPASP and is subject to separate permitting through the abovementioned regulations.

Applicants will all proceed with development under the guidelines of the FPASP and its supporting EIR/EIS, but on their own schedules and under separate individual Section 404 CWA permits from the USACE. Build-out of the entire FPASP is anticipated to occur over a period of approximately 20 years. Because the individual projects within the FPASP (including, but not limited to Russell Ranch) would affect Waters of the U.S., the applicants must meet the requirements of Section 404 of the CWA, and therefore are seeking, or have obtained, permits from the USACE.

Therefore, in accordance with 36 Code of Federal Regulations 800.14, and in consideration of the uncertainty of final Project development plans (to be finalized during the course of the 20-year buildout) and the fact that there are multiple applicants with projects on different schedules, the USACE, in consultation with the U.S. Fish and Wildlife Service (USFWS) and California Department of Fish and Wildlife (CDFW), concluded that a Programmatic Agreement (PA) was the appropriate method for satisfying its responsibilities under Section 7 of the ESA and Section 1602 of the California Fish and Game Code. Based on initial information generated by numerous consultants over the past 30 years, the USACE concluded biological resources are located within the Area of Potential Effects (APE) for the FPASP. The USACE further concluded that, based on development plans submitted to the USACE, biological resources will be affected by these projects and additional consultation will be required to assess and resolve effects. Likewise, the EIR/EIS relied on the execution of the PA to meet the requirements of NEPA and CEQA; Mitigation Measure 3A.5-1a specifically required compliance with the PA. The PA was executed on July 6, 2011, thereby allowing certification of the EIR and issuance of a Record of Decision on the EIS. In 2013, the PA was amended by the signatories and the First Amended Programmatic Agreement (FAPA) is currently in force. Accordingly, the Project is subject to the requirements of the FAPA to meet obligations under all applicable state and federal requirements that were in place at the time of its execution.

The FAPA provides the framework for compliance and requires that each individual project (including Russell Ranch Phase 2), must comply with specific terms that include, but are not limited to the following:

- Development of a project-specific APE,
- Good-faith identification efforts including wetland delineations, threatened and endangered species surveys, and rare plant surveys, and
- mitigation for any impacts to such resources.

As an Applicant for a permit within the FPASP and an approved Specific Plan Amendment (Notice of Determination May 13, 2015), The New Home Company must meet the requirements outlined in the EIR/EIS specific to the Project (Russell Ranch EIR).

3.0 BIOLOGICAL RESOURCES

The steps taken to identify biological resources are outlined in the FAPA. These steps include wetland delineations, threatened and endangered species surveys, and rare plant surveys. The methods and results of these studies are detailed in separate technical reports, hereby incorporated by reference. Special-status species have been reviewed as of September 2017 to ensure no additions have been made to the list of species located within the Project.

Biological resources identified within the Project area (not including on- and off-site infrastructure) include 0.494 acre of purple needlegrass, 115.026 acres of Swainson's Hawk foraging habitat, and 3.278 acres of Waters of the U.S. Specifically, Waters of the U.S. include the following: 1.525 acres of seasonal wetland swales, 1.705 acres of seep, and 0.049 acre of intermittent drainage. On-and off-site infrastructure-associated biological resources were also identified and assessed in a separate analysis.

4.0 IMPACTS TO BIOLOGICAL RESOURCES

As per Figure 4.3.1 of the Russell Ranch Draft EIR, impacts to biological resources associated with development of the Project would include the following: 0.146 acre of purple needlegrass, 104.957 acres of Swainson's hawk foraging habitat, and 0.477 acre of Waters of the U.S. Specifically, Waters of the U.S. include the following: 0.244 acre of seasonal wetland swales, 0.185 acre of seeps, and 0.049 acre of intermittent drainage (Table 1; Attachment B). These impacts do not include on- or off-site infrastructure development.

Since completion of the Russell Ranch Draft and Final EIR, more specific project plans and additional construction details have been developed for the Russell Ranch project, and specifically this Project (Russell Ranch Phase 2). Therefore, impacts associated with development of the Project have changed. Current impacts associated with development of the Project include the following: 0.090 acre of purple needlegrass, 106.757 acres of Swainson's hawk foraging habitat, and 0.489 acre of Waters of the U.S. Specifically, Waters of the U.S. include the following: 0.207 acre of seasonal wetland swales, 0.233 acre of seeps, and 0.049 acre of intermittent drainage (Table 1; Attachment C).

Impacts to purple needlegrass have been reduced by 0.056 acre, compared with impacts outlined in the Russell Ranch EIR. Impacts to Swainson's hawk foraging habitat have increased by 1.800 acres. Impacts to Waters of the U.S. have increased by 0.011 acre. Specifically, impacts have decreased by 0.037 acre for seasonal wetland swales and increased by 0.048 acre for seeps (Table 1).

	(Acres)					
Resource	Total EIR Impacts	Total Current Impacts	Impact Change			
Needlegrass Grassland	0.146	0.090	-0.056			
SWHA Foraging Habitat	104.957	106.757	1.800			
Seasonal Wetland Swale	0.244	0.207	-0.037			
Seep	0.185	0.233	0.048			
Intermittent Drainage	0.049	0.049	0.000			
Waters Total:	0.477	0.489	0.011			

On- and off-site infrastructure impacts have been previously analyzed as part of the Backbone Infrastructure Initial Study and Mitigated Negative Declaration (Backbone IS-MND). Impacts have not changed since this analysis.

A permit compliance letter will be submitted to USACE for approval of these acreage changes to the CWA Section 404 individual permits. Notifications will also be submitted to the Regional Water Quality Control Board for approval of CWA Section 401 certifications, and to the CDFW for Section 1602 Sub-Notification.

5.0 RUSSELL RANCH OVERALL PERMIT IMPACT UTILIZATION

Throughout development of the FPASP, more specific plans and additional construction details have been designed and implemented, resulting in minor changes to project boundaries and therefore impact areas for proposed projects. However, all impact changes have been cross-referenced to the original permits authorizing work in those areas to ensure no additional impacts are incurred, or that additional impacts are properly approved and mitigated through USACE permit modification. Total impacts within Russell Ranch Phases 1 and 2 do not exceed the total impacts authorized by the Russell Ranch EIR.

The Russell Ranch EIR authorized impacts to a total of 1.621 acres of Waters of the U.S., specifically, 0.015 acre of vernal pool, 0.271 acre of seasonal wetland swale, 0.335 acre of seep, 0.913 acre of intermittent drainage, and 0.087 acre of ditch/canal. Combined impacts from Russell Ranch Phase 1 and 2 include 1.381 acres of Waters of the U.S., including 0.014 acre of vernal pool, 0.252 acre of seasonal wetland swale, 0.235 acre of seep, and 0.880 acre of intermittent drainage. Therefore, a total of 0.240 acre of Waters of the U.S. proposed to be impacted in the EIR remain to be impacted after Phase 1 and Phase 2 are completed. These impacts include 0.001 acre of vernal pool, 0.019 acre of seasonal wetland swale, 0.100 acre of seep, 0.033 acre of intermittent drainage, and 0.087 acre of ditch/canal (Table 2).

	Impacts (Acres)							
Waters of the U.S.	Covered by Russell Ranch EIR	Phase 1 Impacts	Phase 2 Impacts	Total Combined Impacts	Remaining Impacts in EIR			
Vernal Pool	0.015	0.014	0.000	0.014	0.001			
Seasonal Wetland Swale	0.271	0.045	0.207	0.252	0.019			
Seep	0.335	0.002	0.233	0.235	0.100			
Intermittent Drainage	0.913	0.831	0.049	0.880	0.033			
Ditch/Canal	0.087	0.000	0.000	0.000	0.087			
Total:	1.621	0.892	0.489	1.381	0.240			

6.0 FINDING OF IMPACTS

The Russell Ranch Project will have a significant impact on biological resources as defined by CEQA. Compliance with the mitigation measures specified in the Russell Ranch EIR and FAPA will reduce that level to less than significant.

7.0 MITIGATION MEASURES

As part of the FPASP, the Project is subject to compliance with mitigation measures in the EIR/EIS. However, the Project is also subject to compliance with the project-specific mitigation measures outlined in the Russell Ranch EIR to resolve adverse effects to biological resources. These project-specific mitigation measures incorporate measures from the FPASP that are applicable to this Project. The required mitigation measures for biological resources identified for this Project, as outlined in the Russell Ranch EIR, are summarized below. Full descriptions of these mitigation measures can be found in Table 2-1 of the Russell Ranch EIR.

Mitigation Measure 4.3-1: Special-status plant species.

Prior to initiation of construction activities, a qualified biologist/botanist shall consult with the appropriate regulatory agencies (CDFW and USFWS) to determine if additional plant surveys are required. If additional surveys are required, protocol-level preconstruction special-status plant surveys will be conducted for all potentially occurring species in areas that have not previously been surveyed. If special-status plant populations are found, the Project Applicant shall consult with CDFW and USFWS, as appropriate, to determine appropriate mitigation measures. If impacts are likely, a mitigation and monitoring plan shall be developed before approval of grading plans or ground-breaking activity within 250 feet of special-status plant populations.

Status: Upon approval of final proposed development plans by the USACE, a qualified biologist/botanist will consult with CDFW and USFWS to determine if additional surveys are required.

Mitigation Measure 4.3-2: Federally-listed vernal pool invertebrates.

No mitigation measures are required, as federally-listed vernal pool invertebrates were not observed in the Project area and have low potential to occur onsite.

Status: No action needed.

Mitigation Measure 4.3-3: Western spadefoot toad.

4.3-3(a) Conduct environmental awareness training for construction employees.

A qualified biologist shall conduct environmental awareness training for construction employees prior to construction activity. The training will describe the importance of onsite biological resources, including special-status wildlife habitats; potential nests of special-status birds; and roosting habitat for special-status bats. The biologist will also explain the importance of other responsibilities related to the protection of wildlife during construction, such as inspecting open trenches and looking under vehicles and machinery prior to moving them to ensure there are no lizards, snakes, small mammals, or other wildlife that could become trapped, injured, or killed in construction areas or under equipment.

Status: Environmental awareness training will be conducted prior to construction activity.

4.3-3(b) Conduct preconstruction western spadefoot toad survey.

A qualified biologist shall conduct a preconstruction survey for western spadefoot toad within 48 hours of initiation of construction activities for each phase of development. If western spadefoot toad individuals are found, the qualified biologist shall consult with CDFW to determine appropriate avoidance measures.

Status: Preconstruction surveys will be conducted within 48 hours of initiation of construction.

Mitigation Measure 4.3-4 Northwestern Pond Turtle.

A qualified biologist shall conduct a preconstruction survey for northern western pond turtle within 48 hours of the initiation of construction activities for each phase of development. If northwestern pond turtles are found, the qualified biologist shall capture and relocate the turtles to a suitable preserved location in the vicinity of the project.

Status: Preconstruction surveys will be conducted within 48 hours before initiation of construction.

Mitigation Measure 4.3-5 Swainson's hawk foraging and nesting habitat

4.3-5(a) Swainson's hawk nesting habitat.

A qualified biologist shall conduct a preconstruction survey to identify active nests on and within 0.5 mile of the Project area 14 to 30 days before the beginning of construction. If active nests are found, impacts on nesting Swainson's hawks shall be avoided by establishing 0.25 - 0.5-mile buffers around the nests, in which no Project activity shall commence until the young have fledged, the nest is no longer active, or until a qualified biologist has determined in coordination with CDFW that reducing the buffer would not result in nest abandonment.

Status: Preconstruction surveys will be conducted 14-30 days before initiation of construction.

4.3-5(b) Swainson's hawk foraging habitat.

The Project Applicant shall identify permanent impacts to foraging habitat and prepare and implement a Swainson's hawk mitigation plan, including 1:1 mitigation of habitat value.

Status: A Swainson's hawk mitigation plan has been prepared, including 1:1 mitigation of habitat value. Swainson's hawk foraging habitat has been mitigated by placing 94.24 acres of off-site suitable foraging habitat under a conservation easement.

Mitigation Measure 4.3-6 Burrowing owl.

4.3-6(a) Preconstruction survey.

A qualified biologist shall conduct a preconstruction survey to identify active burrows within the Project area 14-30 days before the beginning of construction activities for each phase of development.

Status: Preconstruction surveys will be conducted 14-30 days before initiation of construction.

4.3-6(b) Active burrows.

If active burrows are found, a mitigation plan shall be submitted to the City for review and approval before any ground-disturbing activities commence. The City shall consult with CDFW. If active burrows contain eggs and/or young, no construction shall occur within 50 feet of the burrow until young have fledged.

Status: Preconstruction surveys will be conducted 14-30 days before initiation of construction. A mitigation plan will be prepared only if active burrows are found.

Mitigation Measure 4.3-7: Tricolored blackbird.

A qualified biologist shall conduct a preconstruction survey for any Project activity that would occur during the tricolored blackbird's nesting season (March 1 - August 31) and within 500 feet of suitable nesting habitat. The survey shall be conducted within 14 days before Project activity begins. If a colony is found, the qualified biologist shall establish a 100-500-foot buffer around the nesting colony, in which no Project activity shall commence until the colony is no longer active.

Status: Preconstruction surveys will be conducted within 14 days before initiation of construction.

Mitigation Measure 4.3-8 Other raptors and migratory birds.

4.3-8(a) Nesting raptors.

A qualified biologist shall conduct a preconstruction survey to identify active nests on and within 0.5 mile of the Project area. The surveys shall be conducted 14-30 days before the beginning of construction activities for each phase of development. If active nests are found, impacts on nesting raptors shall be avoided by establishing appropriate buffers around the nests, in which no Project activity shall commence until the young have fledged, the nest is no longer active, or until a qualified biologist has determined in coordination with CDFW that reducing the buffer would not result in nest abandonment.

Status: Preconstruction surveys will be conducted 14-30 days before initiation of construction.

4.3-8(b) Other nesting special-status and migratory birds.

A qualified biologist shall conduct a preconstruction survey for any activity that would occur in suitable nesting habitat during the avian nesting season (approximately March 1 - August 31). The preconstruction survey shall be conducted within 14 days before any activity occurring within 100 feet of suitable nesting habitat. If an active nest is found, a qualified biologist shall establish a 50- to 100-foot buffer around the nest, in which no Project activity shall commence until a qualified biologist confirms that the nest is no longer active.

Status: Preconstruction surveys will be conducted within 14 days before initiation of construction.

Mitigation Measure 4.3-9 Special-status bats.

No mitigation measures are required, as special-status bats and their roosting habitat were not observed in the Project area. Though foraging habitat is present, special-status bats have low potential to occur onsite.

Status: No action needed.

Mitigation Measure 4.3-10 American badger.

A qualified biologist shall conduct preconstruction American badger burrow surveys within 48 hours of initiation of construction activity. If potential American badger burrows are found, the qualified biologist shall consult with CDFW to determine appropriate measures.

Status: Preconstruction surveys will be conducted within 48 hours before initiation of construction.

Mitigation Measure 4.3-11 Riparian habitat or other sensitive natural community.

4.3-11(a) Clean Water Act Sections 401 and 404.

Before the approval of grading and improvement plans and before any groundbreaking activity associated with each distinct Project phase, the Project Applicant shall secure all necessary permits obtained under Sections 401 and 404 of the CWA or the State's Porter-Cologne Act and implement all permit conditions for the proposed project.

Status: A CWA Section 401 permit was issued on June 3, 2015. A CWA Section 404 permit was issued on October 30, 2015, and modified on April 13, 2017. A permit compliance letter will be submitted to USACE for approval of final development plans of Russell Ranch Phase 2.

4.3-11(b) Master Streambed Alteration Agreement.

The Project Applicant shall amend, if necessary, and implement the original Section 1602 Master Streambed Alteration Agreement received from CDFW for all construction activities that would occur in the bed and bank of CDFW jurisdictional features within the Project site. The Project Applicant shall submit an SNF to CDFW 60 days prior to the commencement of construction to notify CDFW of the Project.

Status: A SNF will be submitted to CDFW for approval of the final development plans of Russell Ranch Phase 2 at least 60 days prior to commencement of construction.

4.3-11(c) Valley Needlegrass.

Prior to ground-breaking activities, high visibility construction fencing should be placed around all Valley needlegrass grassland to be preserved. All Valley needlegrass grassland areas slated for removal should be replaced at a 1:1 acreage onsite within preserve areas. Needlegrass plants in the areas slated for removal should be salvaged, to the extent feasible, and replanted within the preserve areas. If this is infeasible, seedlings/saplings from a local nursery should be obtained. A mitigation plan outlining methods to be used, success criteria to be met, and adaptive management strategies will be completed prior to Project construction.

Status: A mitigation plan is being developed for needlegrass transplant and/or planting within onsite preserve areas. Construction fencing shall be placed around avoided/preserved needlegrass prior to construction initiation.

Mitigation Measure 4.3-12 Movement of native, resident, or migratory fish or wildlife species or with established native resident or migratory wildlife corridors.

No mitigation measures are required. The Alder Creek corridor is not located within the Project site and other drainage features within the project site do not support sufficient riparian vegetation cover to provide valuable movement corridors.

Status: No action needed.

Mitigation Measure 4.3-13 Conflicts with any local policies or ordinances protecting biological resources.

No mitigation measures are required. The City of Folsom Tree Preservation Ordinance (Chapter 12.16 of the Municipal Code) regulates the removal of street trees and native oak trees and the encroachment of construction activities within their driplines; however, the ordinance only applies to street trees and native oak trees. The project site does not contain native oak trees or street trees.

Status: No action needed.

Mitigation Measure 4.3-14 Cumulative loss of biological resources.

No mitigation measures are required, as the Project's incremental contribution to a cumulative impact is less than significant. The several planned Projects within the region, including the FPASP, would contribute to a significant cumulative loss of biological resources. However, the Russell Ranch Project incorporates a combination of habitat preservation and project-specific mitigation to reduce all impacts to biological resources to a less-than-significant level.

Status: No action needed.

8.0 CONCLUSION

Since issuance of the Russell Ranch 404 Individual Permit, more specific plans and additional construction details have been developed for the Russell Ranch Project, and specifically this Project (Russell Ranch Phase 2). As a result, impacts to biological resources have changed from those shown in the Russell Ranch EIR. Acreages of impacts to purple needlegrass, Swainson's hawk foraging habitat, and Waters of the U.S. have changed slightly, but no new special-status species or habitat types are proposed for impact. Therefore, the biological resources mitigation measures outlined in the Russell Ranch EIR are still applicable and will be implemented. Approval of revised impacts to purple needlegrass, Swainson's hawk foraging habitat, and Waters of the U.S. will be coordinated with USACE and CDFW through a CWA Section 404 permit compliance letter and California Fish and Game Code Section 1602 Sub-Notification of Lake or Streambed Alteration.

Please contact me at your earliest convenience if you have any issues or concerns regarding this matter or if you require any additional information. I can be reached at (916) 782-9100 or via email at <u>lgperalta@ecorpconsulting.com</u>.

Sincerely,

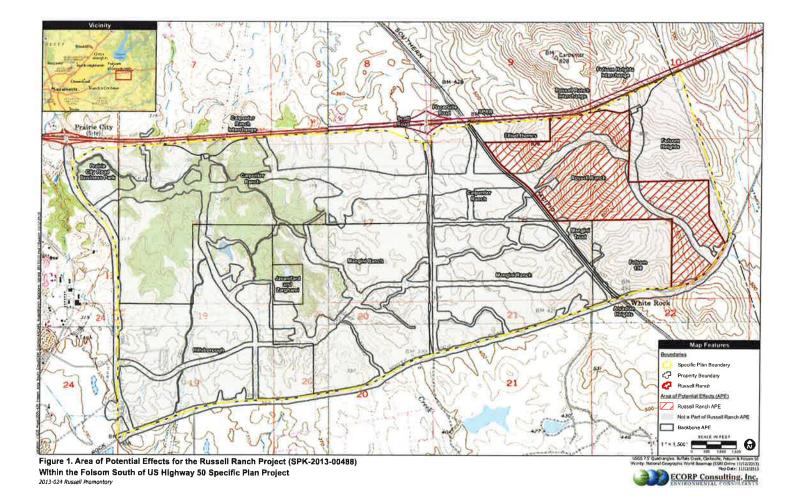
Lourdes Gonzalez-Peralta, M.S. Senior Biologist/Project Manager

LIST OF ATTACHMENTS

Attachment A – Russell Ranch Vicinity & Location Map Attachment B – Russell Ranch Phase 2 EIR Impact Map Attachment C – Russell Ranch Phase 2 Current Impact Map

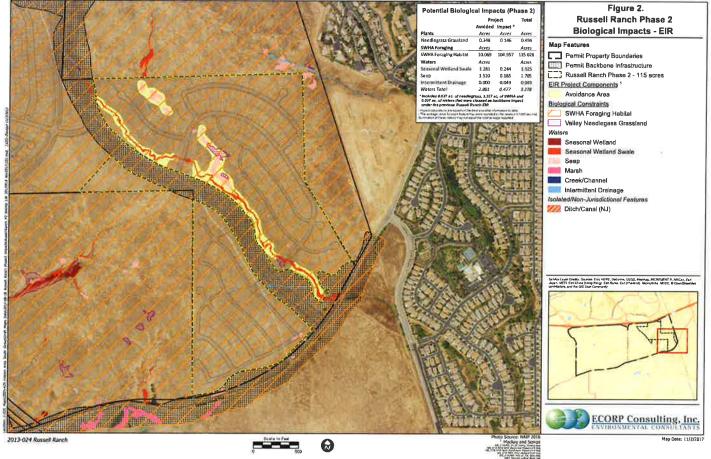
ATTACHMENT A

Russell Ranch Vicinity & Location Map



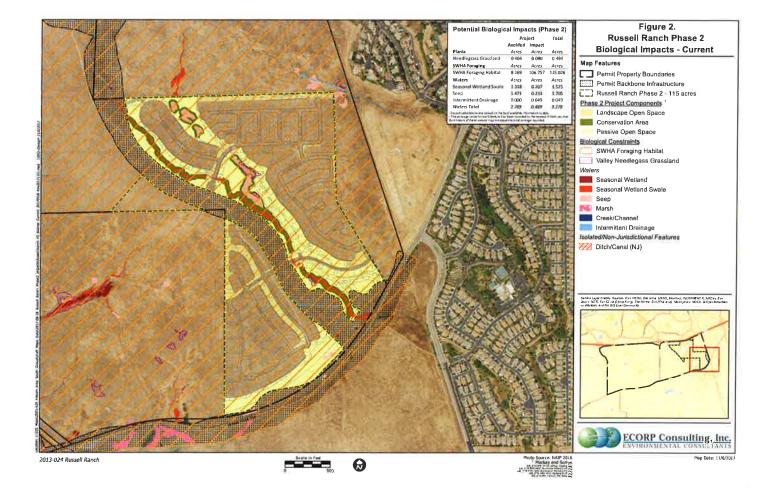
ATTACHMENT B

Russell Ranch Phase 2 EIR Impact Map



ATTACHMENT C

Russell Ranch Phase 2 Current Impact Map



Appendix C

Cultural Resources



September 27, 2017

Mr. Scott A. Johnson, AICP Planning Manager City of Folsom Community Development Department 50 Natoma Street Folsom, California 95630

RE: Cultural Resources Assessment to Support an Amendment to the Folsom Plan Area Specific Plan for the Russell Ranch Project

Dear Scott:

The City of Folsom is currently reviewing a request from The New Home Company (Applicant) to amend the Folsom Plan Area Specific Plan (FPASP) and approve Large Lot and Small Lot Tentative Subdivision Maps for the 437.6-acre Russell Ranch project (Attachment A). Included in the City's review is an assessment of impacts to Historical Resources, as defined by the California Environmental Quality Act (CEQA). To assist the City in making appropriate findings pursuant to CEQA, ECORP Consulting, Inc. prepared the following summary. Additional information, including regulatory context, a detailed historic context statement, site records, and other relevant information is provided in the various confidential technical studies prepared to date for the Project, which are already in the possession of the City and are hereby incorporated by reference.

REGULATORY CONTEXT AND OVERVIEW

The cultural resources compliance for the Russell Ranch Project was driven by a combination of compliance needs for the FPASP programmatic Environmental Impact Report/Environmental Impact Statement (EIR/EIS, approved on June 28, 2011), the 2015 final EIR for Russell Ranch (SCH *#* 2014062018), and Section 106 of the National Historic Preservation Act (NHPA) as it pertains to permits for authorized fill of Waters of the United States (U.S.) from the Sacramento District of the U.S. Army Corps of Engineers (USACE). As a result, the studies carried out to date had to take into consideration CEQA, the National Environmental Policy Act (NEPA), Section 106 NHPA, and the fact that development will occur over an extended period of time through collaboration with adjacent developments in the FPASP. Because this multifaceted dynamic created a complex cultural resources compliance environment, which dictated the nature of the documentation that resulted, a brief explanation of this process is warranted.

There are multiple applicants that are part of the FPASP, composed of private developers and the City of Folsom, each seeking Section 404 Clean Water Act permits from the USACE. The private applicants own specific properties (projects) within the FPASP; The New Home Company is one. The City of Folsom has jurisdiction over the portions of the projects that will be occupied by roadways, water and sewer lines, open space, and other infrastructure, collectively referred to as the Backbone Infrastructure (or, Backbone). The Backbone, which forms a web-like configuration across the ±3500-acre FPASP, is composed of portions of all of the individual properties within the FPASP and is subject to a separate individual Section 404 permit from USACE. The Backbone permit area bisects the Russell Ranch property in several locations, as illustrated in the map in Attachment A and in the Development Permit Application dated August 2017 and hereby incorporated by reference. While the developer views the Backbone and non-Backbone areas within the property as one "project," the compliance with cultural resources requirements was handled separately for each. Similarly, the 2015 annexation of a portion of the permit area known as Carr Trust was documented separately.

Because the individual projects within the FPASP (including, but not limited to Russell Ranch) would affect Waters of the U.S., the applicants must meet the requirements of Section 404 of the Clean Water Act, and therefore, are seeking, or have obtained, permits from USACE. Issuance of a federal permit is a federal undertaking for the purposes of Section 106 of the National Historic Preservation Act (NHPA) and all applicable regulations, including 36 Code of Federal Regulations (CFR) 800). As such, each applicant is also required to comply with Section 106 of the NHPA. Therefore, in accordance with 36 CFR 800.14, and in consideration of the uncertainty of final project development plans (to be finalized during the course of a 20-year build-out), the fact that there are multiple applicants with projects on different schedules, and the regional nature of the cultural resources, the USACE, in consultation with the California Office of Historic Preservation and Advisory Council on Historic Preservation, concluded that a Programmatic Agreement (PA) was the appropriate method for satisfying its responsibilities under Section 106 of the NHPA. Based on initial information generated by numerous cultural resources consultants over the past 30 years, the USACE concluded that Historic Properties, as defined in 36 CFR 800.16(I)(1), are located within the Area of Potential Effects (APE) for the Specific Plan. The USACE further concluded that, based on development plans submitted to the USACE, Historic Properties will be affected by this federal undertaking and that additional consultation will be required to assess and resolve effects. Likewise, the EIR/EIS relied on the execution of the PA to meet the requirements of NEPA and CEQA; Mitigation Measure 3A.5-1a specifically required compliance with a PA. The PA was executed on July 6, 2011, thereby allowing certification of the EIR and issuance of a Record of Decision on the EIS. In 2013, the PA was amended by the signatories and the First Amended Programmatic Agreement (FAPA) is currently in force. The City of Folsom is a concurring party to the FAPA. Accordingly, the Russell Ranch project is subject to the requirements of the FAPA to meet obligations under all applicable state and federal requirements that were in place at the time of its execution.

The FAPA provides the framework for compliance and requires that each individual project, including Russell Ranch, must comply with specific terms that include, but are not limited to, development of a

project-specific APE, a geoarchaeological investigation (Windingstad and Homburg 2011, 2012), an updated records search, good-faith identification efforts including pedestrian surveys, evaluation of significance of resources, a finding of effect, and the resolution of adverse effects to significant cultural resources. Furthermore, the FAPA requires that all work done in compliance with the FAPA be carried out in accordance with the overall research design and Preliminary Historic Properties Synthesis (PHPS) (Westwood et al. 2011), which is a cultural resources management plan that has been prepared for the FPASP. The PHPS was renamed the Historic Property Management Plan (HPMP) in conjunction with the execution of the FAPA in 2013. Therefore, The New Home Company, as an applicant for a permit within the SPA, and now pursuing a Specific Plan Amendment and associated entitlements, must meet these requirements before the respective agencies can issue appropriate approvals under their jurisdiction.

CULTURAL RESOURCES INVENTORY

The steps taken to identify cultural resources are outlined in the FAPA and HPMP. These steps included records searches, literature reviews, consultation with the Native American and historical communities, evaluations of significance using archival research and archaeological investigations, and geoarchaeological studies. All work performed under the FAPA and HPMP was carried out by or under the direction of Principal Investigator Lisa Westwood, RPA who meets the Secretary of the Interior's Standards for Professional Qualifications. The methods and results of these studies are detailed in separate technical reports, which are hereby incorporated by reference. Below is a summary of the key elements of the identification efforts.

Records searches and literature reviews to establish baseline and changing conditions in Russell Ranch were carried out multiple times since 2005. The most recent records search was completed at the North Central Information Center (NCIC) of the California Historical Resources Information System at California State University-Sacramento on 6 June 2014 (NCIC search #SAC-14-81). The purpose of the records search was to determine whether previously documented prehistoric or historic archaeological sites, architectural resources, or traditional cultural properties exist within this area. Because ECORP has been the only cultural resources professional to carry out technical studies in the FPASP since its approval, no additional information was obtained or would have been expected.

The Russell Ranch Project area has been subjected to numerous field surveys, inventories, and archival research under the guidance of the Secretary of the Interior's Standards for the Identification of Historic Properties (National Park Service [NPS] 1983). These include the following:

- Pedestrian survey of Russell Ranch and its Annex in 2012 (Westwood et al. 2012a)
- Pedestrian survey of the Backbone in 2012 (Westwood et al. 2012b)

Geoarchaeological sensitivity study and focused subsurface sampling in 2011 and 2012 (Windingstad and Homburg 2011, 2012)

Evaluations of eligibility of the resources identified during surveys included a combination of archaeological excavation and archival research and include:

- Evaluation plan for Russell Ranch in 2013 (Knapp and Westwood 2013a)
- Evaluations of eligibility for Russell Ranch and the Annex in 2013 (Knapp et al. 2013)
- Evaluations of eligibility for the applicable portions of the Backbone through the Backbone in 2013 (Mason et al. 2013)

Native American Consultation

To assist in the inventory and evaluations of cultural resources within the Project area and FPASP, ECORP also contacted the California Native American Heritage Commission (NAHC) numerous times between 2005 and 2017 to request an updated search of the Sacred Lands Files for the Project area. Although the searches all failed to yield information on Native American cultural resources located within or adjacent to the Project area, the NAHC provided lists of individuals and organizations in the Native American community that may be able to provide information about unrecorded sites in the Project vicinity. Subsequently, as part of individual projects and later, the development of the PA and FAPA, several series of project notification letters were sent out to the contacts. Since that time, the USACE has been consulting with tribes throughout the SPA compliance process. The United Auburn Indian Community, Shingle Springs Band of Miwok Indians, and Wilton Rancheria were ultimately invited by the USACE to be concurring parties on the FAPA, attended multiple field tours with the applicants, USACE, City, and ECORP, and have been sent copies of all technical reports prepared under the FAPA to date. Government-to-government consultation between the tribes and USACE is ongoing and will continue throughout the lifetime of the FAPA and any subsequent amendments.

In addition, because the Russell Ranch Project is seeking a Specific Plan Amendment to the FPASP, the City is also required to initiate consultation with California Native American tribes under Senate Bill (SB) 18 (Burton, Chapter 905, Statutes of 2004). On August 18, 2017, the City requested an SB 18 contact list from the California NAHC. The NAHC responded with a list on August 31, 2017, and letters to each contact were mailed by the City on September 7, 2017. Consultation will be carried out in accordance with the *Tribal Consultation Guidelines: Supplement to General Plan Guidelines* (November 14, 2005) published by the Governor's Office of Planning and Research. The consultation record for SB 18 tribal consultation will be provided under separate cover.

Total Inventory of Cultural Resources within Russell Ranch

Through the above combination of studies and consultations, the entire Russell Ranch Project area (inclusive of the non-Backbone, Backbone, and annex) has been fully inventoried for Historical

Resources, with concurrence from SHPO. As a result of the inventory and evaluations of eligibility, ECORP documented 21 cultural resources. Subsequently, one modern fire break site (ISO-1) was reclassified from a cultural resource to a modern feature. The 20 cultural resources are summarized below.

The following 18 resources were evaluated as not individually eligible:

- 1 ditch site (ISO-8)
- 1 prospecting pit/depression (ISO-14)
- 12 rock alignments/walls (P-34-1481, P-34-1484, P-34-2164, EC-12-516, ISO-3, ISO-6, ISO-7, ISO-9, EC-12-002, ISO-15, ISO-16, and ISO-18)
- 1 historic cattle watering locale (P-34-1369)
- I historic barbed wire fence (EC-12-517)
- 1 historic gate/fence (ISO-4)
- 1 rock pile (EC-12-518)

The following two sites were evaluated as individually eligible:

- 1 ditch (P-34-1745, Keefe-McDerby Mine Ditch)
- 1 historic archaeological site (P-34-2166, the Brooks Hotel Site; also present within the Backbone)

No cultural resources were found in the Annex. Detailed site descriptions, full statements of eligibility for each resource, cultural context, site records, and location maps are contained within the respective confidential technical studies referenced in Attachment B and are hereby incorporated by reference.

SIGNIFICANT HISTORICAL RESOURCES IN RUSSELL RANCH

Definition of Historical Resources under CEQA

CEQA requires an assessment of impacts only to those resources that are considered Historical Resources. An "Historical Resource" is a cultural resource that either: 1) meets at least one of four criteria that define eligibility for listing on either the California Register of Historical Resources (CRHR; Public Resource Code [PRC] § 5024.1, Title 14 California Code of Regulations (CCR), § 4852); or 2) is included in a local register of historical resources (as defined by PRC § 5020.1[k]); or is identified in an historical resource survey meeting the requirements of PRC § 5024.1(g) for presumption of historical significance; or 4) is determined to be historically significant by the CEQA lead agency [CCR Title 14, § 15064.5(a)]. In making this determination of eligibility to the CRHR or local registries, the CEQA lead agency usually applies the CRHR eligibility criteria [CCR Title 14, § 4852(b)]:

- 1. It is associated with events that have made a significant contribution to the broad patterns of local or regional history, or the cultural heritage of California or the United States; and/or
- 2. It is associated with the lives of persons important to local, California, or national history; and/or
- 3. It embodies the distinctive characteristics of a type, period, region, or method of construction, or represents the work of a master or possesses high artistic values; and/or
- 4. It has yielded, or has the potential to yield, information important to the prehistory or history of the local area, California, or the nation.

In addition, the resource must retain integrity. Integrity is evaluated with regard to the retention of location, design, setting, materials, workmanship, feeling, and association [CCR Title 14, § 4852(c)].

Resources listed on or eligible for inclusion in the CRHR are considered significant and are further considered to be Historical Resources under CEQA. In addition, cultural resources eligible for listing on the National Register of Historic Places (NRHP) are considered Historic Properties under 36 CFR Part 800 and are automatically eligible for the CRHR, and therefore are also considered Historical Resources under CEQA. The eligibility criteria for the NRHP largely mirror that of the CRHR and are as follows (36 CFR 60.4):

"The quality of significance in American history, architecture, archaeology, and culture is present in districts, sites, buildings, structures, and objects of state and local importance that possess aspects of integrity of location, design, setting, materials, workmanship, feeling, association, and:

- A. is associated with events that have made a significant contribution to the broad patterns of our history; and/or
- B. is associated with the lives of a person or persons significance in our past; and/or
- C. embodies the distinctive characteristics of a type, period or method of construction, or represents the work of a master, or possesses high artistic value, or represents a significant and distinguishable entity whose components may lack individual distinction; and/or
- D. has yielded or may be likely to yield information important in prehistory or history."

In addition, the resource must be at least 50 years old, except in exceptional circumstances (36 CFR 60.4).

Historical Resources within Russell Ranch

In applying the above considerations to the inventory of cultural resources in the Russell Ranch Project area, there are two Historical Resources present, both from the historic period, which are considered Historical Resources:

- P-34-1745, Keefe-McDerby Mine Ditch
- P-34-2166, the Brooks Hotel Site

IMPACTS TO HISTORICAL RESOURCES

The following discussion of impacts to Historical Resources is limited to those of the human cultural environment, and specifically to Historical Resources, archaeological resources, and human remains. Paleontological resources, which are not cultural resources by definition but are included in the CEQA checklist for cultural resources, are addressed by the CEQA document being prepared by Ascent Environmental, Inc. on behalf of the City.

Consistent with CCR § 15064.5(b), the City's General Plan, and the FPASP, a significant impact would occur if the proposed Project would impact an Historical Resource (as defined by CEQA), and such impacts are significant if the resource is demolished or destroyed or if the characteristics that made the resource eligible are materially impaired [CCR Title 14, § 15064.5(b)]. This would occur when the impacts may alter, directly or indirectly, any of the characteristics that qualify the property as a Historical Resource in a manner that would diminish the integrity of the property's location, design, setting, materials, workmanship, feeling, or association. Impacts to aspects of integrity that do not contribute to or convey the significance of the resource are not typically subject to mitigation.

Impacts to Historical Resources caused by the Russell Ranch Project are largely related to its purpose and need: to construct residential, commercial, and related project components. Impacts will generally consist of clearing and grubbing of deleterious material, excavation, sub-grade compaction, fill placement, and construction. Common infrastructure, including roads, bike paths, water detention facilities, and underground utilities that will support the development, will also be required. In general, ground disturbance is the trigger for impacts to Historical Resources, although in some rare instances (not present in the current project) impacts to historic viewsheds may also occur.

Using the results of the inventory and evaluations of eligibility, ECORP's Principal Investigator Lisa Westwood met regularly with the Project applicant and engineers to assess the feasibility of modifying the Project design to avoid or reduce adverse effect to Historical Resources. In several instances, the Project applicants made modifications to project design to facilitate complete avoidance through re-routing infrastructure or extending conservation easements over sites, or to enhance public interpretation opportunities using interpretive panels along proposed bike trails. One challenge was the requirement by the City of Folsom to construct numerous Class 1 bike trails through wooded areas and open spaces, which often co-occur with Historical Resources. As a result, discussions regarding potential avoidance strategies included representatives from all of the active permit applications (project-specific APEs) and agencies. A broader challenge with assessing and resolving adverse effects for the entire FPASP relates to the need to distinguish between direct and indirect effects. In some cases, direct effects can be reduced or avoided—such as through the shifting of Project elements to avoid eligible sites—but the indirect effect caused by public access to sites that were not previously available to them is more difficult to address. Fencing off large areas containing sites conflicts with the open development concept supported by local planning agencies and could alert the public that something important is contained within the fenced-off area.

Discussions between the applicant, USACE, City, and SHPO over the potential for adverse indirect effects were initiated during the development of the original PA in 2009. There was consensus that where feasible, preservation in place was feasible for some resources through the use of conservation easements, monitored through the implementation of a USACE-approved operations and management plan with specific measures related to cultural resources, which were designed or expanded to encompass significant sites in order to reduce or avoid both direct and indirect adverse effect. Due to the intricacy of Project development plans, created by the need to find balance between City and Specific Plan requirements, engineering constraints, biological and wetland resources, development goals and objectives, and the density of cultural resources, placing larger conservation easements over portions of the property was extremely difficult. Therefore, in most cases, direct and indirect adverse effect could be reduced, but not completely eliminated, and some of the effects were resolved in advance through the preparation of the HPMP, extensive archival research, and through detailed lidar and aerial mapping.

As required by the FAPA, a site-by-site impact assessment for all significant cultural resources was carried out through the preparation of Finding of Effect reports for the Russell Ranch (Westwood and Knapp 2013a), Annex (Westwood 2016), and Backbone (Westwood and Knapp 2013a) projects. Subsequently, Historic Property Treatment Plans (HPTPs) were prepared and submitted to the USACE, City, and SHPO for review and concurrence (Westwood and Knapp 2013a, 2013b). The HPTPs specify the appropriate mitigation to resolve adverse effect (significant impact) to the same Historical Resources above.

Subsequently, the HPTPs were implemented, all pre-construction mitigation measures carried out, and all resulting documentation was approved by the USACE, in consultation with the City, SHPO, and other parties to the FAPA. For the Backbone permit area, which bisects the Russell Ranch property, USACE verified compliance on July 9, 2015 and notified SHPO and the consulting parties to the FAPA, and requested comments by July 27, 2015. The USACE received a concurrence from SHPO on August 7, 2015. For the non-Backbone Russell Ranch permit area, the USACE verified compliance with all pre-construction requirement on February 16, 2017 and notified SHPO and the consulting parties to the FAPA, and requested comments by March 20, 2017. The USACE received concurrence from SHPO on March 24, 2017. For the portion of Carr Trust, known as the Russell Ranch Annex, the USACE verified that no Historic Properties are present in the property and notified SHPO and the parties to the FAPA on March 31, 2015.

FINDING OF IMPACT

The Russell Ranch Project was previously found to have a significant impact on Historical Resources, as defined by CEQA. As described further below, however, all pre-construction mitigation measures, as required by the applicable HPTPs, have been completed to the satisfaction of the USACE, in consultation with SHPO, the City, and the other parties to the FAPA. Compliance with the construction-related mitigation measures specified in the EIR/EIS and FAPA will further reduce that level to less-than-significant.

MITIGATION MEASURES

The measures required to mitigate for significant impacts to Historical Resources are twofold. First, as part of the FPASP, the Russell Ranch Project is subject to compliance with four mitigation measures in the EIR/EIS, from which the 2015 EIR tiers. Second, the Project is also subject to compliance with the treatment measures to resolve adverse effect to historic properties, as specified in the respective HPTPs that were prepared under the FAPA, which was required by the EIR/EIS and 2015 EIR. A reconciliation of these requirements and a list of appropriate mitigation measures for the Russell Ranch Project are provided below. The status of compliance is further summarized in Table 1.

Impact 4.4-1: Loss of Historical Resources. Based on the analysis below and with the implementation of mitigation, the impact is *less than significant*.

Based on the inventories and evaluations of eligibility performed to date, two historic resources exist within the Project area. The Brooks Hotel Ranch Complex and the Keefe-McDerby Mine Ditch are both archaeological sites from the historic period and constitute Historical Resources for the purpose of CEQA. The remaining resources, including 12 rock alignments, a rock pile, a barbed wire fence line, a concrete water trough, a prospecting pit, and a ditch, do not meet the criteria described above, and are not considered Historical Resources under CEQA.

The proposed Project, including the installation of subsurface utilities and related infrastructure, which may include trenching, grading, or jacking and boring, would impact the Brooks Hotel Ranch Complex and the Keefe-McDerby Mine Ditch within the Project site. The impact is considered to be potentially significant because the aforementioned Historical Resources would be subjected to a loss of integrity as a result of the Project activities (i.e., the resources may be destroyed and the characteristics that made the resource eligible may be materially impaired). However, the Brooks Hotel site and a segment of the Keefe-McDerby Mine Ditch would also be impacted and mitigated by the South of U.S. 50 Backbone Infrastructure project.

Preservation in place was considered for the two Historical Resources during the Project planning process. Factors weighed in the consideration included the presence of other biological or water resources and any restrictions on the flexibility of locations of engineering, roadway access, and

utilities required to service the proposed Project. The factors were weighed during the preparation of finding of effect documentation, prepared under the FAPA.

Preservation in place of the segment of the Keefe-McDerby Mine Ditch would cause a shift of residential lots into planned open space. The shift would cause an effect to biological resources habitats that are required to be preserved. Because the majority of the ditch falls outside of the Project area, preservation in place of the entire resource is neither feasible nor under the control of the Project applicant. Preservation in place of the Brooks Hotel site is not possible because avoidance would trigger new impacts to Waters of the U.S. and would affect the development of necessary backbone infrastructure. As a result, impacts to the Historical Resources could not be avoided, but the effects could be reduced to a less-than-significant level with appropriate mitigation measures. Without implementation of mitigation measures, impacts to Historical Resources would be *potentially significant*. Although the proposed Project would result in a reduction in units, removal of commercial uses, and an increase in open space as compared to the FPASP-approved land uses, the proposed Project would still include development on the same site, resulting in similar impacts to Historical Resources as the approved FPASP.

Mitigation Measures for Impact 4.4-1

Compliance with the procedures for mitigating significant impacts presented in the FAPA and HPMP for the FPASP and the HPTP would reduce any potential adverse impacts. Implementation of the following mitigation measure would reduce potentially significant impacts related to damaging or destroying historic cultural resources during ground-disturbing activities to a *less-than-significant* level.

There is one mitigation measure from the 2015 EIR that reduce the impact to less than significant:

Mitigation Measure 4.4-1: Comply with the Programmatic Agreement and Carry Out Mitigation.

The FAPA provides a management framework for identifying historic properties and Historical Resources through inventories and evaluations, determining adverse effects, and resolving those adverse effects with appropriate mitigation. Proof of compliance with the applicable procedures in the FAPA and implementation of applicable HPTP (Westwood and Knapp 2013b and 2013c) with regard to mitigation for the Keefe-McDerby Mine Ditch and Brooks Hotel Site is to be provided to the City's Community Development Department prior to authorization of any ground-disturbing activities. Proof of compliance is defined as written approval from the USACE of all applicable mitigation documentation generated from implementation of an approved HPTP and includes the following mitigation actions:

- Historic American Engineering Record (HAER) Documentation of the Keefe-McDerby Mine Ditch (P-34-1475): in consultation with the National Park Service, the USACE shall require the completion of Historic American Engineering Record program documentation.
- Data Recovery Excavations of the Brooks Hotel Site (P-34-2166): Data recovery shall follow the standards and guidelines in the HPTP. The results of excavation, laboratory analysis, artifact analysis, and archival research, shall be documented in a confidential data recovery technical report, which shall be submitted to the City's Community Development Department.
- Geoarchaeological Monitoring: Due to a potential for deeply buried archaeological resources down to a depth of 1.5m (approximately five feet) below soil formations known as the T-2 terrace, where colluvial deposits grade onto the T-2 terrace, and along the distal edge of tributary alluvial fans, all ground-disturbing activity in those areas shall be monitored by a qualified professional archaeologist with a specialization in geoarchaeology. Monitoring is no longer needed once subsurface disturbance extends beyond 1.5m below surface.

Impact 4.4-2: Loss of unique archaeological resources or human remains. Based on the analysis below and with the implementation of mitigation, the impact is *less than significant*.

As noted previously, the Brooks Hotel Ranch Complex and the Keefe-McDerby Mine Ditch are both archaeological sites from the historic period and constitute Historical Resources for the purpose of CEQA. The proposed Project would be responsible for mitigation of impacts to the Brooks Hotel Site and a segment of the Keefe-McDerby Mine Ditch that falls within the Project area. Mitigation Measures 3A.5-1a and 3A.5-1b, above, reduce the impact to less than significant for known archaeological resources.

Although the proposed Project would result in a change in land uses, the proposed Project would still include development on the same site with a similar area of disturbance, resulting in similar impacts to archaeological resources or human remains as the approved FPASP. Known human cemeteries or burials are not located within the Project area and have not been detected through subsurface excavation or through tribal consultation. However, the potential exists for archaeological resources, human cemeteries, or human burials to be discovered during construction earthwork and the potential exists for damage to or destruction of previously unknown resources during ground-disturbing activities. Without implementation of mitigation measures, impacts to archaeological resources or human remains would be *potentially significant*.

Mitigation Measures for Impact 4.4-2

Implementation of the following mitigation measures would reduce potentially significant impacts related to damaging or destroying archaeological resources or human remains during ground disturbing activities to a *less-than-significant* level.

Mitigation Measure 4.4-2(a): Conduct Construction Personnel Education, Conduct On-Site Monitoring if Required, Stop Work if Cultural Resources are Discovered, Assess the Significance of the Find, and Perform Treatment or Avoidance as Required.

To reduce potential impacts to previously undiscovered cultural resources, the Project applicant(s) shall retain a qualified archaeologist to conduct training for construction supervisors. Construction supervisors shall inform the workers about the possibility of encountering buried cultural resources and inform the workers of the proper procedures should cultural resources be encountered. Proof of the contractor awareness training shall be submitted to the City's Community Development Department in the form of a copy of training materials and the completed training attendance roster.

Should any cultural resources, such as structural features, bone or shell, artifacts, or architectural remains be encountered during any construction activities, work shall be suspended within 200 feet of the find and the City of Folsom and USACE shall be notified immediately. The City shall retain a qualified archaeologist who shall conduct a field investigation of the specific site and shall evaluate the significance of the find by evaluating the resource for eligibility for listing on the CRHR and the NRHP. If the resource is eligible for listing on the CRHR or NRHP and would be subject to disturbance or destruction, the actions required by the FAPA and subsequent documentation shall be implemented. The City of Folsom Community Development Department and USACE shall be responsible for approval of recommended mitigation if it is determined to be feasible in light of the approved land uses, and shall implement the approved mitigation and seek written approval on mitigation before resuming construction activities at the archaeological site.

Mitigation Measure 4.4-2(b): Suspend Ground-Disturbing Activities if Human Remains are Encountered and Comply with California Health and Safety Code Procedures.

In the event that human remains are discovered, construction activities within 150 feet of the discovery shall be halted or diverted and the requirements for managing unanticipated discoveries in Mitigation Measure 3A.5-3 shall be implemented. In addition, the provisions of § 7050.5 of the California Health and Safety Code, § 5097.98 of the California PRC, and Assembly Bill (AB) 2641 shall be implemented. When human remains are discovered, state law requires that the discovery be reported to the County Coroner (§ 7050.5 of the Health and Safety Code) and that reasonable protection measures be taken during construction to protect the discovery from disturbance (AB 2641). If the Coroner determines the remains are Native American, the Coroner shall notify the NAHC, which then designates a Native American Most Likely Descendant (MLD) for the Project (§ 5097.98 of the PRC). The designated MLD then has 48 hours from the time access to the property is granted to make recommendations concerning treatment of the remains (AB 2641). If the landowner does not agree with the recommendations of the MLD, the NAHC can mediate (§ 5097.94 of the PRC). If no agreement is reached, the landowner must rebury the remains where they will not be further disturbed (§ 5097.98 of the PRC). This will also include either recording the site with the NAHC or the appropriate information center; using an open space or conservation zoning

designation or easement; or recording a deed restriction with the county in which the property is located (AB 2641).

CUMULATIVE IMPACTS AND MITIGATION MEASURES

The following discussion of impacts is based on the implementation of the proposed Project in combination with other proposed and pending projects in the region. Other proposed and pending projects in the region under the cumulative context would include build-out of the City's General Plan, as well as development of the most recent planned land uses within the vicinity of the Project area, including the FPASP.

Impact 4.4-4: Cumulative loss of cultural resources. Based on the analysis below, the Project's incremental contribution to a cumulative impact is *less than significant*.

Prehistoric and historic cultural resources are unique and non-renewable resources. Development activities continue to damage and destroy both prehistoric and historic sites and features, in many cases, before the information inherent in the site could be reviewed, recorded, and interpreted. As noted above, the potential exists for unknown subsurface prehistoric and historic cultural resources to be unearthed during site excavation. The proposed project, along with other development in the City of Folsom, could damage or destroy cultural resources particular to the Project area.

The Project would contribute to a cumulative impact to two Historical Resources, portions of which are located on the Project site – the Brooks Hotel Site and Keefe- McDerby Mine Ditch. However, implementation of Mitigation Measure 4.4-1 reduced the impact to a less-than-significant level by requiring compliance with the procedures for mitigating significant impacts presented in the FAPA.

The potential exists for cultural resources to be discovered during construction earthwork and the potential exists for damage to or destruction of previously unknown cultural resources during ground-disturbing activities. However, potentially significant impacts to unknown cultural resources as related to the cumulative regional loss of cultural resources would be less than significant with implementation of the mitigation measures above. In addition, cumulative impacts to cultural resources would be less than significant if current and future projects in the region comply with CEQA requirements for mitigation of impacts to cultural resources [CCR Title 14, § 15126.4 (b)]. As such, the proposed Project's cumulative impact to cultural resources would be *less than significant*. Although the proposed Project would result in a change to approved land uses, the proposed Project would still include development on the same site, resulting in similar cumulative impacts to cultural resources as the approved FPASP.

Mitigation Measure for Impact 4.4-4

None required.

CONCLUSION

Based on the impact analysis presented above, the Russell Ranch Project will have a significant impact on Historical Resources as defined by CEQA. In addition, the mitigation measures presented herein, which are designed to address the impacts that will result from the land use proposed as part of the Specific Plan Amendment, are consistent with the requirements of the Specific Plan EIR/EIS, the 2015 EIR, and FAPA. The implementation of mitigation measures reduces the impact to *less than significant*.

Table 1 presents a summary of all required mitigation measures for the Russell Ranch Project. Written approval from USACE, when required as proof of compliance, may take the form either of a written notice to proceed with authorized activities under the 404 permit or written approval of the applicable mitigation documentation. Proof of compliance with pre-construction mitigation measures is provided in Attachment C.

Mitigation Measure	Proof of Compliance	Status of Compliance
4.4-1: Comply with the Programmatic Agreement	 Written approval from the USACE and/or SHPO: that the Russell Ranch and Backbone HPTPs have been approved; that the documentation generated by the implementation of the applicable portions of each HPTP has been prepared to the satisfaction of the USACE, including: proof that the inventory (survey) reports, evaluation of eligibility technical reports, determination or finding of effect reports, and HPTP reports have been accepted and approved by the USACE; a revised HPMP that incorporates the information generated through technical studies and implementation of the HPTPs for the project; that the HAER documentation of the Keefe McDerby Mine Ditch has been approved by the USACE and NPS; that the data recovery of the Brooks Hotel Site has been completed to its satisfaction. 	<u>Complete</u> . Copies of correspondence between USACE and SHPO, documenting approval are included in Attachment C.
4.4-2(a): Conduct Construction Personnel Education, Monitoring if Required, and Manage Unanticipated Discoveries	• Submit to the City a copy of the completed contractor awareness training program, which is defined as a copy of the job trailer poster, unanticipated discovery documentation form, and a completed attendance roster that documents the date of training and names of all construction personnel who received the training.	<u>Complete</u> . Copies of training materials are included in Attachment C. As workers are trained during construction phases further proof of compliance will be submitted to the City.
4-4.2(b): Suspend Activities if Human Remains are Encountered	Report of findings by a qualified professional archaeologist and record of consultation with the appropriate parties, including the NAHC.	Not complete/not applicable. This mitigation measure will only apply it the event of a discovery during construction.

In summary, the entire Russell Ranch Project area – inclusive of the non-backbone property, backbone infrastructure that bisects it, and the annex formerly known as Carr Trust – has been fully surveyed for Historical Resources, and all impacts to known resources have been mitigated and documentation approved by the USACE, SHPO, City, and consulting parties. Further, the changes to the land use as proposed in August 2017 do not result in any new, known impacts to Historical Resources that were not already contemplated and mitigated.

If you have any questions, you may reach me at (916) 782-9100 or by email at lwestwood@ecorpconsulting.com.

Sincerely,

Vioa Westwood

Lisa Westwood, RPA Director of Cultural Resources

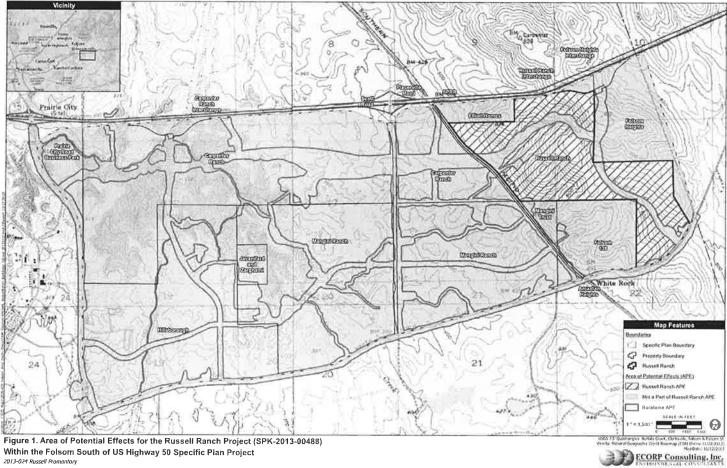
14

LIST OF ATTACHMENTS

Attachment A – Project Location Map Attachment B – References Cited Attachment C – Proof of Compliance

ATTACHMENT A

Project Location Map



ATTACHMENT B

References Cited

OVERALL PLAN AREA (APPLIES TO ALL PERMIT AREAS)

ECORP Consulting, Inc.

2011 Programmatic Agreement between the U.S. Army Corps of Engineers and the California Office of Historic Preservation Regarding the Folsom Plan Area Specific Plan, Sacramento County, California.

ECORP Consulting, Inc.

2013 First Amended Programmatic Agreement between the U.S. Army Corps of Engineers and the California Office of Historic Preservation Regarding the Folsom Plan Area Specific Plan, Sacramento County, California.

Westwood, L., Stephen Pappas, and Susan Lindström

- 2012 Folsom South of U.S. Highway 50 Specific Plan Project: Preliminary Historic Properties Synthesis Report. Prepared for Sacramento District, U.S. Army Corps of Engineers and California Office of Historic Preservation. ECORP Consulting, Inc., Rocklin. ECORP Project No. 2005-429
- 2013 Folsom South of U.S. Highway 50 Specific Plan Project: Historic Properties Management Plan. [Supersedes the Preliminary Historic Properties Synthesis Report] Prepared for Sacramento District, U.S. Army Corps of Engineers and California Office of Historic Preservation. ECORP Consulting, Inc., Rocklin. ECORP Project No. 2005-429

Windingstad, Jason D. and Jeffrey A. Homburg

- 2011 Geoarchaeological Assessment of the Folsom Specific Plan Project. Statistical Research, Inc. Technical Report 11-60. Tucson, Arizona.
- 2012 Geoarchaeological Testing for the Folsom Specific Plan Project. Statistical Research, Inc. Technical Report 12-71. Tucson, Arizona.

BACKBONE INFRASTRUCTURE PERMIT AREA

Westwood, Lisa, Roger D. Mason, and Stephen Pappas

2012 Cultural Resources Work Plan for the Folsom South of Highway 50 Specific Plan, Backbone Infrastructure Project, Sacramento County, California. Prepared for the Folsom Owners' Group and U.S. Army Corps of Engineers, Sacramento District. ECORP Consulting, Inc., Rocklin. ECORP Project No. 2005-429.2

Lisa Westwood, RPA, Katherine Knapp, RPA, Stephen Pappas, David Quivey, and Roger Mason, RPA

2012 Cultural Resources Inventory Report for the Backbone Infrastructure Permit Area, Folsom South of U.S. Highway 50 Specific Plan Project, Sacramento County, California. Prepared for Folsom Owner's Group and U.S. Army Corp of Engineers, Sacramento District. ECORP Consulting, Inc., Rocklin. ECORP Project No. 2005-429.3

Knapp, Katherine and Lisa Westwood

2012 Cultural Resources Evaluation Plan for the Backbone Infrastructure Permit Area, Folsom South of U.S. Highway 50 Specific Plan Project, Sacramento County, California. ECORP Consulting, Inc., Rocklin. ECORP Project No. 2005-429.3

Mason, Roger, Lisa Westwood, Katherine Knapp, Stephen Pappas, and David Quivey

2013 Cultural Resources Testing and Evaluation Report for the Backbone Infrastructure Permit Area, Folsom South of U.S. Highway 50 Specific Plan Project, Sacramento County, California. ECORP Consulting, Inc., Rocklin. ECORP Project No. 2005-429.3

Westwood, Lisa and Katherine Knapp

2013 Determination of Effect Report for the Backbone Infrastructure Permit Area, Folsom South of U.S. Highway 50 Specific Plan Project, Sacramento County, California. Prepared for the Folsom Owners' Group and U.S. Army Corps of Engineers, Sacramento District. ECORP Consulting, Inc., Rocklin. ECORP Project No. 2005-429.3

Westwood, L. and Katherine Knapp

 Historic Property Treatment Plan for the Backbone Infrastructure Permit Area, Folsom South of U.S. Highway 50 Specific Plan Project Sacramento County, California. ECORP Project No. 2005-429.3. ECORP Consulting, Inc., Rocklin. ECORP Project No. 2005-429.3

ECORP

2014 Cultural Resources Impact Assessment, Backbone Infrastructure Project Specific Plan Amendment for the Folsom South of the U.S. Highway 50 Specific Plan Project. ECORP Backbone CEQA Support

Mason, Roger, Pappas, Stephen, Westwood, Lisa, and Adams, Jeremy

2015 Data Recovery Report for Archaeological Sites in the Backbone Infrastructure Area of Potential Effects, Folsom South of U.S. Highway 50 Specific Plan Project, Sacramento County, California. ECORP Consulting, Inc., Rocklin. ECORP Project No. 2005-429.6

Adams, Jeremy

- 2015 Addendum to Keefe McDerby Mine Ditch, Near the Overpass of U.S. Highway 50 over Placerville Road, Folsom, Sacramento County, California. HAER No. CA-195. Report on file at ECORP Consulting, Inc., Rocklin, California.
- 2015 Addendum to Natomas Ditch System, Rhoades' Branch Ditch, Near the Intersection of White Rock Road and Scott Road, Folsom, Sacramento County, California. HAER No. CA-144-B. Report on file at ECORP Consulting, Inc., Rocklin, California

RUSSELL RANCH PERMIT AREA (FORMERLY RUSSELL-PROMONTORY)

Westwood, L., K. Knapp, S. Pappas, D. Quivey, R. Mason

- 2012 Cultural Resources Inventory Report for the Mangini Ranch, Mangini Trust, Arcadian Heights, and Russell-Promontory APEs within Folsom South, Folsom South of U.S. Highway 50 Specific Plan Project Sacramento County, California. Prepared for Folsom Owner's Group and U.S. Army Corp of Engineers, Sacramento District. ECORP Project No. 2005-429.3
- Knapp, K. and Lisa Westwood
- 2013 Cultural Resources Evaluation Plan for the Russell Ranch Permit Area, Folsom South of U.S. Highway 50 Specific Plan Project, Sacramento County, California. ECORP Consulting, Inc., Rocklin. ECORP Project No. 2013-024

Knapp, K., Lisa Westwood and Stephen Pappas

2013 Cultural Resources Testing and Evaluation Report for the Non-Backbone Russell Ranch Permit Area, Folsom South of U.S. Highway 50 Specific Plan Project, Sacramento County, California. ECORP Consulting, Inc., Rocklin. ECORP Project No. 2013-024.1

Westwood, L. and Katherine Knapp

2013 Finding of Effect Report for the Non-Backbone Russell Ranch Permit Area, Folsom South of U.S. Highway 50 Specific Plan Project, Sacramento County, California. Prepared for the Folsom Owners' Group and U.S. Army Corps of Engineers, Sacramento District. ECORP Consulting, Inc., Rocklin. ECORP Project No. 2013-024.1

Westwood, L., and K. Knapp

2013 Historic Property Treatment Plan for the Non-Backbone Russell Ranch Permit Area, Folsom South of U.S. Highway 50 Specific Plan Project Sacramento County, California, ECORP Project No. 2013-024.1

MANGINI (CARR) TRUST (ANNEX)

Westwood, L., K. Knapp, S. Pappas, D. Quivey, R. Mason

2012 Cultural Resources Inventory Report for the Mangini Ranch, Mangini Trust, Arcadian Heights, and Russell-Promontory APEs within Folsom South, Folsom South of U.S. Highway 50 Specific Plan Project Sacramento County, California. Prepared for Folsom Owner's Group and U.S. Army Corp of Engineers, Sacramento District. ECORP Project No. 2005-429.3

Lisa Westwood

- 2015 Inventory and Finding of Effect for Historic Properties in the Mangini (Carr) Trust Property, within the Folsom South of Us Highway 50 Specific Plan Area, Sacramento County, California. Section 106 Letter - TNHC portion of Carr Trust Finding of No Historic Properties Affected
- 2015 Inventory and Finding of Effect for Historic Properties in the Mangini (Carr) Trust Property, within the Folsom South of Us Highway 50 Specific Plan Area, Sacramento County, California. Section 106 Letter - RainTree portion of Carr Trust Finding of No Historic Properties Affected

ATTACHMENT C

Proof of Compliance



DEPARTMENT OF THE ARMY U.S. ARMY ENGINEER DISTRICT, SACRAMENTO CORPS OF ENGINEERS 1325 J STREET SACRAMENTO CA 95814-2922

August 26, 2015

Regulatory Division (SPK-2007-02159, SPK-2006-00984, SPK-2013-00486, SPK-2013-00485, and SPK-2013-00488)

Ms. Christy Avery Cultural Resources National Park Service 909 1st Ave, 5th Floor Seattle, WA 98104

Dear Ms. Avery:

We are continuing consultation regarding the proposed Folsom South of U.S. Highway 50 Specific Plan (Specific Plan) and the Keefe-McDerby Mine Ditch. On July 6, 2011, the U.S. Army Corps of Engineers, Sacramento District and the California State Historic Preservation Officer executed a Programmatic Agreement (PA) and executed a First Amended Programmatic Agreement (FAPA) on October 3, 2013, to meet the requirements of Section 106 of the National Historic Preservation Act for the Specific Plan. The Specific Plan is composed of multiple project proponents and developers and covers approximately 3,510 acres. The Specific Plan area is located south of Highway 50, east of Prairie City Road, north of White Rock Road, and west of the El Dorado County line in portions of Sections 24, 25, 26, 27, 30, 31, 34, 35, and 36 of Township 12 North, Range 7 East, Mount Diablo Meridian, in the City of Folsom, Sacramento County, California.

In accordance with the FAPA, on September 10, 2014, we requested your determination of the appropriate level of HAER documentation for the Keefe-McDerby Mine Ditch. In a letter dated December 15, 2014, Dr. Elaine Jackson-Retondo of the National Park Service (NPS), Pacific West Region, issued a stipulation letter for the Historic American Engineering Record Documentation (HAER) documentation, which provided details and guidance for the written historical and descriptive data and photographs to be included and the organization of documentation that is required. The stipulation letter further required the Corps to provide a draft copy of the HAER documentation, including photocopies of the large format photographs, to the NPS for review. On March 3, 2015, we provided you with the draft HAER documentation for the Keefe-McDerby Mine Ditch for your review and comment. In a letter dated March 30, 2015, you provided comments regarding the draft HAER documentation. The draft HAER documentation was revised accordingly.

Please find enclosed the final HAER documentation for the Keefe-McDerby Mine Ditch, including two archival copies (one for the Library of Congress and one for the State Historic Preservation Office) and one Xerox copy. Please refer to identification numbers SPK-2007-02159, SPK-2006-00984, SPK-2013-00486, SPK-2013-00485, and SPK-2013-00488 in any correspondence concerning the Keefe-McDerby Mine Ditch. If you have any questions, please contact Ms. Erin Hess at our Regulatory Division, Sacramento District, U.S. Army Corps of Engineers, 1325 J Street, Room 1350, Sacramento, California, 95814-2922, <u>erin.e.hess@usace.army.mil</u>, or telephone (916) 557-6740.

Sincerely,

NioamGelon

Lisa M. Gibson Regulatory Permit Specialist Regulatory Division

Enclosures:

(2) Final Archival HAER for Keefe-McDerby Ditch

(1) Final Xerox HAER for Keefe-McDerby Ditch

cc (w/o encl):

Ms. Lisa Westwood, ECORP Consulting, Inc., Iwestwood@ecorpconsulting.com



United States Department of the Interior

NATIONAL PARK SERVICE Pacific West Region 333 Bush Street, Suite 500 San Francisco, CA 94104-2828



October 20, 2015

Lisa M. Gibson Department of the Army U.S. Army Engineer District, Sacramento Corps of Engineers 1325 J Street Sacramento, CA 95814-2922

2015 Mr. Walty Theorem,

NATIONAL

Re: Final Historic American Engineering Record documentation for CA-144-B and CA-195

Dear Ms. Gibson,

The National Park Service acknowledges the receipt of and accepts the Historic American Engineering Record (HAER) documentation for the Rhoades' Branch Ditch, CA-144-B, and Keefe McDerby Mine Ditch, CA-195. The completed documentation will be transmitted to the Prints and Photographs Division of the Library of Congress. The records are in the public domain and will be accessible through the library. We will also transmit a copy of each report to the California State Historic Preservation Officer.

Sincerely,

uto Clicin for

Elaine Jackson-Retondo, Ph.D. History Program Manager Pacific West Regional Office

TAKE PRIDE



DEPARTMENT OF THE ARMY

U.S. ARMY ENGINEER DISTRICT, SACRAMENTO CORPS OF ENGINEERS 1325 J STREET SACRAMENTO CA 95814-2922 November 5, 2015

REPLY TO ATTENTION OF

Regulatory Division (SPK-2007-02159)

Ms. Julianne Polanco State Historic Preservation Officer California Office of Historic Preservation 1725 23rd Street, Suite 100 Sacramento, California 95816

Dear Ms. Polanco:

This letter concerns the submittal of an Annual Report of activities carried out in accordance with the *First Amended Programmatic Agreement Between the U.S. Army Corps of Engineers and the California Office of Historic Preservation Regarding the Folsom Plan Area Specific Plan, Sacramento County, California* (FAPA). In accordance with the 36 CFR 800.4 (b)(2) and 36 CFR 800.14, the U.S. Army Corps of Engineers and the California State Historic Preservation Officer executed a Programmatic Agreement (PA) on July 6, 2011, and the FAPA on October 3, 2013, to meet the requirements of Section 106 of the National Historic Preservation Act for the proposed Folsom South of U.S. Highway 50 Specific Plan (Specific Plan).

In accordance with Stipulation 7 of the FAPA, we are providing you with an Annual Report regarding activities carried out pursuant to the FAPA. The Annual Report is to present a summary of actions, all findings and determinations, accomplishments, public objections, and inadvertent effects for individual projects within the Specific Plan area. The Annual Report is required to be submitted within 45 days of the anniversary date of the FAPA, which is on or before November 17, 2015. A copy of the FAPA was provided with the 2014 Annual Report. A reconciliation of the terms of the FAPA, by stipulation, is provided in Enclosure 1. A summary table of the circulation of all technical studies prepared under the PA or FAPA is provided in Enclosure 2.

By copy of this letter, we are also providing a copy of the Annual Report to the concurring and consulting parties to the FAPA, including the Tribes, historical society, and applicant for their review to determine the effectiveness of the FAPA as an alternative to the standard Section 106 consultation procedures. Please refer to identification number SPK-2007-02159 in any correspondence concerning this project. If you have any questions, please contact Ms. Erin Hess at our Regulatory Division, U.S. Army Corps of Engineers, Sacramento District, 1325 J Street, Room 1350, Sacramento, California, 95814-2922, by email at *Erin.E.Hess@usace.army.mil*, or telephone at 916-557-6740.

Sincerely,

Nija Mcasan

Lisa M. Gibson Regulatory Permit Specialist Regulatory Division

Enclosures

CC:

- Mr. David Miller, City of Folsom, 50 Natoma Street, Folsom, CA 95630
- Mr. Anthony Ikeda Kolar, Folsom Historical Society, 823 Sutter Street, Folsom, CA 95630
- Mr. Daniel Fonseca, Shingle Springs Band of Miwok Indians, Post Office Box 1340, Shingle Springs, CA 95682
- Mr. Jason Camp, United Auburn Indian Community, 10720 Indian Hill Road, Auburn, CA 95603
- Mr. Steven Hutchason, Wilton Rancheria, 9728 Kent Street, Elk Grove, CA 95624
- Mr. Jlm Ray, MacKay & Somps Engineers, 1552 Eureka Road, Suite 100, Roseville, CA 95661

cc: (w/o encls)

Ms. Lisa Westwood, ECORP Consulting, Iwestwood@ecorpconsulting.com

FIRST AMENDED

PROGRAMMATIC AGREEMENT BETWEEN THE U.S. ARMY CORPS OF ENGINEERS AND THE CALIFORNIA OFFICE OF HISTORIC PRESERVATION REGARDING THE FOLSOM PLAN AREA SPECIFIC PLAN, SACRAMENTO COUNTY, CALIFORNIA

WHEREAS, this First Amended Programmatic Agreement (FAPA) fully supersedes all provisions of the "Programmatic Agreement Between the U.S. Army Corps of Engineers (Corps) and the California State Historic Preservation Officer (SHPO) regarding the Folsom Plan Area Specific Plan, Sacramento County, California." executed on July 13, 2011; and

WHEREAS, the Sacramento District of the Corps, under the authority of Section 404 of the Clean Water Act (33 U.S.C. § 1344) may issue permits ("Section 404 Permits") (the Undertakings), for projects within the proposed Folsom Plan Area Specific Plan ("Specific Plan Area") in Sacramento County, California; and

WHEREAS, multiple project proponents and local agencies ("Applicants or Permittees") have submitted or will submit applications to the Corps for a Section 404 Permit for their respective individual projects (Project[s]) within the Specific Plan Area and serve as Concurring parties to this FAPA; and

WHEREAS, it is the intent of the Corps, the SIIPO and the Applicants to provide for the uniform treatment of, and to address the cumulative effects to, Historic Properties through the implementation of this amendment; and

WHEREAS, the Folsom Historical Society, Shingle Springs Band of Mlwok Indians, The Wilton Rancheria, and the United Auburn Indian Community have been contacted and afforded the opportunity to participate in the Section 106 process and this FAPA; and

WHERE 4S, the Advisory Council on Historic Preservation (ACHP) was afforded an opportunity to comment or participate in the development of the PA and declined in a letter dated December 2, 2010; and

WHEREAS, in accordance with Stipulation 16 of the original PA, the PA is hereby amended by the Signatorics without further consultation with the ACHP; and

WHEREAS, the individual Applicants will proceed with Project-specific development independently of one another with a potential build-out of 20 years within the Specific Plan Area; and

WHEREAS, the Corps has determined that the Projects within the Specific Plan Area may have an effect on Historic Properties that are either included in, or are eligible for inclusion in the National Register of Historic Places (NRHP) and has consulted with the SHPO, pursuant to Section 106 of the National Historic Preservation Act of 1966, as amended (NHPA) and its implementing regulations codified in 36 CFR Part 800 (August 2004); and

WHEREAS, the Historic Properties include, but are not limited to, several historic districts that span multiple Projects within the Specific Plan Area and are considered regional in scope; and

WHEREAS, the remaining identification, evaluation, determination of effect, and resolution of adverse effects will be carried out separately by each Applicant under the authority of the Corps, which will continue as lead federal agency for each consultation phase, and additional Historic Properties may be identified during the process; and

WHEREAS, this agreement addresses all phases and segments of the Specific Plan Area project, including off-site infrastructure; and

Erril Annulei Pegnamusta Agreemet Isilaan Martic Usir, Dasko

1-phile/or 10, 2017

WHEREAS, the signatories of this FAPA commit to a cooperative relationship and timely review of documentation generated under this FAPA; and

WHEREAS, the definitions set forth in 36 CFR 800.16 are incorporated herein by reference and apply throughout this FAPA; and

WHEREAS, the definitions for signatory parties set forth in 36 CFR 800.6(c)(1), and the definitions for concurring parties set forth in 36 CFR 800.6(c)(3) are incorporated herein by reference and apply throughout this FAPA; and

WHEREAS, pursuant to Section 404 of the Clean Water Act, the Corps is responsible for the implementation of the stipulations included herein, and as signatories to this FAPA the Corps and SHPO have the authority to enforce, amend, and terminate this FAPA; and

WHEREAS, this FAPA fulfills Mitigation Measure 3A.5-1 of the Environmental Impact Statement prepared for the entire Specific Plan Area for which a Record of Decision was issued on 11 August 2011, for compliance with the National Environmental Policy Act and will be included as a condition of any Section 404 Permits issued by the Corps in the Specific Plan Area; and

WHEREAS, this FAPA and its subsequent Historic Property Treatment Plan and property-specific Treatment Plans, provide for the means by which resolution of adverse effect to Historic Properties will occur;

NOW, THEREFORE, the Corps and the SHPO agree that the proposed Undertakings shall be implemented in accordance with the following stipulations in order to take into account the effects of the Undertakings on Historic Properties and to satisfy the Corps' Section 106 responsibilities for all individual aspects of the Undertakings.

STIPULATIONS

The Corps shall ensure that the following measures are carried out.

Stipulation 1 Professional Qualifications Standards

The Corps shall ensure that historic, architectural, and archaeological work conducted pursuant to this FAPA is carried out by, or under the direct supervision of a person or persons meeting qualifications set forth in the Secretary of the Interior's Professional Qualification Standards in accordance with 36 CFR Part 61.

Stipulation 2

Specific Plan Area of Potential Effects and Pre-Project Resolution of Adverse Effects (Cultural Context)

A. The Corps has determined and documented the Specific Plan Area of Potential Effects (APE) for the Undertakings in consultation with SHPO. SHPO concurred in a letter dated October 19, 2009. The APE is located on the Folsom, Buffalo Creek, Clarksville, and Folsom S.E. 7.5 Minute U.S.G.S. topographic quadrangle maps in T. 9 N., R. 8 E. The APE is bounded by Highway 50 to the north, Prairie City Road to the west, the Sacramento and El Dorado County line to the east, and White Rock Road to the south. In addition, the off-site water transfer alignments, off-site roads, two new interchanges, two interchange improvements, and construction of one new overcrossing along Highway 50 between the current Prairie City Road Interchange and the El Dorado and Sacramento County line are included in the APE (Appendix A). The Specific Plan Area, for which a general Section 404 Permit application (USACE ID# 2007-02159) has been filed, is comprised of several development projects for which specific Section 404 Permit applications have been submitted, or will be submitted, to the Corps. The development projects (Projects) are currently designated in Appendix B to this FAPA. As applicants are added or removed from the Specific Plan, the table in Appendix B will be modified, without having to amend the FAPA, and signatories to this PA shall be notified in writing accordingly, and new additions shall be offered an opportunity to be Concurring parties on this PA.

- B. The Specific Plan's APE includes all areas where effects could occur from construction of the Projects listed in Appendix B. Future project design changes may require redefining the APE and the development projects within it. Each Section 404 Permit application shall have its own Project-specific APE designated by the Corps and approved by SHPO. If some of the Projects are merged or segregated, a Project will be defined as the area to which a specific Section 404 Permit application applies. The Corps shall consult with SHPO in a timely manner to amend the boundaries of the APE. Amendment of the APE, by agreement of the signatories, shall not require amendment of this FAPA. Project-specific APEs shall not extend beyond the Section 404 permit area as designated by the Corps.
- C. Because each Project will require an individual Section 404 permit application and the Projects will be independent of one another, the Corps has determined that the resolution of adverse effects to Historic Properties that span more than one individual 404 permit application must be completed before the Corps makes a decision on any affected Section 404 permit applications. Therefore, the Corps will ensure that adverse effects are resolved prior to the issuance of separate Section 404 permits for each Applicant.
- D. Using the previous research conducted on historic districts to date, and where said previous research is deemed adequate by the Corps, the evaluation of significance, a portion of the resolution of adverse effect (the archival research and documentation), and the development of a Work Plan for the remaining identification and evaluation shall be carried out in advance of any Section 404 permit approval. The work will be conducted at a level (determined adequate by the Corps and SHPO) that will allow the remaining resolution of adverse effects to be carried out on a Project-specific basis by individual applicants independently of one another.
- E. The Preliminary Historic Properties Synthesis (HPS) resulting from this work shall include the following components:
 - 1. National Register evaluation of significance for the Rhodes' Diggings Mining District;
 - restatement of the previous Determination of Eligibility of the Alder Creek Corridor Mining District, and a review of other districts previously documented within the Specific Plan Area APE;
 - historic context statement for the Specific Plan Area, based on research conducted to date, supplemented with additional research, if necessary;
 - 4. delineation of the boundaries of historic districts, sites, and features based on research conducted to-date, supplemented with additional research, if necessary;
 - 5. results of previously conducted archival research for the historic mining districts;
 - 6. research design and work plan to guide development of property-specific HPTPs; and
 - 7. Professional standards and guidelines for all work carried out under the FAPA.

This Preliminary HPS will not include any analysis relative to the larger "paper districts" known as the Folsom Mining District and American River Placer Mining District.

- F. This Preliminary HPS shall also serve as a mitigation document for the Specific Plan Area (see Stipulation 6).
- G. At its discretion, or when required by Stipulation 5, the Corps shall consult with SHPO and/or the ACHP pursuant to 36 CFR Part 800 for any individual action covered by this FAPA.

Stipulation 3 Review of Preliminary Historic Properties Synthesis

- A. The Corps shall ensure that the draft Preliminary HPS is submitted to the SHPO for review and comment. SHPO shall have 30 calendar days after receipt of the draft Preliminary HPS to comment to the Corps. The Corps shall ensure that any comments received during this time period are taken into account and incorporated into the final HPS.
- B. The Corps, in recognizing the unique legal and political relationship between the United States and with Indian tribal governments, shall also afford the Native Americans an opportunity to review the draft Preliminary IIPS in accordance with Stipulation 9. The Corps shall also make a reasonable and good-faith effort to afford other

concurring parties (such as applicants or historical societies) an opportunity to review the draft Preliminary HPS. Concurring parties shall have 30 calendar days after receipt of the draft Preliminary HPS to comment to the Corps. The Corps shall consider comments received during this time period and incorporate such comments into the draft Preliminary HPS to the extent practicable; however, the Corps is not required to revise the Preliminary HPS in response to any comments received.

- C. The Corps shall make every effort to resolve disputes that may arise from conflicting comments by SHPO, or concurring parties via telephone conversations or other informal means of communication. In the event that disputes are not easily remedied, the Corps shall resolve them in accordance with Stipulation 14. Failure by SHPO or any of the concurring parties to comment within the 30 calendar day time period shall not preclude the Corps from allowing the Preliminary HPS to be finalized.
- D. If the Preliminary HPS is revised in response to comments, the Corps shall provide the revised Preliminary HPS to SHPO and the concurring parties for review. SHPO and the concurring parties shall provide any comments on the revised Preliminary HPS to the Corps within 30 calendar days. If no comments are provided within 30 calendar days, the Corps may proceed.
- E. Once the signatories determine that the Preliminary HPS is adequate, the Corps shall authorize the Applicant(s) to proceed with the Work Plan contained within the Preliminary HPS before issuing any Section 404 Permits. Within 30 days of approving the final Preliminary HPS, the Corps shall provide a copy of the final document to SHPO and the concurring parties.

Stipulation 4 Revision of the Preliminary HPS

In conjunction with the execution of this FAPA, the Corps shall ensure that the Preliminary HPS (previously prepared under the original PA) and in accordance with Stipulations 2 and 3 is revised and renamed "Historic Property Management Plan (HPMP)" (Appendix C). The revision shall include the addition of a section on the framework and guidelines for addressing: 1) the remaining identification and evaluations of historic properties under this FAPA; 2) subsequent and related consultation and review processes; and 3) preparation of the determinations of effect and HPTPs. These additions were as previously agreed upon as part of the originally executed PA. The HPMP will also accommodate future attachments that include property-specific HPTPs and resulting technical studies. Revisions to the Preliminary HPS (HPMP) shall not require a modification or amendment to this FAPA.

Stipulation 5

Development and Review of Project-Specific Historic Property Treatment Plans

- A. The Corps shall apply the Criteria of Adverse Effect pursuant to 36 CFR 800.5(a) (1) to all Historic Properties within the APE that will be affected by the Project. Findings of effect (FoE) shall be made in consultation with the SHPO, affected Native American Tribes and other interested parties, subject to Stipulation 6D. Separate FoEs shall be produced for each development project listed in Attachment B.
- B. The Corps shall submit the FoE to the SHPO, affected Native American Tribes, and other interested parties for review and comment, subject to Stipulation 6D. SHPO shall have 30 calendar days after receipt of the FoE to provide comments to the Corps. The Corps shall ensure that any comments received during this time period are taken into account and incorporated into the final FoE. If SHPO fails to respond within 30 days, the Corps may proceed.
- C. As directed by the HPMP, the Corps shall develop a property-specific HPTP for each individual APE, which provides the site-by-site actions required to resolve adverse effects to individual Historic Properties. The HPTPs shall be appended to the HPMP.
- D. The Corps shall submit each HPTP to the SHPO, affected Native American Tribes, and other interested parties, subject to Stipulation 6D, for review and comment. SHPO shall have 30 calendar days after receipt of the HPTP to provide comments to the Corps. The Corps shall ensure that any comments received during this time period are taken into account and incorporated into the final HPTP. If SHPO fails to respond within 30 days, the Corps may proceed.

- E. If the HPTPs are revised as a result of comments, the Corps shall afford the SHPO and appropriate concurring parties 30 calendar days to review and comment on the revised documents. If no comments are received within 30 calendar days, The Corps may finalize the HPTP.
- F. Once the Signatories determine that an HPTP is adequate, the Corps shall issue authorization to proceed with the implementation of the HPTP. Project-specific Memoranda of Agreement are not required.
- G. If a specific development project includes a portion of an eligible historic district, the SHPO will not approve the HPTP for that development project until all HPTPs of other development projects containing a portion of said district have been approved unless Stipulation 2 has been satisfied.
- H. The Corps shall ensure that any comments received during this time period are taken into account and, where feasible, incorporated into the final documents. The Corps shall make every effort to resolve disputes that may arise from conflicting comments by the signatories or concurring parties via telephone conversations or other informal means of communication. In the event that disputes are not easily remedied, the Corps shall resolve them in accordance with Stipulation 14.
- 1. Final drafts of the HPTPs will be provided to SHPO, the ACHP, affected Native American tribes, and other interested parties, subject to Stipulation 6D.

Stipulation 6 Technical Reports and Historic Properties Management Plan

- A. The results of the implementation of the HPTPs shall be documented in a comprehensive confidential technical report(s) that follow the guidelines of the Secretary of the Interior and the California Office of Historic Preservation.
- B. As Project-specific surveys, evaluation, and data recovery studies are carried out for individual Projects, results that pertain to the historical period will be incorporated into the cultural context in the HPMP with technical reports attached as appendices in sequence. Studies that focus solely on resources from the prehistoric period will be reported separately, via project-specific technical reports. Information generated during the early planning process and as presented in the HPMP will be modified as more data are generated during miligation. The HPMP will be a dynamic document which may require revisions throughout the course of the build-out of the Specific Plan. Revisions to the HPMP will not require amending the FAPA.
- C. The Corps shall ensure that the revised HPMP is submitted to the SHPO and appropriate concurring parties for review and comment, subject to Stipulation 6D. Reviewers shall have 30 calendar days after receipt of the draft reports to provide comment to the Corps. Review by Native American tribes or individuals shall be in accordance with Stipulation 9. The SHPO will have five additional days to consider the comments of other parties to the consultation and review. The Corps shall ensure that any comments received during this time period are taken into account and, where feasible, incorporated into the final reports.
- D. Dissemination of technical documentation shall not conflict with Section 304 of the National Historic Preservation Act, with respect to confidentiality of data.

Stipulation 7 Annual Reporting

USACE shall prepare and circulate among the signatory and concurring parties to this Agreement an Annual Report documenting the activities carried out pursuant to this Agreement. USACE shall submit the Annual Report to the Agreement signatory and concurring parties within forty-five (45) days of the anniversary of this Agreement's execution. The Annual Report is to present a summary of actions taken under the Agreement, all findings and determinations, accomplishments, public objections, and madvertent effects. The Agreement signatory and concurring parties will review the Annual Report to determine the effectiveness of the Agreement as an alternative to the standard Section 106 consultation procedures under 36 CFR Part 800. Annual reporting will be in effect until the PA has been terminated

it is the Americka's Registrational (Constraint) Robinson Africalis, Physic Review, 19

Stipulation 8 Permissions to Proceed With Construction

- A. The Applicants shall be allowed to proceed with construction following compliance with all other pertinent requirements of the permit conditions and under any of the following terms.
 - 1. the Corps and SHPO have determined that there are no cultural resources within the APE for a particular construction segment; and
 - 2. the Corps and SHPO have determined that there are no Historic Properties within the APE for a particular construction segment; or
 - the Corps, after consultation with the SHPO and interested persons, has implemented an adequate HPTP for the construction segment, and
 - (a) the fieldwork phase of the HPTP has been completed; and
 - (b) the Corps has accepted a summary of the fieldwork performed and a reporting schedule for that work.
- B. If any development project includes a portion of a National Register-eligible district that will be adversely affected, then construction will not proceed until Stipulation 2 has been satisfied.

Stipulation 9 Project-Specific Public and Native American Involvement

- A. In consultation with potentially interested Native American tribes, the Corps will identify Historic Properties of traditional religious and cultural importance.
- B. The Corps shall seek comments from all potentially interested Native American tribes in light of the guidance provided in National Register Bulletin 38 in making determinations of eligibility for any Traditional Cultural Properties as these are defined in Bulletin 38. Those Native American tribes or individuals need not be concurring parties to this FAPA. All reviewers shall have not less than 30 calendar days after receipt to provide comments to the Corps. The Corps shall ensure that any comments received during this time period are taken into account and, where feasible, incorporated into the final survey and evaluation reports.
- C. Pursuant to 36 CFR 800.6(c)(2)-(3), the Corps shall consider requests by others to become concurring parties to this FAPA.
- D. The interested public, in addition to Native American tribes, will be invited to provide input on the identification, evaluation, and proposed treatment of Historic Properties. Depending on the specific nature of the Undertaking, this will be done through letters of notification, public meetings, and site visits.
- E. The Corps The Corps, in recognizing the unique legal and political relationship between the United States and with Indian tribal governments, shall afford the Native Americans an opportunity to participate in the development and implementation of the terms of this FAPA, including inventory reports, evaluation plans and reports, and during the resolution of adverse effect for those resources within each APE that are either exclusively or partially affiliated with prehistorie or ethnographic resources. Reviewers shall respond in a timely manner and no later than 30 calendar days from the receipt of the document. Failure by any reviewer to comment within this time period shall not preclude the Corps from proceeding or allowing draft reports to be finalized. The Corps shall ensure that all Native American reviewers shall expeditiously receive copies of all final survey and evaluation reports.

Stipulation 10 Modifications and Additions to Off-Site Infrastructure

Upon the addition or modification of the Specific Plan Area or related "off-site" infrastructure elements, the Corps and SHPO shall consult on the need to modify the APE for the Specific Plan Area. If the elements are found to be part of the APE and not under a separate Undertaking, then they shall be subject to the provisions of this FAPA. If off-site infrastructure elements are found not to be part of the APE, then the additions will be subject to 36 CFR Part 800.

Stipulation 11 Discovery of Unanticipated Historic Properties

If potentially National Register-eligible resources are discovered or inadvertently affected during construction, ground disturbing activities will cease until the provisions of 36 CFR 800.13(a) are met. The Corps will submit written notification describing the circumstances of the discovery to the SHPO within two working days (e.g., letter or email notification). The Corps will provide the SHPO, the ACHP, affected Native American Tribes, and interested parties an opportunity to review and comment on proposed treatment. The SHPO has two working days to respond by facsimile machine, telephone, and/or email following initial contact by the Corps.

Stipulation 12 Curation

The Corps will ensure that all cultural materials and associated records resulting from identification, evaluation, and treatment efforts conducted under this FAPA shall be properly maintained until analyses specified in the HPTP are complete. Should the Applicants agree to curate the cultural materials and associated records after all analysis is completed, they shall be curated in conformance with 36 CFR 79.

Stipulation 13 Treatment of Human Remains and Associated Objects

The Corps will ensure that Native American human remains, grave goods, items of cultural patrimony, and sacred objects encountered during the Undertaking are treated in accordance with the requirements of Section 7050.5 of the California State Health and Safety Code, Section 5097.98 of the California Public Resources Code, and Assembly Bill 2641.

Stipulation 14 Dispute Resolution

- A. Should the SHPO object within 30 calendar days to plans provided for review pursuant to this FAPA or to actions proposed or carried out pursuant to this FAPA, the Corps and SHPO shall consult for 30 calendar days to resolve the objection. If the objection is resolved within this time frame, the parties shall proceed in accordance with the terms of that resolution. If the Corps determines that the objection cannot be resolved, the Corps shall forward all documentation relevant to the dispute to the ACHP in accordance with procedures specified in 36 CFR 800.7. Within 30 calendar days following receipt of any ACHP comments, the Corps shall make a final decision regarding resolution of the objection and in writing notify the SHPO and the ACHP of that decision. The objection shall thereupon be resolved. In reaching a final decision regarding the objection, the Corps shall take into account any comments received from the SHPO and the ACHP pursuant to this stipulation.
- B. The Corps' responsibility to carry out all actions required by this FAPA that are not the subject of the dispute shall remain unchanged.

Stipulation 15 Amendments, Noncompliance, and Termination

- A. If any signatory believes that the terms of this FAPA cannot be carried out or are not being met, or that an amendment to its terms should be made, that signatory will immediately consult with the other Signatory to consider and develop amendments to this FAPA pursuant to 36 CFR 800.6(c)(7). The amendment process culminates in the issuance of an amended PA, which replaces the previous FAPA on its effective date. Amendments to the FAPA will only become effective upon approval of all the Signatories.
- B If this FAPA is not amended as provided for in this stipulation, any Signatory may terminate it. The party proposing termination of the FAPA will provide the other Signatory and concurring parties with an explanation in writing of the reasons for proposing termination in accordance with 800.6(c)(8). Within seven calendar days following receipt of such notification, the parties shall consult for up to 45 days to seek alternatives to termination. Should such consultation result in agreement on an alternative to termination, the parties shall proceed in accordance with the terms of that agreement. Concurring parties may not terminate or amend this FAPA.
- C. In the event of termination of this FAPA, the Corps shall comply with the provisions of 36 CFR Part 800 for all Undertakings covered by this FAPA.

Stipulation 16 Duration of the FAPA

- A. If any Project has not been authorized under Section 404 of the Clean Water Act within ten (10) years following execution of this FAPA by the signatory parties, this FAPA shall automatically terminate and have no further force or effect. In such event, the Corps shall notify the other FAPA parties in writing and, if it chooses to continue with the Undertaking, shall reinitiate review of the Undertaking in accordance with 36 CFR Part 800. If the FAPA should be terminated because the Undertaking no longer meets the definition of an "Undertaking" set forth in 36 CFR 800.16(y), Stipulation 15c shall apply.
- B. This FAPA will be in effect through the Corps' implementation of the Undertakings, and will terminate and have no further force or effect when the Corps, in consultation with SIIPO, determines that the terms of this FAPA have been fulfilled in a satisfactory manner and/or Corps involvement in the project has ended. The Corps will provide the other SHPO and concurring parties with written notice of its determination and of termination of this FAPA.
- C. The Corps shall be responsible for monitoring the work being performed under this FAPA, including ensuring that all mitigation documentation is incorporated into the HPMP, as amended. The Corps is responsible for initiating consultations with SHPO in advance of expiration of this FAPA, in accordance with Stipulation 15, above.
- D. If the FAPA has not been, or is not expected to be, fully implemented within ten (10) years of the anniversary date of the execution of this FAPA, and if the FAPA has not been terminated, then the signatories shall initiate consultation no less than 365 days prior to the expiration of this FAPA to reconsider its terms. Reconsideration may include a continuation (extension) of the FAPA as originally executed, amendment, or termination.

Stipulation 17 Effective Date

This FAPA shall take effect on the date that it has been fully executed by the Corps and the SHPO.

EXECUTION of this FAPA by the Corps and the SHPO, its transmittal to the ACHP, and subsequent implementation of its terms, evidence that the Corps has afforded the ACHP an opportunity to comment on the Undertaking and its effects on Historic Properties, that the Corps has taken into account the effects of the Undertaking on Historic Properties, and that the Corps has satisfied its responsibilities under Section 106 of the National Historic Preservation Act and applicable implementing regulations for all aspects of the Undertaking.

Tiert Annalet Programmers Annaeut Taean Anagir Play Propert

SIGNATORIES:

U.S. ARMY CORPS OF ENGINEERS, SACRAMENTO DISTRICT

Myul By: Mula Far Name: Michael S. Jewell

Date: 2 Oct 2013

Title: Chief, Regulatory Division

CALIFØRNIA OFFICE OF HISTORIC PRESERVATION By: ance Ĉ.

Out 2013 Date: 2

Name: Carol Roland-Nawi, PhD

Title: State Historic Preservation Officer

CONCURRING PARTI	ES:
FOLSON SOUTH AREA	GROUP Q
By: AMU C	Caup.
Name: Jim Ray	U

Date: 9/30/13

Title: Authorized Representative

CITY OF FOLSOM and 9 1lon By: Name: DAVIDE: MILLEK all DEV Title: FUBLIC WERKS A AR.

Date: 0/1/13

FOLSOM HISTORICAL SOCIETY

Ву:_____

Date:	
1.7 11107	

Name: Patrick Maxfield

Title: President

SHINGLE SPRINGS BAND OF MIWOK INDIANS

Ву:	
Name:	
Title:	

UNITE	D AUBURN INDIAN COMMUNITY	
By:	hund	
Name:	Gene Whitehouse	
Title:	CHAIRMAN	

	1	
	11.	
Date:	10/6/13	

Date:

WILTON	RANCHERI/	Å,
--------	-----------	----

By: ____

Name:

Title:

Date:		
The for the for the former and the f	 	 -

First Amended Programmatic Appendist Felsow Specific Plan Project

September 30, 2013

Appendix A

Area of Potential Effects

 Lever-Annodel Programmate Aprenants Values (postly Plan Report

September 10, 2014

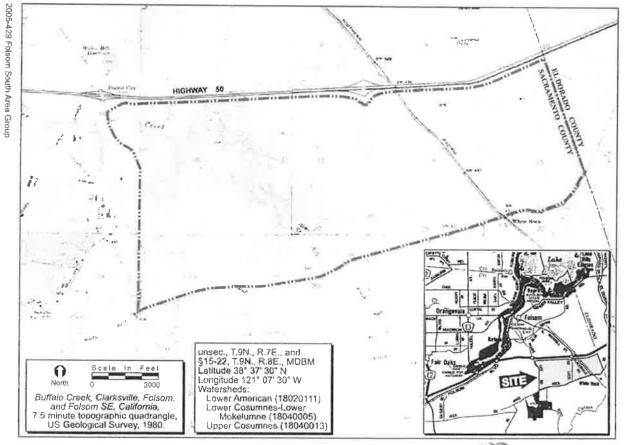


FIGURE 1. Project Site and Vicinity

ECORP Consulting, Inc.

Appendix B

Development Projects (effective	September 2013)
Folsom Heights	
Mangini Ranch	
Mangini Trust	
Arcadian Heights	
Russell Promontory	
Folsom 138	
Carpenter Ranch	
Hillsborough (Folsom 560)	
Prairie City Road Business Park	
Javanifard and Zhargami	
Sacramento Country Day School	
Backbone Infrastructure	

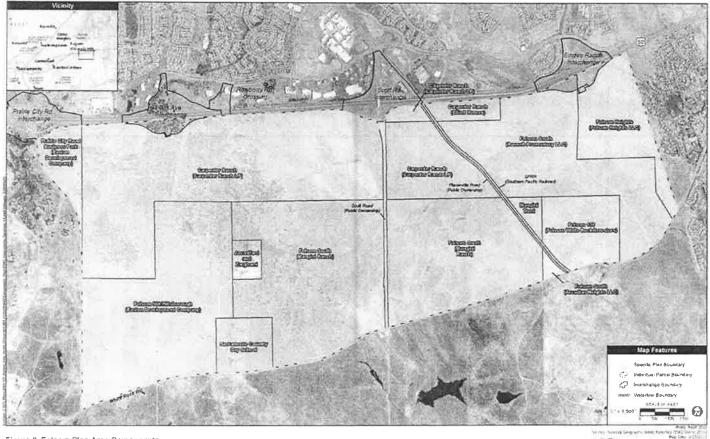


Figure 2. Folsom Plan Area Components 2905-429 Felson Plan Area Specific Plan

ECORP Consulting, Inc.

Appendix C

Preliminary Historic Properties Synthesis / Historic Property Management Plan

Enclosed on CD

From Americal Programmatic Approximate Foreign Specific Plan Prigate

ā.

Systember 30, 2014

<u>Second Annual Report - Reconciliation of Stipulations</u> for Activities Carried Out Under the FAPA Since October 30, 2014

Effective November 5, 2015

Stipulation 1: Professional Qualifications Standards

There has been no change to this status since the First Annual Report was issued on October 30, 2014.

Stipulation 2: Area of Potential Effects and Pre-Project Resolution of Adverse Effects

There has been no change to this status since the First Annual Report was issued on October 30, 2014.

Stipulation 3: Review of PHPS

There has been no change to this status since the First Annual Report was issued on October 30, 2014.

Stipulation 4: Revision of PHPS

There has been no change to this status since the First Annual Report was issued on October 30, 2014.

Stipulation 5: Project-Specific HPTPs

Since the First Annual Report was issued on October 30, 2014, one additional HPTP was developed and circulated to the parties to the FAPA. The HPTP for the Prairie City Road Business Park was circulated on November 26, 2014 for 30 days. Comments from the SHPO led to a revision, which then circulated among the parties to the FAPA for 30 days beginning on August 26, 2015. SHPO issued concurrence on September 23, 2015. No other comments had been received.

Stipulation 6: Technical Reports and HPMP

Since the First Annual Report was issued on October 30, 2014, the following technical reports have been prepared and circulated to the parties to the FAPA according to the attached table:

- Prairie City Road Business Park: Evaluation Report, Finding of Effect, and HPTP
- Hillsborough/SCDS: Finding of Effect
- Folsom Heights: Inventory, Evaluation Plan, Evaluation Report, and Finding of Effect
- Carr Trust: Inventory (courtesy copy, as no Department of the Army (DA) permit is required)
- Backbone: Data Recovery Report
- Folsom 138: Data Recovery Report

The HPMP was revised to reflect the technical studies noted above. The Corps received the revised HPMP on June 2, 2015. The revised HPMP was circulated to the SHPO and consulting parties to the FAPA on November 4, 2015.

Stipulation 7: Annual Reporting

This Annual Report represents the Second Annual Report under the FAPA and is being circulated to the parties to the FAPA. Any comments received will be taken into consideration in accordance with Stipulation 15 of the FAPA.

Stipulation 8: Permissions to Proceed

Since the time of the submission of the First Annual Report on October 30, 2014, the Corps received the following requests for a compliance verification with pre-construction requirements:

- Backbone Infrastructure Permit Area (May 6, 2015): the Corps verified compliance on July 9, 2015 and notified SHPO and the consulting parties to the FAPA, and requested comments by July 27, 2015. The Corps received a response by email from SHPO on August 7, 2015 that there were no comments on the document. The United Auburn Indian Community (UAIC) sent a boilerplate letter on August 24, 2015 to request information on the project and copies of the archaeological reports; however, because the UAIC has already received copies of reports and project information, the Corps did not respond. No other comments were received.
- Water Tank Phase of Russell Ranch Permit Area (September 1, 2015): the Corps verified compliance on September 30, 2015, but did not notify SHPO or the consulting parties to the FAPA because no DA permit is required. Compliance verification was only for the purpose of the National Environmental Policy Act (for the Specific Plan Environmental Impact Statement).
- Folsom 138 Permit Area (March 25, 2015): the Corps verified compliance and notified SHPO and the consulting parties to the FAPA on September 3, 2015. The SHPO notified the Corps by email on September 21, 2015 that it had no comments on the report. On September 28, 2015, SHPO had questions regarding the interpretive panels, which were addressed the same day, and SHPO notified the Corps that it had no further comments. No other comments were received.

The Corps determined that the above project activities may proceed. Compliance with constructionrelated requirements, such as contractor awareness training, will be verified after implementation and notification of compliance will be submitted to the SHPO.

Stipulation 9: Native American Consultation

Since the last Annual Report, and in accordance with the PA and FAPA, the Corps sent copies of the technical studies named under Stipulation 6 to the tribes for 30-day review and comment periods.

Stipulation 10: Modifications and Additions to Off-Site Infrastructure

There has been no change to this status since the First Annual Report was issued on October 30, 2014. As of the date of this Annual Report, no requests to modify the APE to reflect off-site infrastructure have been received by the Corps.

Stipulation 11: Discovery of Unanticipated Historic Properties

There has been no change to this status since the First Annual Report was issued on October 30, 2014. As of the date of this Annual Report, no authorized fill has occurred under the permits issued to date, and no reports of unanticipated discovery have been received by our office.

Stipulation 12: Curation

There has been no change to this status since the First Annual Report was issued on October 30, 2014. However, two sets of artifact collections from the data recovery for the Backbone Infrastructure Permit Area and Folsom 138 Permit Area are being prepared for curation at the David A. Fredrickson Archaeological Collections Facility located at Sonoma State University.

Stipulation 13: Treatment of Human Remains and Associated Objects

There has been no change to this status since the First Annual Report was issued on October 30, 2014. No human remains are known to exist within the APE, and none have been reported to our office. Should there be an unanticipated discovery of human remains or associated objects, they will be handled in accordance with Stipulations 11 and 13.

Stipulation 14: Dispute Resolution

There has been no change to this status since the First Annual Report was issued on October 30, 2014. As of the date of this report, we have not received any objections to the terms of the FAPA from the SHPO. Any future disputes shall be handled in accordance with this Stipulation.

Stipulation 15: Amendments, Noncompliance, and Termination

There has been no change to this status since the First Annual Report was issued on October 30, 2014. As of the date of this report, we have not received any notification from SHPO that the terms of the FAPA cannot be or are not being carried out. If the SHPO believes that the terms of the FAPA cannot be met, then the Corps shall implement the procedures specified in this Stipulation.

Stipulation 16: Duration of the FAPA

There has been no change to this status since the First Annual Report was issued on October 30, 2014. This FAPA will expire on October 3, 2023, or sooner, if the Corps determines, in consultation with SHPO, that all terms of this FAPA have been met or that the Corps has no further involvement in the APE. We will initiate consultation with the SHPO and concurring parties on an amendment to this FAPA, if required, no later than October 3, 2022.

Stipulation 17: Effective Date

The FAPA became effective on October 3, 2013.

Status of Section 106 NHPA Consultation Folsom South of US Highway 50 Specific Plan Project

Effective: 11/4/2015

	. i		inventory			Evaluation Plan		d of melen	Evaluation	Section 1		Finding of Effec	\$		Treatment Plan	6
	SPK #	Circulation Start Date	Circulation End Date	SHPO Concurrence Date	Circulation Start Data	Circulation End Date	SHPO Concurrence Date	Circulation Start Date	Circulation End Date	SHPO Concurrence Data	Circulation Start Date	Circulation End Date	SHPO Concurrence Date	Circulation Start Data	Circulation End Date	SHPO Concurrence Date
Backbone Infrastructure	2007-02159	7-Dec-12	7-Jan-13	no response	10-0+c-12	10-Jan-13	no response ²	16-Jul-13	16-Aug-13	no response ²	16-Jul-13	16-Aug-13	no response ²	6-Sep-13	6-0ct-15	7-Oct-13
Carponter Ranch	2006-00984	7 Dec-12	7 Jan 13	no response ⁴	10 Dec 12	10-Jan-19	no response ⁴	16-/se-13	16-Aug-15	no response ²	10708-13	16 Aug 13	na hoppinge"	6-34p-13	0-Dit 15	7.00.12
Russeil Runch ⁴	2013-00488	7-Dec-12	7.140-13	no response ²	7/25/2013, 9/4/13	8/25/2013, 6/4/13	28 Aug 13	9-Oct-13	9-1109-13	18-Nov-13	18-Nov 13	18 Jan-14	20 Dec-13	30-Jan-14	1-Mar 14	26 Feb 24
Mangini Ranch ¹	2013-00466	7-Dec-12	7slan-33	no response ³	10-Dec-12	10-Jan-13	no response ²	16-04-18	15-Aug-13	no responsa ¹	4-Sep-11	15-Aug-13	uo tasbolos,	6-540-13-	6-08-13	7-04-13
Foltom 138	2008-00326	18-Dec-13	18-Jan-14	@Jan-14	none required	none required	none required	18-Dec-13	18-Jan-14	8-Jan-14	3-Mar-14	3-Apr-14	21-Apr-14	7/21/2014 and 9/29/2014	8/21/2014 and 10/29/2014	30-Sep-14
Arcadian Heighta ¹	2013-00485	7-5+0-32	7-Jan-15	no response ³	none required	hone required	norve required	7/16/2013, 9/4/13	8/16/2013, 10/4/13	1-049-13	28-Feb-14	28-Mar-14	22-May-14	23-May-14	23-Jun-24	50-Jun-14
Prairie City Road Butiness Park	2005 00538	7 Aug 14	7-Nov-14	29-0ct-14	none required	none required	none required	7-Aug-14	7 Nov 14	29-Oct-14	7 Aug 14	7-Nov-14	29-Oct-14	11/26/2014; B/26/2015	12/31/2014; 9/24/2015	23-Sep-15
Hillsborough	2006-00563	15 Aug 14	15-54p-14	19-5ep-34	none required	noce required	nonir required	15-Aog-14	15-Sep-14	19-1ep-14				Constant of		5
scos	2003-00712	23-Apr-14	23-May-14	no response ³	5-Mar-14	3-Apt-14	4/21/2034 and 6/30/2034	1 Jul 14	1 Aug 14	3-Aug-14	21-Nov-14	23-Oec-14	24-Des-14	ornding:		
Folsom Heights	2008-00331	14-lan-15	14 feb-15	13-feb-15	14-Jan-15	14 feb 15	33.7eb-15	3/2/2015, 8/20/15	4/2/2015, 9/21/15	23-Sep-15	23-Sep-15	23-Oct-15	pending			
Javanifard & Zarghami	2007-01072											us h				
Carr Trust ¹	01d F5 2006- 00035	7-Dec-12	7-Jan-13	nja	n/a	n/a	nto	n/a	n/a	n/a	n/a	n/a	n/a	nfa	n/ə	n/a

1: formerly part of Folsom South 2: Corps proceeded after prescribed comment period currently past end of comment; period with no response pending response or circulation

Page 1 of 1

Fohom South Sec. 105 Tracker 11/4/2015



DEPARTMENT OF THE ARMY U.S. ARMY ENGINEER DISTRICT, SACRAMENTO CORPS OF ENGINEERS 1325 J STREET SACRAMENTO CA 95814-2922

REPLY TO ATTENTION OF

November 4, 2015

Regulatory Division (SPK-2007-02159)

Ms. Julianne Polanco State Historic Preservation Officer California Office of Historic Preservation 1725 23rd Street, Suite 100 Sacramento, California 95816

Dear Ms. Polanco:

This letter concerns the submittal of the revised Historic Properties Management Plan in accordance with the *First Amended Programmatic Agreement Between the U.S. Army Corps of Engineers and the California Office of Historic Preservation Regarding the Folsom Plan Area Specific Plan, Sacramento County, California* (FAPA). In accordance with the 36 CFR 800.4 (b)(2) and 36 CFR 800.14, the U.S. Army Corps of Engineers and the California State Historic Preservation Officer executed a Programmatic Agreement (PA) on July 6, 2011, and the FAPA on October 3, 2013, to meet the requirements of Section 106 of the National Historic Preservation Act for the proposed Folsom South of U.S. Highway 50 Specific Plan (Specific Plan).

In accordance with Stipulations 6.B and 6.C of the FAPA, we are providing you with a copy of the June 2015 Folsom South of U.S. Highway 50 Specific Plan Project Historic Properties Management Plan, Sacramento County, California (revised HPMP), prepared by ECORP Consulting, Inc. The revised HPMP is being provided without one attachment: Volume II: Confidential Technical Reports and Site Records. The reports and records have been previously provided during consultation for the respective individual projects within the Folsom Plan Area Specific Plan. We request your review and comment on the revised HPMP within thirty (30) days. In accordance with Stipulations 6.C and 9 of the FAPA, by copy of this letter, we are also providing a copy of the revised HPMP to the concurring and consulting parties to the FAPA, including the Tribes and historical society. We also request these parties' review and comments on the revised HPMP within thirty (30) days.

Please refer to identification number SPK-2007-02159 in any correspondence concerning this project. If you have any questions, please contact Ms. Erin Hess at our Regulatory Division, U.S. Army Corps of Engineers, Sacramento District, 1325 J Street, Room 1350, Sacramento, California, 95814-2922, by email at *Erin.E.Hess@usace.army.mil*, or telephone at 916-557-6740.

Sincerely,

Lisa M. Gibson Regulatory Permit Specialist Regulatory Division

Enclosure

CC:

- Mr. David Miller, City of Folsom, 50 Natoma Street, Folsom, CA 95630
- Mr. Anthony Ikeda Kolar, Folsom Historical Society, 823 Sutter Street, Folsom, CA 95630
- Mr. Daniel Fonseca, Shingle Springs Band of Miwok Indians, Post Office Box 1340, Shingle Springs, CA 95682
- Mr. Jason Camp, United Auburn Indian Community, 10720 Indian Hill Road, Auburn, CA 95603
- Mr. Steven Hutchason, Wilton Rancheria, 9728 Kent Street, Elk Grove, CA 95624
- Mr. Jim Ray, MacKay & Somps Engineers, 1552 Eureka Road, Suite 100, Roseville, CA 95661

cc: (w/o encl)

Ms. Lisa Westwood, ECORP Consulting, Iwestwood@ecorpconsulting.com



DEPARTMENT OF THE ARMY U.S. ARMY ENGINEER DISTRICT, SACRAMENTO CORPS OF ENGINEERS 1325 J STREET

SACRAMENTO CA 95814-2922

REPLY TO ATTENTION OF

March 30, 2015

Regulatory Division (SPK-2007-02159)

Carol Roland-Nawi, PhD State Historic Preservation Officer California Office of Historic Preservation 1725 23rd Street, Suite 100 Sacramento, CA 95816

Dear Dr. Roland-Nawi:

This letter concerns the submittal of the Data Recovery Report for the Backbone Infrastructure Project (Project). Your reference number is COE090818A. In accordance with the 36 CFR 800.4 (b)(2) and 36 CFR 800.14, the U.S. Army Corps of Engineers and the California State Historic Preservation Officer executed a Programmatic Agreement (PA) on July 6, 2011, and a First Amended Programmatic Agreement (FAPA) on October 3, 2013, to meet the requirements of Section 106 of the National Historic Preservation Act for the proposed Folsom South of U.S. Highway 50 Specific Plan (Specific Plan). Sections H and I of Stipulation 3 of the PA and Stipulation 5 of the FAPA require that each individual project, including the Project, must comply with specific terms that include, but are not limited to, evaluation of significance, determination of effect, and the resolution of adverse effects to Historic Properties.

In a letter dated October 7, 2013, you concurred the proposed August 30, 2013, *Historic Property Treatment Plan for the Backbone Infrastructure Permit Area, Folsom South of U.S. Highway 50 Specific Plan Project, Sacramento County, California* (HPTP), prepared by ECORP Consulting, will adequately address adverse effects to historic properties within the Project APE. In accordance with Section 4.2 of the HPTP, ECORP Consulting has prepared the enclosed February 2015 Data Recovery Report for Archaeological Sites in the Backbone Infrastructure Area of Potential Effects, Folsom *South of U.S. Highway 50 Specific Plan Project, Sacramento County, California* (Enclosure 1). The results of the data recovery will be incorporated into the cultural context for the Historic Properties Management Plan (HPMP) and the data recovery report will be attached to the HPMP as an appendix in accordance with Stipulation 6.B of the FAPA.

We request your review and comment on the enclosed data recovery report. We are also providing a copy of the report by way of this letter to the concurring parties to the PA and FAPA, including the tribes, historical society, and applicants, for review and comment. Please provide any comments on the report by May 1, 2015.

Please refer to identification number SPK-2007-02159 in any correspondence concerning this Project. If you have any questions, please contact Ms. Erin Hess, at our Regulatory Division, Sacramento District, U.S. Army Corps of Engineers, 1325 J Street, Room 1350, Sacramento, California, 95814-2922, <u>erin.e.hess@usace.army.mil</u>, or telephone (916) 557-6740. You may also use our website: <u>www.spk.usace.army.mil/regulatory.html</u>.

Sincerely

Lisa Gibson Regulatory Permit Specialist Regulatory Division

Enclosure

CC:

- Mr. David Miller, City of Folsom, 50 Natoma Street, Folsom, CA 95630
- Ms. Mary Mast, Folsom Historical Society, 823 Sutter Street, Folsom, CA 95630-2440
- Mr. Daniel Fonseca, Shingle Springs Band of Miwok Indians, Post Office Box 1340, Single Springs, CA 95682
- Mr. Jason Camp, Tribal Historic Preservation Officer, United Auburn Indian Community, 10720 Indian Hill Road, Auburn, CA 95603
- Mr. Steven Hutchason, Wilton Rancheria, 9728 Kent Street, Elk Grove, CA 95624
- Mr. Jim Ray, MacKay & Somps Engineers, 1552 Eureka Road, Suite 100, Roseville, CA 95661

cc: (w/o encl)

Ms. Lisa Westwood, ECORP Consulting, www.westwood@ecorpconsulting.com



DEPARTMENT OF THE ARMY

U.S. ARMY ENGINEER DISTRICT, SACRAMENTO CORPS OF ENGINEERS 1325 J STREET SACRAMENTO CA 95814-2922

August 26, 2015

Regulatory Division (SPK-2007-02159, SPK-2006-00984, SPK-2013-00486, SPK-2013-00485, and SPK-2013-00488)

Ms. Christy Avery Cultural Resources National Park Service 909 1st Ave, 5th Floor Seattle, WA 98104

Dear Ms. Avery:

We are continuing consultation regarding the proposed Folsom South of U.S. Highway 50 Specific Plan (Specific Plan) and the Keefe-McDerby Mine Ditch. On July 6, 2011, the U.S. Army Corps of Engineers, Sacramento District and the California State Historic Preservation Officer executed a Programmatic Agreement (PA) and executed a First Amended Programmatic Agreement (FAPA) on October 3, 2013, to meet the requirements of Section 106 of the National Historic Preservation Act for the Specific Plan. The Specific Plan is composed of multiple project proponents and developers and covers approximately 3,510 acres. The Specific Plan area is located south of Highway 50, east of Prairie City Road, north of White Rock Road, and west of the El Dorado County line in portions of Sections 24, 25, 26, 27, 30, 31, 34, 35, and 36 of Township 12 North, Range 7 East, Mount Diablo Meridian, in the City of Folsom, Sacramento County, California.

In accordance with the FAPA, on September 10, 2014, we requested your determination of the appropriate level of HAER documentation for the Keefe-McDerby Mine Ditch. In a letter dated December 15, 2014, Dr. Elaine Jackson-Retondo of the National Park Service (NPS), Pacific West Region, issued a stipulation letter for the Historic American Engineering Record Documentation (HAER) documentation, which provided details and guidance for the written historical and descriptive data and photographs to be included and the organization of documentation that is required. The stipulation letter further required the Corps to provide a draft copy of the HAER documentation, including photocopies of the large format photographs, to the NPS for review. On March 3, 2015, we provided you with the draft HAER documentation for the Keefe-McDerby Mine Ditch for your review and comment. In a letter dated March 30, 2015, you provided comments regarding the draft HAER documentation. The draft HAER documentation was revised accordingly.

Please find enclosed the final HAER documentation for the Keefe-McDerby Mine Ditch, including two archival copies (one for the Library of Congress and one for the State Historic Preservation Office) and one Xerox copy. Please refer to identification numbers SPK-2007-02159, SPK-2006-00984, SPK-2013-00486, SPK-2013-00485, and SPK-2013-00488 in any correspondence concerning the Keefe-McDerby Mine Ditch. If you have any questions, please contact Ms. Erin Hess at our Regulatory Division, Sacramento District, U.S. Army Corps of Engineers, 1325 J Street, Room 1350, Sacramento, California, 95814-2922, <u>erin.e.hess@usace.army.mil</u>, or telephone (916) 557-6740.

Sincerely,

Nioamalon

Lisa M. Gibson Regulatory Permit Specialist Regulatory Division

Enclosures:

- (2) Final Archival HAER for Keefe-McDerby Ditch
- (1) Final Xerox HAER for Keefe-McDerby Ditch

cc (w/o encl):

Ms. Lisa Westwood, ECORP Consulting, Inc., Iwestwood@ecorpconsulting.com



United States Department of the Interior

NATIONAL PARK SERVICE Pacific West Region 333 Bush Street, Suite 500 San Francisco, CA 94104-2828



H38 (PWRO-CR)

October 20, 2015

Lisa M. Gibson Department of the Army U.S. Army Engineer District, Sacramento Corps of Engineers 1325 J Street Sacramento, CA 95814-2922

2019

Re: Final Historic American Engineering Record documentation for CA-144-B and CA-195

Dear Ms. Gibson,

The National Park Service acknowledges the receipt of and accepts the Historic American Engineering Record (HAER) documentation for the Rhoades' Branch Ditch, CA-144-B, and Keefe McDerby Mine Ditch, CA-195. The completed documentation will be transmitted to the Prints and Photographs Division of the Library of Congress. The records are in the public domain and will be accessible through the library. We will also transmit a copy of each report to the California State Historic Preservation Officer.

Sincerely,

att aven for

Elaine Jackson-Retondo, Ph.D. History Program Manager Pacific West Regional Office





DEPARTMENT OF THE ARMY U.S. ARMY ENGINEER DISTRICT, SACRAMENTO CORPS OF ENGINEERS 1325 J STREET SACRAMENTO CA 95814-2922 November 5, 2015

REPLY TO ATTENTION OF

Regulatory Division (SPK-2007-02159)

Ms. Julianne Polanco State Historic Preservation Officer California Office of Historic Preservation 1725 23rd Street, Suite 100 Sacramento, California 95816

Dear Ms. Polanco:

This letter concerns the submittal of an Annual Report of activities carried out in accordance with the First Amended Programmatic Agreement Between the U.S. Army Corps of Engineers and the California Office of Historic Preservation Regarding the Folsom Plan Area Specific Plan, Sacramento County, California (FAPA). In accordance with the 36 CFR 800.4 (b)(2) and 36 CFR 800.14, the U.S. Army Corps of Engineers and the California State Historic Preservation Officer executed a Programmatic Agreement (PA) on July 6, 2011, and the FAPA on October 3, 2013, to meet the requirements of Section 106 of the National Historic Preservation Act for the proposed Folsom South of U.S. Highway 50 Specific Plan (Specific Plan).

In accordance with Stipulation 7 of the FAPA, we are providing you with an Annual Report regarding activities carried out pursuant to the FAPA. The Annual Report is to present a summary of actions, all findings and determinations, accomplishments, public objections, and inadvertent effects for individual projects within the Specific Plan area. The Annual Report is required to be submitted within 45 days of the anniversary date of the FAPA, which is on or before November 17, 2015. A copy of the FAPA was provided with the 2014 Annual Report. A reconciliation of the terms of the FAPA, by stipulation, is provided in Enclosure 1. A summary table of the circulation of all technical studies prepared under the PA or FAPA is provided in Enclosure 2.

By copy of this letter, we are also providing a copy of the Annual Report to the concurring and consulting parties to the FAPA, including the Tribes, historical society, and applicant for their review to determine the effectiveness of the FAPA as an alternative to the standard Section 106 consultation procedures. Please refer to identification number SPK-2007-02159 in any correspondence concerning this project. If you have any questions, please contact Ms. Erin Hess at our Regulatory Division, U.S. Army Corps of Engineers, Sacramento District, 1325 J Street, Room 1350, Sacramento, California, 95814-2922, by email at *Erin.E.Hess@usace.army.mil*, or telephone at 916-557-6740.

Sincerely,

Nio MCdom

Lisa M. Gibson Regulatory Permit Specialist Regulatory Division

Enclosures

CC:

- Mr. David Miller, City of Folsom, 50 Natoma Street, Folsom, CA 95630
- Mr. Anthony Ikeda Kolar, Folsom Historical Society, 823 Sutter Street, Folsom, CA 95630
- Mr. Daniel Fonseca, Shingle Springs Band of Miwok Indians, Post Office Box 1340, Shingle Springs, CA 95682
- Mr. Jason Camp, United Auburn Indian Community, 10720 Indian Hill Road, Auburn, CA 95603
- Mr. Steven Hutchason, Wilton Rancheria, 9728 Kent Street, Elk Grove, CA 95624
- Mr. Jim Ray, MacKay & Somps Engineers, 1552 Eureka Road, Suite 100, Roseville, CA 95661

cc: (w/o encls)

Ms. Lisa Westwood, ECORP Consulting, Iwestwood@ecorpconsulting.com

FIRST AMENDED

PROGRAMMATIC AGREEMENT BETWEEN THE U.S. ARMY CORPS OF ENGINEERS AND THE CALIFORNIA OFFICE OF HISTORIC PRESERVATION REGARDING THE FOLSOM PLAN AREA SPECIFIC PLAN, SACRAMENTO COUNTY, CALIFORNIA

WHEREAS, this First Amended Programmatic Agreement (FAPA) fully supersedes all provisions of the "Programmatic Agreement Between the U.S. Army Corps of Engineers (Corps) and the California State Historic Preservation Officer (SHPO) regarding the Folsom Plan Area Specific Plan, Sacramento County, California." executed on July 13, 2011; and

WHEREAS, the Sacramento District of the Corps, under the authority of Section 404 of the Clean Water Act (33 U.S.C. § 1344) may issue permits ("Section 404 Permits") (the Undertakings), for projects within the proposed Folsom Plan Area Specific Plan ("Specific Plan Area") in Sacramento County, California; and

WHEREAS, multiple project proponents and local agencies ("Applicants or Permittees") have submitted or will submit applications to the Corps for a Section 404 Permit for their respective individual projects (Project[s]) within the Specific Plan Area and serve as Concurring parties to this FAPA; and

WHEREAS, it is the intent of the Corps, the SHPO and the Applicants to provide for the uniform treatment of, and to address the cumulative effects to, Historic Properties through the implementation of this amendment; and

WHEREAS, the Folsom Historical Society, Shingle Springs Band of Miwok Indians, The Wilton Rancheria, and the United Auburn Indian Community have been contacted and afforded the opportunity to participate in the Section 106 process and this FAPA; and

WHEREAS, the Advisory Council on Historic Preservation (ACHP) was afforded an opportunity to comment or participate in the development of the PA and declined in a letter dated December 2, 2010; and

WHEREAS, in accordance with Stipulation 16 of the original PA, the PA is hereby amended by the Signatorics without further consultation with the ACHP; and

WHEREAS, the individual Applicants will proceed with Project-specific development independently of one another with a potential build-out of 20 years within the Specific Plan Area; and

WHEREAS, the Corps has determined that the Projects within the Specific Plan Area may have an effect on Historic Properties that are either included in, or are eligible for inclusion in the National Register of Historic Places (NRHP) and has consulted with the SHPO, pursuant to Section 106 of the National Historic Preservation Act of 1966, as amended (NHPA) and its implementing regulations codified in 36 CFR Part 800 (August 2004); and

WHEREAS, the Historic Properties include, but are not limited to, several historic districts that span multiple Projects within the Specific Plan Area and are considered regional in scope; and

WHEREAS, the remaining identification, evaluation, determination of effect, and resolution of adverse effects will be carried out separately by each Applicant under the authority of the Corps, which will continue as lead federal agency for each consultation phase, and additional Historic Properties may be identified during the process; and

WHEREAS, this agreement addresses all phases and segments of the Specific Plan Area project, including off-site infrastructure; and

COUR Assemblie Programmatice Accounted (Volume Assessive Plan Preduct

10 early 62 April

WHEREAS, the signatories of this FAPA commit to a cooperative relationship and timely review of documentation generated under this FAPA; and

WHEREAS, the definitions set forth in 36 CFR 800.16 are incorporated herein by reference and apply throughout this FAPA; and

WHEREAS, the definitions for signatory parties set forth in 36 CFR 800.6(c)(1), and the definitions for concurring parties set forth in 36 CFR 800.6(c)(3) are incorporated herein by reference and apply throughout this FAPA; and

WHEREAS, pursuant to Section 404 of the Clean Water Act, the Corps is responsible for the implementation of the stipulations included herein, and as signatories to this FAPA the Corps and SHPO have the authority to enforce, amend, and terminate this FAPA; and

WHEREAS, this FAPA fulfills Mitigation Measure 3A.5-1 of the Environmental Impact Statement prepared for the entire Specific Plan Area for which a Record of Decision was issued on 11 August 2011, for compliance with the National Environmental Policy Act and will be included as a condition of any Section 404 Permits issued by the Corps in the Specific Plan Area; and

WHEREAS, this FAPA and its subsequent Historic Property Treatment Plan and property-specific Treatment Plans, provide for the means by which resolution of adverse effect to Historic Properties will occur;

NOW, THEREFORE, the Corps and the SHPO agree that the proposed Undertakings shall be implemented in accordance with the following stipulations in order to take into account the effects of the Undertakings on Historic Properties and to satisfy the Corps' Section 106 responsibilities for all individual aspects of the Undertakings.

STIPULATIONS

The Corps shall ensure that the following measures are carried out.

Stipulation 1 Professional Qualifications Standards

The Corps shall ensure that historic, architectural, and archaeological work conducted pursuant to this FAPA is carried out by, or under the direct supervision of a person or persons meeting qualifications set forth in the Secretary of the Interior's Professional Qualification Standards in accordance with 36 CFR Part 61.

Stipulation 2

Specific Plan Area of Potential Effects and Pre-Project Resolution of Adverse Effects (Cultural Context)

A. The Corps has determined and documented the Specific Plan Area of Potential Effects (APE) for the Undertakings in consultation with SHPO. SHPO concurred in a letter dated October 19, 2009. The APE is located on the Folsom, Buffalo Creek, Clarksville, and Folsom S.E. 7.5 Minute U.S.G.S. topographic quadrangle maps in T. 9 N., R. 8 E. The APE is bounded by Highway 50 to the north, Prairie City Road to the west, the Sacramento and El Dorado County line to the east, and White Rock Road to the south. In addition, the off-site water transfer alignments, off-site roads, two new interchanges, two interchange improvements, and construction of one new overcrossing along Highway 50 between the current Prairie City Road Interchange and the El Dorado and Sacramento County line are included in the APE (Appendix A). The Specific Plan Area, for which a general Section 404 Permit application (USACE ID# 2007-02159) has been filed, is comprised of several development projects for which specific Section 404 Permit applications have been submitted, or will be submitted, to the Corps. The development projects (Projects) are currently designated in Appendix B to this FAPA. As applicants are added or removed from the Specific Plan, the table in Appendix B with be modified, without having to amend the FAPA, and signatories to this PA shall be notified in writing accordingly, and new additions shall be offered an opportunity to be Concurring parties on this PA.

- B. The Specific Plan's APE includes all areas where effects could occur from construction of the Projects listed in Appendix B. Future project design changes may require redefining the APE and the development projects within it. Each Section 404 Permit application shall have its own Project-specific APE designated by the Corps and approved by SHPO. If some of the Projects are merged or segregated, a Project will be defined as the area to which a specific Section 404 Permit application applies. The Corps shall consult with SHPO in a timely manner to amend the boundaries of the APE. Amendment of the APE, by agreement of the signatories, shall not require amendment of this FAPA. Project-specific APEs shall not extend beyond the Section 404 permit area as designated by the Corps.
- C. Because each Project will require an individual Section 404 permit application and the Projects will be independent of one another, the Corps has determined that the resolution of adverse effects to Historic Properties that span more than one individual 404 permit application must be completed before the Corps makes a decision on any affected Section 404 permit applications. Therefore, the Corps will ensure that adverse effects are resolved prior to the issuance of separate Section 404 permits for each Applicant.
- D. Using the previous research conducted on historic districts to date, and where said previous research is deemed adequate by the Corps, the evaluation of significance, a portion of the resolution of adverse effect (the archival research and documentation), and the development of a Work Plan for the remaining identification and evaluation shall be carried out in advance of any Section 404 permit approval. The work will be conducted at a level (determined adequate by the Corps and SHPO) that will allow the remaining resolution of adverse effects to be carried out on a Project-specific basis by individual applicants independently of one another.
- E. The Preliminary Historic Properties Synthesis (HPS) resulting from this work shall include the following components:
 - 1. National Register evaluation of significance for the Rhodes' Diggings Mining District;
 - restatement of the previous Determination of Eligibility of the Alder Creek Corridor Mining District, and a review of other districts previously documented within the Specific Plan Area APE;
 - historic context statement for the Specific Plan Area, based on research conducted to date, supplemented with additional research, if necessary;
 - 4. delineation of the boundaries of historic districts, sites, and features based on research conducted to-date, supplemented with additional research, if necessary;
 - 5. results of previously conducted archival research for the historic mining districts;
 - 6. research design and work plan to guide development of property-specific HPTPs; and
 - 7. Professional standards and guidelines for all work carried out under the FAPA.

This Preliminary HPS will not include any analysis relative to the larger "paper districts" known as the Folsom Mining District and American River Placer Mining District.

- F. This Preliminary HPS shall also serve as a mitigation document for the Specific Plan Area (see Stipulation 6).
- G. At its discretion, or when required by Stipulation 5, the Corps shall consult with SHPO and/or the ACHP pursuant to 36 CFR Part 800 for any individual action covered by this FAPA.

Stipulation 3 Review of Preliminary Historic Properties Synthesis

- A. The Corps shall ensure that the draft Preliminary HPS is submitted to the SHPO for review and comment. SHPO shall have 30 calendar days after receipt of the draft Preliminary HPS to comment to the Corps. The Corps shall ensure that any comments received during this time period are taken into account and incorporated into the final HPS.
- B. The Corps, in recognizing the unique legal and political relationship between the United States and with Indian tribal governments, shall also afford the Native Americans an opportunity to review the draft Preliminory IIPS in accordance with Stipulation 9. The Corps shall also make a reasonable and good-faith effort to afford other

concurring parties (such as applicants or historical societies) an opportunity to review the draft Preliminary HPS. Concurring parties shall have 30 calendar days after receipt of the draft Preliminary HPS to comment to the Corps. The Corps shall consider comments received during this time period and incorporate such comments into the draft Preliminary HPS to the extent practicable; however, the Corps is not required to revise the Preliminary HPS in response to any comments received.

- C. The Corps shall make every effort to resolve disputes that may arise from conflicting comments by SHPO, or concurring parties via telephone conversations or other informal means of communication. In the event that disputes are not easily remedied, the Corps shall resolve them in accordance with Stipulation 14. Failure by SHPO or any of the concurring parties to comment within the 30 calendar day time period shall not preclude the Corps from allowing the Preliminary HPS to be finalized.
- D. If the Preliminary HPS is revised in response to comments, the Corps shall provide the revised Preliminary HPS to SHPO and the concurring parties for review. SHPO and the concurring parties shall provide any comments on the revised Preliminary HPS to the Corps within 30 calendar days. If no comments are provided within 30 calendar days, the Corps may proceed.
- E. Once the signatories determine that the Preliminary HPS is adequate, the Corps shall authorize the Applicant(s) to proceed with the Work Plan contained within the Preliminary HPS before issuing any Section 404 Permits. Within 30 days of approving the final Preliminary HPS, the Corps shall provide a copy of the final document to SHPO and the concurring parties.

Stipulation 4 Revision of the Preliminary HPS

In conjunction with the execution of this FAPA, the Corps shall ensure that the Preliminary HPS (previously prepared under the original PA) and in accordance with Stipulations 2 and 3 is revised and renamed "Historic Property Management Plan (HPMP)" (Appendix C). The revision shall include the addition of a section on the framework and guidelines for addressing: 1) the remaining identification and evaluations of historic properties under this FAPA; 2) subsequent and related consultation and review processes; and 3) preparation of the determinations of effect and HPTPs. These additions were as previously agreed upon as part of the originally executed PA. The HPMP will also accommodate future attachments that include property-specific HPTPs and resulting technical studies. Revisions to the Preliminary HPS (HPMP) shall not require a modification or amendment to this FAPA.

Stipulation 5

Development and Review of Project-Specific Historic Property Treatment Plans

- A. The Corps shall apply the Criteria of Adverse Effect pursuant to 36 CFR 800.5(a) (1) to all Historie Properties within the APE that will be affected by the Project. Findings of effect (FoE) shall be made in consultation with the SHPO, affected Native American Tribes and other interested parties, subject to Stipulation 6D. Separate FoEs shall be produced for each development project listed in Attachment B.
- B. The Corps shall submit the FoE to the SHPO, affected Native American Tribes, and other interested parties for review and comment, subject to Stipulation 6D. SHPO shall have 30 calendar days after receipt of the FoE to provide comments to the Corps. The Corps shall ensure that any comments received during this time period are taken into account and incorporated into the final FoE. If SHPO fails to respond within 30 days, the Corps mayproceed.
- C. As directed by the HPMP, the Corps shall develop a property-specific HPTP for each individual APE, which provides the site-by-site actions required to resolve adverse effects to individual Historic Properties. The HPTPs shall be appended to the HPMP.
- D. The Corps shall submit each HPTP to the SHPO, affected Native American Tribes, and other interested parties, subject to Stipulation 6D, for review and comment. SHPO shall have 30 calendar days after receipt of the HPTP to provide comments to the Corps. The Corps shall ensure that any comments received during this time period are taken into account and incorporated into the final HPTP. If SHPO fails to respond within 30 days, the Corps may proceed.

 S. Strackit Population Agreement Polymer Deally Principality

- E. If the HPTPs are revised as a result of comments, the Corps shall afford the SHPO and appropriate concurring parties 30 calendar days to review and comment on the revised documents. If no comments are received within 30 calendar days, The Corps may finalize the HPTP.
- F. Once the Signatories determine that an HPTP is adequate, the Corps shall issue authorization to proceed with the implementation of the HPTP. Project-specific Memoranda of Agreement are not required.
- G. If a specific development project includes a portion of an eligible historic district, the SHPO will not approve the HPTP for that development project until all HPTPs of other development projects containing a portion of said district have been approved unless Stipulation 2 has been satisfied.
- H. The Corps shall ensure that any comments received during this time period are taken into account and, where feasible, incorporated into the final documents. The Corps shall make every effort to resolve disputes that may arise from conflicting comments by the signatories or concurring parties via telephone conversations or other informal means of communication. In the event that disputes are not easily remedied, the Corps shall resolve them in accordance with Stipulation 14.
- 1. Final drafts of the HPTPs will be provided to SHPO, the ACHP, affected Native American tribes, and other interested parties, subject to Stipulation 6D.

Stipulation 6

Technical Reports and Historic Properties Management Plan

- A. The results of the implementation of the HPTPs shall be documented in a comprehensive confidential technical report(s) that follow the guidelines of the Secretary of the Interior and the California Office of Historic Preservation.
- B. As Project-specific surveys, evaluation, and data recovery studies are carried out for individual Projects, results that pertain to the historical period will be incorporated into the cultural context in the HPMP with technical reports attached as appendices in sequence. Studies that focus solely on resources from the prehistoric period will be reported separately, via project-specific technical reports. Information generated during the early planning process and as presented in the HPMP will be modified as more data are generated during mitigation. The HPMP will be a dynamic document which may require revisions throughout the course of the build-out of the Specific Plan. Revisions to the HPMP will not require amending the FAPA.
- C. The Corps shall ensure that the revised HPMP is submitted to the SHPO and appropriate concurring parties for review and comment, subject to Stipulation 6D. Reviewers shall have 30 calendar days after receipt of the draft reports to provide comment to the Corps. Review by Native American tribes or individuals shall be in accordance with Stipulation 9. The SHPO will have five additional days to consider the comments of other parties to the consultation and review. The Corps shall ensure that any comments received during this time period are taken into account and, where feasible, incorporated into the final reports.
- D₁ Dissemination of technical documentation shall not conflict with Section 304 of the National Historic Preservation Act, with respect to confidentiality of data.

Stipulation 7 Annual Reporting

USACE shall prepare and circulate among the signatory and concarring parties to this Agreement an Annual Report documenting the activities carried out pursuant to this Agreement. USACE shall submit the Annual Report to the Agreement signatory and concurring parties within forty-five (45) days of the anniversary of this Agreement's execution. The Annual Report is to present a summary of actions taken under the Agreement, all findings and determinations, accomplishments, public objections, and madvertent effects. The Agreement signatory and concurring parties will review the Annual Report to determine the effectiveness of the Agreement as an alternative to the standard Section 106 consultation procedures under 36 CFR Part 800. Annual reporting will be in effect untit the PA has been terminated.

Stipulation 8 Permissions to Proceed With Construction

- A. The Applicants shall be allowed to proceed with construction following compliance with all other pertinent requirements of the permit conditions and under any of the following terms.
 - 1. the Corps and SHPO have determined that there are no cultural resources within the APE for a particular construction segment; and
 - 2. the Corps and SHPO have determined that there are no Historic Properties within the APE for a particular construction segment; or
 - the Corps, after consultation with the SHPO and interested persons, has implemented an adequate HPTP for the construction segment, and
 - (a) the fieldwork phase of the HPTP has been completed; and
 - (b) the Corps has accepted a summary of the fieldwork performed and a reporting schedule for that work.
- B. If any development project includes a portion of a National Register-eligible district that will be adversely affected, then construction will not proceed until Stipulation 2 has been satisfied.

Stipulation 9

Project-Specific Public and Native American Involvement

- A. In consultation with potentially interested Native American tribes, the Corps will identify Historic Properties of traditional religious and cultural importance.
- B. The Corps shall seek comments from all potentially interested Native American tribes in light of the guidance provided in National Register Bulletin 38 in making determinations of eligibility for any Traditional Cultural Properties as these are defined in Bulletin 38. Those Native American tribes or individuals need not be concurring parties to this FAPA. All reviewers shall have not less than 30 calendar days after receipt to provide comments to the Corps. The Corps shall ensure that any comments received during this time period are taken into account and, where feasible, incorporated into the final survey and evaluation reports.
- C. Pursuant to 36 CFR 800.6(c)(2)-(3), the Corps shall consider requests by others to become concurring parties to this FAPA.
- D. The interested public, in addition to Native American tribes, will be invited to provide input on the identification, evaluation, and proposed treatment of Historic Properties. Depending on the specific nature of the Undertaking, this will be done through letters of notification, public meetings, and site visits.
- E. The Corps The Corps, in recognizing the unique legal and political relationship between the United States and with Indian tribal governments, shall afford the Native Americans an opportunity to participate in the development and implementation of the terms of this FAPA, including inventory reports, evaluation plans and reports, and during the resolution of adverse effect for those resources within each APE that are either exclusively or partially affiliated with prehistoric or ethnographic resources. Reviewers shall respond in a timely manner and no later than 30 calendar days from the receipt of the document. Failure by any reviewer to comment within this time period shall not preclude the Corps from proceeding or allowing draft reports to be finalized. The Corps shall ensure that all Native American reviewers shall expeditiously receive copies of all final survey and evaluation reports.

Stipulation 10 Modifications and Additions to Off-Site Infrastructure

Upon the addition or modification of the Specific Plan Area or related "off-site" infrastructure elements, the Corps and SHPO shall consult on the need to modify the APE for the Specific Plan Area. If the elements are found to be part of the APE and not under a separate Undertaking, then they shall be subject to the provisions of this FAPA. If off-site infrastructure elements are found not to be part of the APE, then the additions will be subject to 36 CFR Part 800.

Stipulation 11 Discovery of Unanticipated Historic Properties

If potentially National Register-eligible resources are discovered or inadvertently affected during construction, ground disturbing activities will cease until the provisions of 36 CFR 800.13(a) are met. The Corps will submit written notification describing the circumstances of the discovery to the SHPO within two working days (e.g., letter or email notification). The Corps will provide the SHPO, the ACHP, affected Native American Tribes, and interested parties an opportunity to review and comment on proposed treatment. The SHPO has two working days to respond by facsimile machine, telephone, and/or email following initial contact by the Corps.

Stipulation 12 Curation

The Corps will ensure that all cultural materials and associated records resulting from identification, evaluation, and treatment efforts conducted under this FAPA shall be properly maintained until analyses specified in the HPTP are complete. Should the Applicants agree to curate the cultural materials and associated records after all analysis is completed, they shall be curated in conformance with 36 CFR 79.

Stipulation 13 Treatment of Human Remains and Associated Objects

The Corps will ensure that Native American human remains, grave goods, items of cultural patrimony, and sacred objects encountered during the Undertaking are treated in accordance with the requirements of Section 7050.5 of the California State Health and Safety Code, Section 5097.98 of the California Public Resources Code, and Assembly Bill 2641.

Stipulation 14 Dispute Resolution

- A. Should the SHPO object within 30 calendar days to plans provided for review pursuant to this FAPA or to actions proposed or carried out pursuant to this FAPA, the Corps and SHPO shall consult for 30 calendar days to resolve the objection. If the objection is resolved within this time frame, the parties shall proceed in accordance with the terms of that resolution. If the Corps determines that the objection cannot be resolved, the Corps shall forward all documentation relevant to the dispute to the ACHP in accordance with procedures specified in 36 CFR 800.7. Within 30 calendar days following receipt of any ACHP comments, the Corps shall make a final decision regarding resolution of the objection and in writing notify the SHPO and the ACHP of that decision. The objection shall thereupon be resolved. In reaching a final decision regarding the objection, the Corps shall take into account any comments received from the SHPO and the ACHP pursuant to this stipulation.
- B. The Corps' responsibility to carry out all actions required by this FAPA that are not the subject of the dispute shall remain unchanged.

Stipulation 15 Amendments, Noncompliance, and Termination

- A. If any signatory believes that the terms of this FAPA cannot be carried out or are not being met, or that an amendment to its terms should be made, that signatory will immediately consult with the other Signatory to consider and develop amendments to this FAPA pursuant to 36 CFR 800.6(c)(7). The amendment process culminates in the issuance of an amended PA, which replaces the previous FAPA on its effective date. Amendments to the FAPA will only become effective upon approval of all the Signatories.
- B If this FAPA is not amended as provided for in this stipulation, any Signatory may terminate it. The party proposing termination of the FAPA will provide the other Signatory and concurring parties with an explanation in writing of the reasons for proposing termination in accordance with 800.6(c)(8). Within seven calendar days following receipt of such notification, the parties shall consult for up to 45 days to seek alternatives to termination. Should such consultation result in agreement on an alternative to termination, the parties shall proceed in accordance with the terms of that agreement. Concurring parties may not terminate or amend this FAPA.
- C. In the event of termination of this FAPA, the Corps shall comply with the provisions of 36 CFR Part 800 for all Undertakings covered by this FAPA.

Stipulation 16 Duration of the FAPA

- A. If any Project has not been authorized under Section 404 of the Clean Water Act within ten (10) years following execution of this FAPA by the signatory parties, this FAPA shall automatically terminate and have no further force or effect. In such event, the Corps shall notify the other FAPA parties in writing and, if it chooses to continue with the Undertaking, shall reinitiate review of the Undertaking in accordance with 36 CFR Part 800. If the FAPA should be terminated because the Undertaking no longer meets the definition of an "Undertaking" set forth in 36 CFR 800.16(y), Stipulation 15c shall apply.
- B. This FAPA will be in effect through the Corps' implementation of the Undertakings, and will terminate and have no further force or effect when the Corps, in consultation with SIIPO, determines that the terms of this FAPA have been fulfilled in a satisfactory manner and/or Corps involvement in the project has ended. The Corps will provide the other SHPO and concurring parties with written notice of its determination and of termination of this FAPA.
- C. The Corps shall be responsible for monitoring the work being performed under this FAPA, including ensuring that all mitigation documentation is incorporated into the HPMP, as amended. The Corps is responsible for initiating consultations with SHPO in advance of expiration of this FAPA, in accordance with Stipulation 15, above.
- D. If the FAPA has not been, or is not expected to be, fully implemented within ten (10) years of the anniversary date of the execution of this FAPA, and if the FAPA has not been terminated, then the signatories shall initiate consultation no less than 365 days prior to the expiration of this FAPA to reconsider its terms. Reconsideration may include a continuation (extension) of the FAPA as originally executed, amendment, or termination.

Stipulation 17 Effective Date

This FAPA shall take effect on the date that it has been fully executed by the Corps and the SHPO.

EXECUTION of this FAPA by the Corps and the SHPO, its transmittal to the ACIIP, and subsequent implementation of its terms, evidence that the Corps has afforded the ACHP an opportunity to comment on the Undertaking and its effects on Historic Properties, that the Corps has taken into account the effects of the Undertaking on Historic Properties, and that the Corps has satisfied its responsibilities under Section 106 of the National Historic Preservation Act and applicable implementing regulations for all aspects of the Undertaking.

SIGNATORIES:

U.S. ARMY CORPS OF ENGINEERS, SACRAMENTO DISTRICT

f By: Meli Maguel far Name: Michael S. Jewell

Date: 2 OET 2013

Title: Chief, Regulatory Division

CALIFØRNIA OFFICE OF HISTORIC PRESERVATION der By: Jane a

Date: 3 Out 2013

Name: Carol Roland-Nawi, PhD

Title: State Historic Preservation Officer

CONCURRING PARTI	es:
FOLSON SOUTH AREA	GROUP O
By: AMMA C	Caup.
Name: Jim Ray	U

Date: 9/30/13

Title: Authorized Representative

CITY OF FOLSOM By: MULE Name: DAVDE. MULL PEV Title:

13 Date: 10

FOLSOM HISTORICAL SOCIETY

By:				
			the second se	

Date:

Name: Patrick Maxfield

Title: President

SHINGLE SPRINGS BAND OF MIWOK INDIANS

Ву:	 	 	
Name:			
Title:			

UNITED AUBURN INDIAN COMMUNITY	
Bythelite	
Name: Gone Whitehouse	
Tille: CHAILMAN	

	11	
Date	Mala	

Date:

WILTON RANCHERIA

Ву:		Date:
Name:		
Title:		

First Amended Programmatic Agreement Folium Specific Plan Project

September 30, 2013

Appendix A

Area of Potential Effects

Free Amerikal Programmatic Agreement Volumi Speatra Plan Propert

September 30 2013

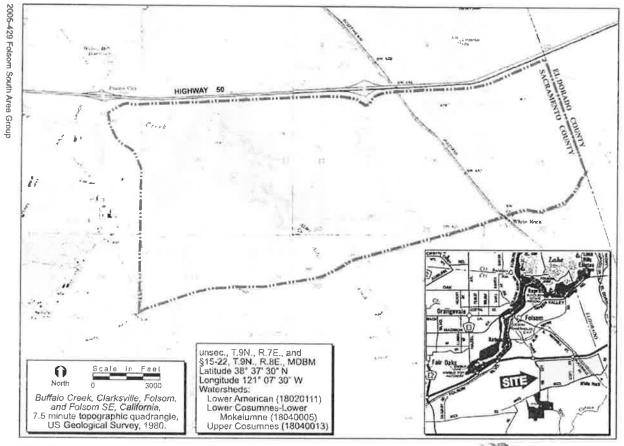


FIGURE 1. Project Site and Vicinity

ECORP Consulting. Inc.

Appendix B

Development Projects (effective September 2013)		
Folsom Heights	and the second	
Mangini Ranch		
Mangini Trust		
Arcadian Heights		
Russell Promontory		
Folsom 138		
Carpenter Ranch		
Hillsborough (Folsom 560)		
Prairie City Road Business Park		
Javanifard and Zhargami		
Sacramento Country Day School		
Backbone Infrastructure		

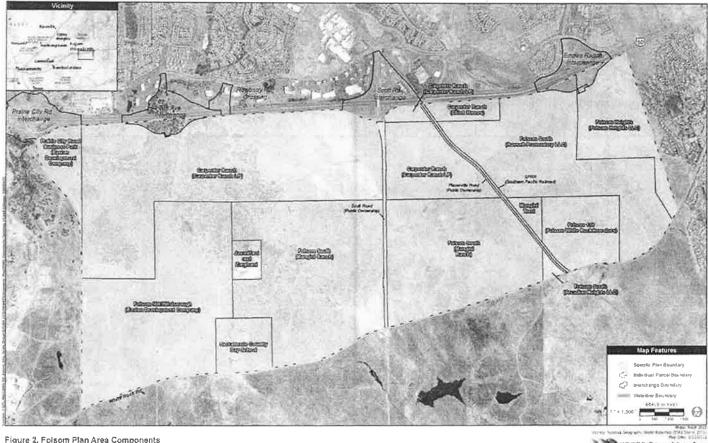


Figure 2. Folsom Plan Area Components 2003-029 Polson Rail Area Society Ref.

ECORP Consulting, Inc.

Appendix C

Preliminary Historic Properties Synthesis / Historic Property Management Plan

Enclosed on CD

i mitel monetari paramenete dan mese Kalmer Specific Dan Francis

Systemice (II 7014

3

Second Annual Report - Reconciliation of Stipulations for Activities Carried Out Under the FAPA Since October 30, 2014

Effective November 5, 2015

Stipulation 1: Professional Qualifications Standards

There has been no change to this status since the First Annual Report was issued on October 30, 2014.

Stipulation 2: Area of Potential Effects and Pre-Project Resolution of Adverse Effects

There has been no change to this status since the First Annual Report was issued on October 30, 2014.

Stipulation 3: Review of PHPS

There has been no change to this status since the First Annual Report was issued on October 30, 2014.

Stipulation 4: Revision of PHPS

There has been no change to this status since the First Annual Report was issued on October 30, 2014.

Stipulation 5: Project-Specific HPTPs

Since the First Annual Report was issued on October 30, 2014, one additional HPTP was developed and circulated to the parties to the FAPA. The HPTP for the Prairie City Road Business Park was circulated on November 26, 2014 for 30 days. Comments from the SHPO led to a revision, which then circulated among the parties to the FAPA for 30 days beginning on August 26, 2015. SHPO issued concurrence on September 23, 2015. No other comments had been received.

Stipulation 6: Technical Reports and HPMP

Since the First Annual Report was issued on October 30, 2014, the following technical reports have been prepared and circulated to the parties to the FAPA according to the attached table:

- Prairie City Road Business Park: Evaluation Report, Finding of Effect, and HPTP
- Hillsborough/SCDS: Finding of Effect
- Folsom Heights: Inventory, Evaluation Plan, Evaluation Report, and Finding of Effect
- Carr Trust: Inventory (courtesy copy, as no Department of the Army (DA) permit is required)
- Backbone: Data Recovery Report
- Folsom 138: Data Recovery Report

The HPMP was revised to reflect the technical studies noted above. The Corps received the revised HPMP on June 2, 2015. The revised HPMP was circulated to the SHPO and consulting parties to the FAPA on November 4, 2015.

Stipulation 7: Annual Reporting

This Annual Report represents the Second Annual Report under the FAPA and is being circulated to the parties to the FAPA. Any comments received will be taken into consideration in accordance with Stipulation 15 of the FAPA.

Stipulation 8: Permissions to Proceed

Since the time of the submission of the First Annual Report on October 30, 2014, the Corps received the following requests for a compliance verification with pre-construction requirements:

- Backbone Infrastructure Permit Area (May 6, 2015): the Corps verified compliance on July 9, 2015 and notified SHPO and the consulting parties to the FAPA, and requested comments by July 27, 2015. The Corps received a response by email from SHPO on August 7, 2015 that there were no comments on the document. The United Auburn Indian Community (UAIC) sent a boilerplate letter on August 24, 2015 to request information on the project and copies of the archaeological reports; however, because the UAIC has already received copies of reports and project information, the Corps did not respond. No other comments were received.
- Water Tank Phase of Russell Ranch Permit Area (September 1, 2015): the Corps verified compliance on September 30, 2015, but did not notify SHPO or the consulting parties to the FAPA because no DA permit is required. Compliance verification was only for the purpose of the National Environmental Policy Act (for the Specific Plan Environmental Impact Statement).
- Folsom 138 Permit Area (March 25, 2015): the Corps verified compliance and notified SHPO and the consulting parties to the FAPA on September 3, 2015. The SHPO notified the Corps by email on September 21, 2015 that it had no comments on the report. On September 28, 2015, SHPO had questions regarding the interpretive panels, which were addressed the same day, and SHPO notified the Corps that it had no further comments. No other comments were received.

The Corps determined that the above project activities may proceed. Compliance with constructionrelated requirements, such as contractor awareness training, will be verified after implementation and notification of compliance will be submitted to the SHPO.

Stipulation 9: Native American Consultation

Since the last Annual Report, and in accordance with the PA and FAPA, the Corps sent copies of the technical studies named under Stipulation 6 to the tribes for 30-day review and comment periods.

Stipulation 10: Modifications and Additions to Off-Site Infrastructure

There has been no change to this status since the First Annual Report was issued on October 30, 2014. As of the date of this Annual Report, no requests to modify the APE to reflect off-site infrastructure have been received by the Corps.

Stipulation 11: Discovery of Unanticipated Historic Properties

There has been no change to this status since the First Annual Report was issued on October 30, 2014. As of the date of this Annual Report, no authorized fill has occurred under the permits issued to date, and no reports of unanticipated discovery have been received by our office.

Stipulation 12: Curation

There has been no change to this status since the First Annual Report was issued on October 30, 2014. However, two sets of artifact collections from the data recovery for the Backbone Infrastructure Permit Area and Folsom 138 Permit Area are being prepared for curation at the David A. Fredrickson Archaeological Collections Facility located at Sonoma State University.

Stipulation 13: Treatment of Human Remains and Associated Objects

There has been no change to this status since the First Annual Report was issued on October 30, 2014. No human remains are known to exist within the APE, and none have been reported to our office. Should there be an unanticipated discovery of human remains or associated objects, they will be handled in accordance with Stipulations 11 and 13.

Stipulation 14: Dispute Resolution

There has been no change to this status since the First Annual Report was issued on October 30, 2014. As of the date of this report, we have not received any objections to the terms of the FAPA from the SHPO. Any future disputes shall be handled in accordance with this Stipulation.

Stipulation 15: Amendments, Noncompliance, and Termination

There has been no change to this status since the First Annual Report was issued on October 30, 2014. As of the date of this report, we have not received any notification from SHPO that the terms of the FAPA cannot be or are not being carried out. If the SHPO believes that the terms of the FAPA cannot be met, then the Corps shall implement the procedures specified in this Stipulation.

Stipulation 16: Duration of the FAPA

There has been no change to this status since the First Annual Report was issued on October 30, 2014. This FAPA will expire on October 3, 2023, or sooner, if the Corps determines, in consultation with SHPO, that all terms of this FAPA have been met or that the Corps has no further involvement in the APE. We will initiate consultation with the SHPO and concurring parties on an amendment to this FAPA, if required, no later than October 3, 2022.

Stipulation 17: Effective Date

The FAPA became effective on October 3, 2013.

Status of Section 106 NHPA Consultation Folsom South of US Highway 50 Specific Plan Project

Effective: 11/4/2015

		Investory		Evaluation Plan			Evaluation		Finding of Effect		Treatment Plan					
黄花树	SPX #	Circulation Start Date	Circulation End Date	SHPO Concurrence Date	Circulation Start Date	Circulation End Date	SNPO Concurrence Date	Circulation Start Date	Circulation End Date	SHPO Concurrence Date	Circulation Start Date	Circulation End Date	SHPO Concurrance Date	Circulation Start Date	Circulation End Date	SHPO Concurrent Date
Backbone Infrastructure	2007-02159	7-040-12	7-Jan-13	no response ²	10-Dec-12	10-Jan-15	no response ²	16-Jul-13	16-Aug-13	na response ⁸	16-Jul-13	16 Aug-13	no response ²	6-Sep-13	6-0ct-13	7-0ct-13
Carpenter Ranch	2006-00984	7 Dec 12	7 Jan 13		10-Dec-12	10-Jan-13		16-Jul-13	16-Aug-13	na response ⁴	36-06-13	15 Aug 15	na response ⁴	6-5ep 13	6-Det 13	7-0et 13
Russell Ranch ¹	2013-00488	7-Dec-12	7-Jan-13	no response ³	7/25/2013, 9/4/13	8/25/2013, 6/4/13	28-Aug-13	9-Oct-13	9-Nov-13	8-Nov-13	18 Nov-13	18-Jan-14	20-Dec-13	30-540-14	1-Marc14	26-Feb-14
Mangini Bansh ¹	2013-00466	7-Dec-12	7-Jan-13	no response ⁴	10-Dec-17	10-Jan-13	no response ²	16-hul-13	16-Aug-13	no response ²	4-Sep-11	30-Aug-33	no response?	6-Sep-13	6-0:0-11	7-Oct-18
Folium 138	2008-00326	18-Dec-13	18 Jan 14	8-Jan-14	none required	none required	none required	18-Dec-13	18-Jan-14	8-Jan-34	3-Mar-14	3-Apr-14	23-Apr-14	7/21/2014 and 9/29/2014	6/21/2014 and 10/29/2014	30-Sep 34
Arcadian Heighta ¹	2013-00485	7-0+0-12	7-10-12	no response ²	none required	none required	none required	7/16/2013, 9/4/13	\$/34/2013, 10/4/13	1-0:3-15	28-Feb-14	28-Mar-14	21-May-14	23-May-14	23-Jun-14	30-)un-14
Prairie City Road Business Park	2006-00538	7-Aug-14	7.Nov:14	29-Oct-14	none required	none required	none required	7-Aug-14	7-Nov-14	29-0ct-14	J-Aug-14	7-Nov-14	29 Oct 14	11/26/2014; 8/26/2015	12/31/2014; 9/24/2015	23-Sep-15
Hillsboroogh	2006-00561	15 Aug 14	15-5ep-14	19-5ap-34	none required	none required	cone required	15-Aug-14	15-5ep-14	19-Sep-34						
scos	2003-00792	23-454-14	23-May-14	no response ³	3-Mar-14	3-Apr-14	4/21/2014 and 6/30/2014	2.00634	1-Jug-14	1-Aug-14	23-Nov-14	23-Dec 14	24 Dec 14	pending		
Folsom Heights	2008-00331	14-Jan-15	14 Feb 15	13/Feb-15	14-Jan 15	14 Feb-15	11-746-15	3/7/2015, 8/20/15	4/2/2015, 9/21/15	23-Sep-15	23-Sep-15	23-0a-15	pending			
Jasanifard & Zarghami	2007-01072					300						2-72				
Carr Trust	01d / 5 2006- 00035	7-Dec-12	7-216-13	1/4	n/a	n/a	n/a	n/a	n/a	r/a	n/a	n/a	n/a	n/a	n/a	nta

.

1: formerly part of Folsom South 2: Corps proceeded alter prescribed comment period corrently past and of comment period with no response pending response or circulation

Page 1 of 1

Folsom South Sec. 106 Tracker 11/4/2015



DEPARTMENT OF THE ARMY

U.S. ARMY ENGINEER DISTRICT, SACRAMENTO CORPS OF ENGINEERS 1325 J STREET SACRAMENTO CA 95814-2922

REPLY TO ATTENTION OF

November 4, 2015

Regulatory Division (SPK-2007-02159)

Ms. Julianne Polanco State Historic Preservation Officer California Office of Historic Preservation 1725 23rd Street, Suite 100 Sacramento, California 95816

Dear Ms. Polanco:

This letter concerns the submittal of the revised Historic Properties Management Plan in accordance with the First Amended Programmatic Agreement Between the U.S. Army Corps of Engineers and the California Office of Historic Preservation Regarding the Folsom Plan Area Specific Plan, Sacramento County, California (FAPA). In accordance with the 36 CFR 800.4 (b)(2) and 36 CFR 800.14, the U.S. Army Corps of Engineers and the California State Historic Preservation Officer executed a Programmatic Agreement (PA) on July 6, 2011, and the FAPA on October 3, 2013, to meet the requirements of Section 106 of the National Historic Preservation Act for the proposed Folsom South of U.S. Highway 50 Specific Plan (Specific Plan).

In accordance with Stipulations 6.B and 6.C of the FAPA, we are providing you with a copy of the June 2015 Folsom South of U.S. Highway 50 Specific Plan Project Historic Properties Management Plan, Sacramento County, California (revised HPMP), prepared by ECORP Consulting, Inc. The revised HPMP is being provided without one attachment: Volume II: Confidential Technical Reports and Site Records. The reports and records have been previously provided during consultation for the respective individual projects within the Folsom Plan Area Specific Plan. We request your review and comment on the revised HPMP within thirty (30) days. In accordance with Stipulations 6.C and 9 of the FAPA, by copy of this letter, we are also providing a copy of the revised HPMP to the concurring and consulting parties to the FAPA, including the Tribes and historical society. We also request these parties' review and comments on the revised HPMP within thirty (30) days.

Please refer to identification number SPK-2007-02159 in any correspondence concerning this project. If you have any questions, please contact Ms. Erin Hess at our Regulatory Division, U.S. Army Corps of Engineers, Sacramento District, 1325 J Street, Room 1350, Sacramento, California, 95814-2922, by email at Erin.E.Hess@usace.army.mil, or telephone at 916-557-6740.

Sincerely,

Lisa M. Gibson **Regulatory Permit Specialist Regulatory Division**

Enclosure

CC:

- Mr. David Miller, City of Folsom, 50 Natoma Street, Folsom, CA 95630
- Mr. Anthony Ikeda Kolar, Folsom Historical Society, 823 Sutter Street, Folsom, CA 95630
- Mr. Daniel Fonseca, Shingle Springs Band of Miwok Indians, Post Office Box 1340, Shingle Springs, CA 95682
- Mr. Jason Camp, United Auburn Indian Community, 10720 Indian Hill Road, Auburn, CA 95603
- Mr. Steven Hutchason, Wilton Rancheria, 9728 Kent Street, Elk Grove, CA 95624
- Mr. Jim Ray, MacKay & Somps Engineers, 1552 Eureka Road, Suite 100, Roseville, CA 95661

cc: (w/o encl)

Ms. Lisa Westwood, ECORP Consulting, Iwestwood@ecorpconsulting.com



DEPARTMENT OF THE ARMY U.S. ARMY ENGINEER DISTRICT, SACRAMENTO CORPS OF ENGINEERS 1325 J STREET SACRAMENTO CA 95814-2922

REPLY TO ATTENTION OF

March 30, 2015

Regulatory Division (SPK-2007-02159)

Carol Roland-Nawi, PhD State Historic Preservation Officer California Office of Historic Preservation 1725 23rd Street, Suite 100 Sacramento, CA 95816

Dear Dr. Roland-Nawi:

This letter concerns the submittal of the Data Recovery Report for the Backbone Infrastructure Project (Project). Your reference number is COE090818A. In accordance with the 36 CFR 800.4 (b)(2) and 36 CFR 800.14, the U.S. Army Corps of Engineers and the California State Historic Preservation Officer executed a Programmatic Agreement (PA) on July 6, 2011, and a First Amended Programmatic Agreement (FAPA) on October 3, 2013, to meet the requirements of Section 106 of the National Historic Preservation Act for the proposed Folsom South of U.S. Highway 50 Specific Plan (Specific Plan). Sections H and I of Stipulation 3 of the PA and Stipulation 5 of the FAPA require that each individual project, including the Project, must comply with specific terms that include, but are not limited to, evaluation of significance, determination of effect, and the resolution of adverse effects to Historic Properties.

In a letter dated October 7, 2013, you concurred the proposed August 30, 2013, *Historic Property Treatment Plan for the Backbone Infrastructure Permit Area, Folsom South of U.S. Highway 50 Specific Plan Project, Sacramento County, California* (HPTP), prepared by ECORP Consulting, will adequately address adverse effects to historic properties within the Project APE. In accordance with Section 4.2 of the HPTP, ECORP Consulting has prepared the enclosed February 2015 Data Recovery Report for *Archaeological Sites in the Backbone Infrastructure Area of Potential Effects, Folsom South of U.S. Highway 50 Specific Plan Project, Sacramento County, California* (Enclosure 1). The results of the data recovery will be incorporated into the cultural context for the Historic Properties Management Plan (HPMP) and the data recovery report will be attached to the HPMP as an appendix in accordance with Stipulation 6,B of the FAPA.

We request your review and comment on the enclosed data recovery report. We are also providing a copy of the report by way of this letter to the concurring parties to the PA and FAPA, including the tribes, historical society, and applicants, for review and comment. Please provide any comments on the report by May 1, 2015.

Please refer to identification number SPK-2007-02159 in any correspondence concerning this Project. If you have any questions, please contact Ms. Erin Hess, at our Regulatory Division, Sacramento District, U.S. Army Corps of Engineers, 1325 J Street, Room 1350, Sacramento, California, 95814-2922, <u>erin.e.hess@usace.army.mil</u>, or telephone (916) 557-6740. You may also use our website: <u>www.spk.usace.army.mil/regulatory.html</u>.

Sincerely,

Lisa Gibson Regulatory Permit Specialist Regulatory Division

Enclosure

CC:

- Mr. David Miller, City of Folsom, 50 Natoma Street, Folsom, CA 95630
- Ms. Mary Mast, Folsom Historical Society, 823 Sutter Street, Folsom, CA 95630-2440
- Mr. Daniel Fonseca, Shingle Springs Band of Miwok Indians, Post Office Box 1340, Single Springs, CA 95682
- Mr. Jason Camp, Tribal Historic Preservation Officer, United Auburn Indian Community, 10720 Indian Hill Road, Auburn, CA 95603
- Mr. Steven Hutchason, Wilton Rancheria, 9728 Kent Street, Elk Grove, CA 95624
- Mr. Jim Ray, MacKay & Somps Engineers, 1552 Eureka Road, Suite 100, Roseville, CA 95661

cc: (w/o encl)

Ms. Lisa Westwood, ECORP Consulting, www.westwood@ecorpconsulting.com

STATE OF CALIFORNIA - THE RESOURCES AGENCY

EDMUND G. BROWN, JR., Governor

OFFICE OF HISTORIC PRESERVATION DEPARTMENT OF PARKS AND RECREATION P.O. BOX 942896 SACRAMENTO, CA 94296-0001

SACRAMENTO, CA 94296-0001 (916) 653-6624 Fax: (916) 653-9824 calshpo@ohp.parks.ca.gov www.ohp.parks.ca.gov

October 7, 2013

In Reply Refer To: COE090818A

Richard Perry Archaeologist Department of the Army Corps of Engineers U.S. Army Engineer District, Sacramento 1325 J Street Sacramento, CA 95814-2922

Re: Section 106 Consultation for Backbone Infrastructure Permit Area of the Folsom South of U.S. Highway 50 Specific Plan Project (USACE SPK-2007-02159)

Dear Mr. Perry:

Thank you for your letter of September 12, 2013 continuing consultation for the above referenced project to comply with the Programmatic Agreement (PA) between the US Army Corps of Engineers (COE) and the California State Historic Preservation Officer (SHPO) prepared in compliance with Section 106 of the National Historic Preservation Act of 1966 and its implementing regulation at 36 CFR Part 800. Pursuant to 36 CFR Part 800 (as amended 8-05-04), and Stipulations 3 and 4 of the PA, Army Corps of Engineers (COE) is seeking my comments on their proposed resolution to adverse effects for the undertaking.

The proposed undertaking would issue a Clean Water Act Section 404 permit to the Folsom Owners Group (applicant) to develop a portion (Specific Plan Area) of a larger proposed residential and commercial development located south of U.S. Highway 50, east of Prairie City Road, north of White Rock Road, and west of the El Dorado County line in the city of Folsom, California.

The applicant is proposing to develop within their project-specific APE, referred to as the Backbone Infrastructure Permit Area (Backbone) over the course of a 20-year build-out. The Backbone project-specific APE is the permit area (approximately 1,100 acres) and is a result of the configuration of the proposed roadways, utilities, and open space areas that will eventually connect each of the permit areas to one another. The APE consists of the vertical and horizontal limits of the project including the area within which adverse effects to Historic Properties could occur as a result of the project. The vertical APE is described as the maximum depth below the surface to which excavations for project foundations and facilities will extend, as well as the height of proposed facilities and buildings and extends from 15 feet below ground surface to 30 feet above the ground surface. The horizontal APE consists of all areas where ground-disturbing activities associated with the project are proposed.

 Historic Property Treatment Plan for the Backbone Infrastructure Permit Area, Folsom South of U.S. Highway 50 Specific Plan Project, Sacramento County, California ECORP Project No. 2005-429.3 (ECORP, 2013).

The criteria of adverse effect were applied to the 17 individually eligible sites and the 63 contributing elements to historic districts. Alternatives to avoid these adverse effects were

COE090818A Backbone Infrastructure HPTP

considered, and were either adopted or rejected based on their feasibility in the larger scope of the project. Of the 17 individually eligible sites, you determined that 10 will be adversely and directly affected by the project and that all of the 63 contributing elements will be adversely affected, either directly or indirectly. Therefore, the COE developed a Historic Property Treatment Plan in accordance with Stipulation 5 of the existing PA in order to resolve the adverse effects caused by the undertaking.

Resolution of Adverse effects for the Rhoades' Branch Ditch and the Keefe-McDerby Mine Ditch will be resolved in the form of Historic American Engineering Record (HAER) documentation in conjunction with the National Park Service (NPS). Resolution of adverse effects to the mills, foundations, campsites, and residential features will be addressed through data recovery excavation and detailed documentation. Resolution of adverse effect to White Rock Road and Lincoln Highway will occur through focused archival research and field documentation along with an expanded cultural context statement that will be included in the Historic Property Synthesis Report. Resolution of adverse effect to the RDMD and ACCMD historic districts will be addressed through landscape level documentation including aerial photography, LIDAR mapping, archival research, cultural contexts, and public interpretation using interpretive panels along adjacent trails and at trailheads. Potential adverse effects to inadvertent discoveries will be managed through measures to include geoarchaeological monitoring, contractor awareness training and the development of unanticipated discovery protocol between the contractors and the archaeological monitors. After reviewing your letter and supporting documentation, I have the following comments:

1. According to Stipulation 5 of the existing Programmatic Agreement between the COE and myself, I agree that the Historic Property Treatment Plan will adequately address the adverse effects that this undertaking will have on historic properties within the Backbone Infrastructure Permit Area APE.

Thank you for seeking my comments and for considering historic properties in planning your project. Please be advised that the COE has additional future responsibilities for this undertaking, as outlined in the aforementioned Programmatic Agreement. If you require further information, please contact Jessica Tudor of my staff at phone 916-445-7016 or email jessica.tudor@parks.ca.gov.

Sincerely,

Tokand Your, Ph.D.

Carol Roland-Nawi, Ph.D. State Historic Preservation Officer

OFFICE OF HISTORIC PRESERVATION DEPARTMENT OF PARKS AND RECREATION P.O. BOX 942896 SACRAMENTO, CA 94296-0001 (916) 653-6624 Fax: (916) 653-9824 calshpo@ohp.parks.ca.gov

February 26, 2014

www.ohp.parks.ca.gov

In Reply Refer To: COE090818A

Lisa M. Gibson Senior Project Manager Department of the Army Corps of Engineers U.S. Army Engineer District, Sacramento 1325 J Street Sacramento, CA 95814-2922

Re: Section 106 Consultation for the Historic Property Treatment Plan for the Russell-Ranch Permit Area of the Folsom South of U.S. Highway 50 Specific Plan Project (USACE SPK-2013-00488)

Dear Ms. Gibson:

Thank you for your letter dated January 30, 2014 continuing consultation for the above referenced project to comply with the Programmatic Agreement between the US Army Corps of Engineers (COE) and the California State Historic Preservation Officer (SHPO) prepared in compliance with Section 106 of the National Historic Preservation Act of 1966 and its implementing regulation at 36 CFR Part 800. The Army Corps of Engineers (COE) is seeking my comments on its Testing and Evaluation Report prepared under the Programmatic Agreement for the above referenced project pursuant to 800.14 (b).

The proposed undertaking would issue a Clean Water Act Section 404 permit to Russell-Promontory, LLC (applicant) to develop a portion (Specific Plan Area) of a larger proposed residential and commercial development located south of U.S. Highway 50, east of Prairie City Road, north of White Rock Road, and west of the El Dorado County line in the city of Folsom, California.

In addition to your letter, you have submitted the following document:

• Historic Property Treatment Plan for the Non-Backbone Russell Ranch Permit Area, Folsom South of U.S. Highway 50 Specific Plan Project, Sacramento County, California (ECORP, 2013).

You previously submitted a determination of effects report for the Russell-Promontory (now Russell Ranch) APE finding that two individually eligible properties (P-34-2166 -The Brooks Hotel Site/Ranch Complex; and P-34-1745 - The Keefe-McDerby Mine Ditch) would be adversely affected by the proposed undertaking. The Brooks Hotel Site/Ranch Complex will be adversely affected by the Backbone Infrastructure Project (COE090818A) and therefore the resolution of adverse effects for this property will be addressed separately, by the Historic Properties Treatment Plan (HPTP) that was

COE090818A

prepared for the Backbone Infrastructure Project. The Keefe-McDerby Mine Ditch will be adversely affected by the proposed Russell Ranch Project, and resolution of adverse effects for this resource were included in the current document. The HPTP for the Russell Ranch proposes that resolution of adverse effects to the Keefe-McDerby Mine Ditch shall take the form of Historic American Engineering Record (HAER) documentation. Furthermore, the HPTP included a map of the areas of archaeological sensitivity for the project area, and indicates that qualified professional archaeologists will monitor all ground disturbing activities in the areas of high archaeological sensitivity during construction. Documentation and storage standards will follow the standards and guidelines provided by the PA and HPMP for the larger project. The unanticipated discovery protocol outlined in these documents will be followed as well.

After reviewing your letter and supporting documentation, I have the following comments:

 I concur with your proposal to resolve adverse effects to the Keefe-McDerby Mine Ditch through the preparation of HAER documentation and with the terms of the archaeological monitoring and inadvertent discovery plans.

Thank you for seeking my comments and for considering historic properties in planning your project. Please be advised that the COE has additional future responsibilities for this undertaking, as outlined in the aforementioned Programmatic Agreement. If you require further information, please contact Jessica Tudor of my staff at phone (916) 445-7016 or email jessica.tudor@parks.ca.gov concerning archaeological issues, and Tristan Tozer of my staff at (916) 445-7027 or Tristan.tozer@parks.ca.gov for built environment concerns.

Sincerely,

Tokand Mais, Ph.D.

Carol Roland-Nawi, Ph.D. State Historic Preservation Officer

2

OFFICE OF HISTORIC PRESERVATION DEPARTMENT OF PARKS AND RECREATION P.O. BOX 942896

SACRAMENTO, CA 94296-0001 (916) 653-6624 Fax: (916) 653-9824 calshpa@ohp.parks.ca.gov www.ohp.parks.ca.gov

March 24, 2017

In Reply Refer To: COE090818A

Lisa M. Gibson Senior Project Manager Department of the Army Corps of Engineers U.S. Army Engineer District, Sacramento 1325 J Street Sacramento, CA 95814-2922

Re: Section 106 Consultation for Permission to Proceed with Construction for the Russell-Ranch Permit Area of the Folsom South of U.S. Highway 50 Specific Plan Project (USACE SPK-2013-00488)

Dear Ms. Gibson:

The California Office of Historic Preservation (OHP) received your letter on February 21, 2017 continuing consultation for the above referenced project to comply with the First Amended Programmatic Agreement (FAPA) between the US Army Corps of Engineers (COE) and the California State Historic Preservation Officer (SHPO) prepared in compliance with Section 106 of the National Historic Preservation Act of 1966 and its implementing regulation at 36 CFR Part 800. The Army Corps of Engineers (COE) is review and comment on the completion of compliance with the Historic Properties Treatment Plan (HPTP) for this undertaking and the Applicant's permission to proceed pursuant to Stipulation 8.A. 3 of the FAPA.

The proposed undertaking would issue a Clean Water Act Section 404 permit to Russell-Promontory, LLC (Applicant) to develop a portion (Specific Plan Area) of a larger proposed residential and commercial development located south of U.S. Highway 50, east of Prairie City Road, north of White Rock Road, and west of the El Dorado County line in the city of Folsom, California. In addition to their letter, the COE has submitted the following document:

 Request for Compliance Verification for the Non-Backbone Russell Ranch Project (SPK 2013-00488) within the Folsom South of U.S. Highway 50 Specific Plan Project, Sacramento County (ECORP 2017)

The COE previously consulted on the identification of historic properties, determination of effects, and the development of a Historic Properties Treatment Plan (HPTP) for the Russel Ranch APE. In compliance with the HPTP, the Historic American Engineering Record (HAER) documentation was submitted to the National Park Service (NPS) in August, 2015 and the draft data recovery report was circulated among the signatories of the FAPA for review and comment. No comments were received and the report has been finalized and dispersed to the required parties. Additionally, the curation of the representative artifacts has been completed. The geoarchaeological monitoring will be completed during ground disturbance for the undertaking and contractor awareness training will be performed when construction begins. Documentation of this training will satisfy this mitigation measure after construction has begun. Finally, the Historic Properties Management Plan was updated in 2015 and circulated among the signatories. As such, the Applicant has requested that the USACE accept the implementation of the pre-construction mitigation measures for the construction segment defined as non-Backbone Russell Ranch as complete and to receive permission to proceed with construction. The COE's letter indicates that they have reviewed this documentation and agreed that the required work has been completed in compliance with the HPTP.

Ms. Gibson March 24, 2017 Page 2 of 2

Therefore, the COE has requested SHPO review and comment on the HPTP compliance reconciliation provided. After reviewing your letter and supporting documentation, I have the following comments:

• I do not object to the COE's determination that the required pre-construction mitigation measures for the construction segment defined as non-Backbone Russell Ranch have been completed and the intention of the Applicant to proceed to construction pursuant to Stipulation 8.A.3 of the FAPA.


If you require further information, please contact Jessica Tudor of my staff at phone (916) 445-7016 or email jessica.tudor@parks.ca.gov.

Sincerely,

Julianne Polanco State Historic Preservation Officer

ARCHAEOLOGY / PALEONTOLOGY

Discovery Response Procedures



Disturbance of archaeological or paleontological sites, artifacts, fossils, or features is a violation of State law.

If you encounter anything that could be part of an archaeological site, appears to be fossilized bone, or is anything that looks non-natural, the following procedures must be followed immediately.

IT IS STRICTLY FORBIDDEN TO PROVIDE ANY INFORMATION (VERBAL, WRITTEN, OR OTHERWISE) ABOUT ARCHAEOLOGICAL OR PALEONTOLOGICAL DISCOVERIES TO THE MEDIA OR ANY OTHER OUTSIDE SOURCE. DO NOT TAKE OR POST PHOTOS/COMMENTS ON SOCIAL MEDIA SITES.

- ✓ Step 1. Immediately stop all work within 100 feet of the discovery and first call the project archaeologist, Lisa Westwood, at 916-316-1456. If determined to be a cultural or paleontological resource, she will proceed with further management measures. If the discovery includes bone, or material that could potentially be bone, then the project archaeologist will call the County Coroner immediately. Be prepared for the arrival of the Coroner, should potential bone be found. If the project archaeologist cannot be reached, call Erin Hess at the US Army Corps of Engineers at 916-557-6740.
- ✓ Step 2. Take reasonable measures to protect the discovery from disturbance or looting.
- ✓ Step 3. Briefly document compliance with these requirements by completing the unanticipated discovery form, and provide it to the project archaeologist upon arrival.

These procedures comply with permit conditions and Mitigation Measures for this project. Implementation of additional mitigation measures may be required.



CONFIDENTIAL

UNANTICIPATED DISCOVERY DOCUMENTATION FORM

IT IS STRICTLY FORBIDDEN TO PROVIDE ANY INFORMATION (VERBAL, WRITTEN, OR OTHERWISE) ON ARCHAEOLOGICAL OR PALEONTOLOGIAL DISCOVERIES TO THE MEDIA OR ANY OTHER OUTSIDE SOURCE.

Folsom Specific Plan Projects, Sacramento County

Date of Unanticipated Discovery: ______ Time: ______

Name of Construction Supervisor or Foreman:

Cell Number: _____

Step 1. STOP ALL WORK WITHIN 100 FEET OF DISCOVERY. For <u>all</u> unanticipated discoveries, **first call the project archaeologist, Lisa Westwood**, at **916-316-1456**. If the discovery includes potentially human bone, she will call the County Coroner. During the call, reference the project name and specific construction segment or activity and inform her that workers discovered something that could be an archaeological or paleontological artifact or feature. <u>Provide her with this completed form upon her arrival</u>.

Date and Time Called Project Archaeologist: _____ Caller: _____

Step 2. Take reasonable measures to protect the discovery from disturbance or looting. Briefly describe the measures taken.

Step 3. Briefly document the basic information of the discovery.

What was the nature of the construction activity that was taking place when the discovery was made?

Describe the location of the find, or draw a sketch map on the reverse, showing identifying landmarks or features, and construction locations, nearby. Include depth of the find:


Briefly list the artifacts or features that were discovered:





Above: bones in a midden deposit





Above: artifacts protruding from trench wall

Above: flaked stone ("debitage") pieces



Above: hand stone artifacts




Above: dark soil layer (midden) in cut bank




Above: mano and metate

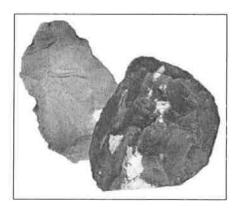





Above: obsidian artifacts



Above: Millingstone (grinding stone fragment)




Above: flaked stone tools (chert; can be any color)



Above: hammerstone



Above: bone fragments



Above: square nails, bottle glass

Contractor Sensitivity Training for Archaeological Resources Folsom Specific Plan Projects

Date of Training: ______ Trainer: _____

Name (Print Clearly)	Company	Title/Role	Signature

Contractor Sensitivity Training for Archaeological Resources

Folsom Specific Plan Projects

Name (Print Clearly)	Company	Title/Role	Signature
		-4	

Contractor Sensitivity Training for Archaeological Resources

Folsom Specific Plan Projects

Name (Print Clearly)	Company	Title/Role	Signature

Contractor Sensitivity Training for Archaeological Resources Folsom Specific Plan Projects

When this form has been completed, please mail it to Lisa Westwood at ECORP Consulting, Inc., 2525 Warren Drive, Rocklin, CA 95677 or fax to 916-782-9134 or photograph and text it to 916-316-1456 so that it can be submitted as proof of compliance. Use multiple forms as needed.



DEPARTMENT OF THE ARMY U.S. ARMY ENGINEER DISTRICT, SACRAMENTO CORPS OF ENGINEERS 1325 J STREET SACRAMENTO CA 95814-2922

REPLY TO ATTENTION OF

February 16, 2017

Regulatory Division (SPK-2013-00488)

Ms. Julianne Polanco State Historic Preservation Officer California Office of Historic Preservation 1725 23rd Street, Suite 100 Sacramento, CA 95816

Dear Ms. Polanco:

This letter concerns compliance verification for the Russell Ranch Project (Project). Your reference number is COE090818A. In accordance with the 36 CFR 800.4 (b)(2) and 36 CFR 800.14, the U.S. Army Corps of Engineers and the California State Historic Preservation Officer executed a Programmatic Agreement (PA) on July 6, 2011, and a First Amended Programmatic Agreement (FAPA) on October 3, 2013, to meet the requirements of Section 106 of the National Historic Preservation Act for the proposed Folsom South of U.S. Highway 50 Specific Plan (Specific Plan). Sections H and I of Stipulation 3 of the PA and Stipulation 5 of the FAPA require that each individual project, including the Russell-Promontory Project (Project), must comply with specific terms that include, but are not limited to, evaluation of significance, determination of effect, and the resolution of adverse effects to Historic Properties.

In a letter dated February 26, 2014, you concurred the proposed November 21, 2013, *Historic Property Treatment Plan for the Non-Backbone Russell Ranch Permit Area, Folsom South of U.S. Highway 50 Specific Plan Project, Sacramento County, California* (HPTP), prepared by ECORP Consulting, will adequately address adverse effects to historic properties, namely the Keefe-McDerby Mine Ditch (P-34-1745), within the Project APE. As previously discussed, the Brooks Hotel Site (P-34-2166) extends into the Russell Ranch APE and would also be impacted by the Backbone Infrastructure Project (SPK-2007-02159; COE090818A), therefore, resolution of adverse effects to the Brooks Hotel Site was addressed by the Historic Properties Treatment Plan prepared for the Backbone Infrastructure Project (Backbone HPTP).

ECORP Consulting has prepared the enclosed January 26, 2017, Request for Compliance Verification for the Non-Backbone Russell Ranch Project (SPK 2013-00488) within the Folsom South of U.S. Highway 50 Specific Plan Project, Sacramento County letter report (Enclosure 1), to summarize and reconcile the work completed in compliance with the HPTP. In accordance with the HPTP, the final Historic American Engineering Record (HAER) documentation for the Keefe-McDerby Mine Ditch was provided to the National Park Service on August 26, 2015. Previous compliance regarding the fieldwork phase of the data recovery at the Brooks Hotel Site and circulation of the draft data recovery report was provided to your office in a letter dated July 9, 2015. Your office did not have any comments per an email received on August 7, 2015. Subsequently, the final data recovery report was circulated to the appropriate parties, including the North Central Information Center of the California Historical Resources Information System, and representative artifacts were curated at the David A. Fredrickson Archaeological Collections Facility in accordance with the Backbone HPTP. Documentation regarding these transmittals is provided in Enclosure 1. The applicant has requested to be allowed to proceed with construction within the Project APE in accordance with Stipulation 8.A.3 of the FAPA. We have determined the work summarized in Enclosure 1 has been completed in compliance with the HPTP. We request your review and comment on the enclosed HPTP compliance reconciliation letter report. We are also providing a copy of Enclosure 1 by way of this letter to the concurring parties to the PA and FAPA, including the tribes, historical society, and applicants, for review and comment. Please provide any comments on the report by March 20, 2017.

Please refer to identification number SPK-2013-00488 in any correspondence concerning this Project. If you have any questions, please contact Ms. Erin Hess, at our Regulatory Division, Sacramento District, U.S. Army Corps of Engineers, 1325 J Street, Room 1350, Sacramento, California, 95814-2922, <u>erin.e.hess@usace.army.mil</u>, or telephone (916) 557-6740. You may also use our website: <u>www.spk.usace.army.mil/regulatory.html</u>.

Sincerely,

Lisa M. Gibson Regulatory Permit Specialist Regulatory Division

Enclosure

CC:

- Mr. David Miller, City of Folsom, 50 Natoma Street, Folsom, CA 95630
- Mr. Anthony Ikeda Kolar, Folsom Historical Society, 823 Sutter Street, Folsom, CA 95630
- Mr. Daniel Fonseca, Shingle Springs Band of Miwok Indians, Post Office Box 1340, Shingle Springs, CA 95682
- Mr. Matthew Moore, Tribal Historic Preservation Officer, United Auburn Indian Community, 10720 Indian Hill Road, Auburn, CA 95603
- Mr. Antonio Ruiz, Jr., Wilton Rancheria, 9728 Kent Street, Elk Grove, CA 95624
- Mr. Jim Ray, MacKay & Somps Engineers, 1552 Eureka Road, Suite 100, Roseville, CA 95661

cc: (w/o encl)

Ms. Bonnie Chiu, The New Home Company, bchiu@nwhm.com

Ms. Lisa Westwood, ECORP Consulting, Iwestwood@ecorpconsulting.com

EDMUND G. BROWN, JR., Governor

OFFICE OF HISTORIC PRESERVATION DEPARTMENT OF PARKS AND RECREATION P.O., BOX 942896 SACRAMENTO, CA 94296-0001

SACRAMENTO, CA 94296-0001 (916) 653-6624 Fax: (916) 653-9824 calshpo@ohp.parks.ca.gov www.ohp.parks.ca.gov

October 7, 2013

In Reply Refer To: COE090818A

Richard Perry Archaeologist Department of the Army Corps of Engineers U.S. Army Engineer District, Sacramento 1325 J Street Sacramento, CA 95814-2922

Re: Section 106 Consultation for Backbone Infrastructure Permit Area of the Folsom South of U.S. Highway 50 Specific Plan Project (USACE SPK-2007-02159)

Dear Mr. Perry:

Thank you for your letter of September 12, 2013 continuing consultation for the above referenced project to comply with the Programmatic Agreement (PA) between the US Army Corps of Engineers (COE) and the California State Historic Preservation Officer (SHPO) prepared in compliance with Section 106 of the National Historic Preservation Act of 1966 and its implementing regulation at 36 CFR Part 800. Pursuant to 36 CFR Part 800 (as amended 8-05-04), and Stipulations 3 and 4 of the PA, Army Corps of Engineers (COE) is seeking my comments on their proposed resolution to adverse effects for the undertaking.

The proposed undertaking would issue a Clean Water Act Section 404 permit to the Folsom Owners Group (applicant) to develop a portion (Specific Plan Area) of a larger proposed residential and commercial development located south of U.S. Highway 50, east of Prairie City Road, north of White Rock Road, and west of the El Dorado County line in the city of Folsom, California.

The applicant is proposing to develop within their project-specific APE, referred to as the Backbone Infrastructure Permit Area (Backbone) over the course of a 20-year build-out. The Backbone project-specific APE is the permit area (approximately 1,100 acres) and is a result of the configuration of the proposed roadways, utilities, and open space areas that will eventually connect each of the permit areas to one another. The APE consists of the vertical and horizontal limits of the project including the area within which adverse effects to Historic Properties could occur as a result of the project. The vertical APE is described as the maximum depth below the surface to which excavations for project foundations and facilities will extend, as well as the height of proposed facilities and buildings and extends from 15 feet below ground surface to 30 feet above the ground surface. The horizontal APE consists of all areas where ground-disturbing activities associated with the project are proposed.

 Historic Property Treatment Plan for the Backbone Infrastructure Permit Area, Folsom South of U.S. Highway 50 Specific Plan Project, Sacramento County, California ECORP Project No. 2005-429.3 (ECORP, 2013).

The criteria of adverse effect were applied to the 17 individually eligible sites and the 63 contributing elements to historic districts. Alternatives to avoid these adverse effects were

COE090818A Backbone Infrastructure HPTP

considered, and were either adopted or rejected based on their feasibility in the larger scope of the project. Of the 17 individually eligible sites, you determined that 10 will be adversely and directly affected by the project and that all of the 63 contributing elements will be adversely affected, either directly or indirectly. Therefore, the COE developed a Historic Property Treatment Plan in accordance with Stipulation 5 of the existing PA in order to resolve the adverse effects caused by the undertaking.

Resolution of Adverse effects for the Rhoades' Branch Ditch and the Keefe-McDerby Mine Ditch will be resolved in the form of Historic American Engineering Record (HAER) documentation in conjunction with the National Park Service (NPS). Resolution of adverse effects to the mills, foundations, campsites, and residential features will be addressed through data recovery excavation and detailed documentation. Resolution of adverse effect to White Rock Road and Lincoln Highway will occur through focused archival research and field documentation along with an expanded cultural context statement that will be included in the Historic Property Synthesis Report. Resolution of adverse effects to inadverse effects will be addressed through landscape level documentation including aerial photography, LIDAR mapping, archival research, cultural contexts, and public interpretation using interpretive panels along adjacent trails and at trailheads. Potential adverse effects to inadvertent discoveries will be managed through measures to include geoarchaeological monitoring, contractor awareness training and the development of unanticipated discovery protocol between the contractors and the archaeological monitors. After reviewing your letter and supporting documentation, I have the following comments:

1. According to Stipulation 5 of the existing Programmatic Agreement between the COE and myself, I agree that the Historic Property Treatment Plan will adequately address the adverse effects that this undertaking will have on historic properties within the Backbone Infrastructure Permit Area APE.

Thank you for seeking my comments and for considering historic properties in planning your project. Please be advised that the COE has additional future responsibilities for this undertaking, as outlined in the aforementioned Programmatic Agreement. If you require further information, please contact Jessica Tudor of my staff at phone 916-445-7016 or email jessica.tudor@parks.ca.gov.

Sincerely,

Tokand Your, Ph.D.

Carol Roland-Nawi, Ph.D. State Historic Preservation Officer

2

OFFICE OF HISTORIC PRESERVATION DEPARTMENT OF PARKS AND RECREATION P.O. BOX 942896 SACRAMENTO, CA 94296-0001 (916) 653-6624 Fax: (916) 653-9824 calshpo@ohp.parks.ca.gov www.ohp.parks.ca.gov

February 26, 2014

In Reply Refer To: COE090818A

Lisa M. Gibson Senior Project Manager Department of the Army Corps of Engineers U.S. Army Engineer District, Sacramento 1325 J Street Sacramento, CA 95814-2922

Re: Section 106 Consultation for the Historic Property Treatment Plan for the Russell-Ranch Permit Area of the Folsom South of U.S. Highway 50 Specific Plan Project (USACE SPK-2013-00488)

Dear Ms. Gibson:

Thank you for your letter dated January 30, 2014 continuing consultation for the above referenced project to comply with the Programmatic Agreement between the US Army Corps of Engineers (COE) and the California State Historic Preservation Officer (SHPO) prepared in compliance with Section 106 of the National Historic Preservation Act of 1966 and its implementing regulation at 36 CFR Part 800. The Army Corps of Engineers (COE) is seeking my comments on its Testing and Evaluation Report prepared under the Programmatic Agreement for the above referenced project pursuant to 800.14 (b).

The proposed undertaking would issue a Clean Water Act Section 404 permit to Russell-Promontory, LLC (applicant) to develop a portion (Specific Plan Area) of a larger proposed residential and commercial development located south of U.S. Highway 50, east of Prairie City Road, north of White Rock Road, and west of the El Dorado County line in the city of Folsom, California.

In addition to your letter, you have submitted the following document:

 Historic Property Treatment Plan for the Non-Backbone Russell Ranch Permit Area, Folsom South of U.S. Highway 50 Specific Plan Project, Sacramento County, California (ECORP, 2013).

You previously submitted a determination of effects report for the Russell-Promontory (now Russell Ranch) APE finding that two individually eligible properties (P-34-2166 - The Brooks Hotel Site/Ranch Complex; and P-34-1745 - The Keefe-McDerby Mine Ditch) would be adversely affected by the proposed undertaking. The Brooks Hotel Site/Ranch Complex will be adversely affected by the Backbone Infrastructure Project (COE090818A) and therefore the resolution of adverse effects for this property will be addressed separately, by the Historic Properties Treatment Plan (HPTP) that was

COE090818A

prepared for the Backbone Infrastructure Project. The Keefe-McDerby Mine Ditch will be adversely affected by the proposed Russell Ranch Project, and resolution of adverse effects for this resource were included in the current document. The HPTP for the Russell Ranch proposes that resolution of adverse effects to the Keefe-McDerby Mine Ditch shall take the form of Historic American Engineering Record (HAER) documentation. Furthermore, the HPTP included a map of the areas of archaeological sensitivity for the project area, and indicates that qualified professional archaeologists will monitor all ground disturbing activities in the areas of high archaeological sensitivity during construction. Documentation and storage standards will follow the standards and guidelines provided by the PA and HPMP for the larger project. The unanticipated discovery protocol outlined in these documents will be followed as well.

After reviewing your letter and supporting documentation, I have the following comments:

• I concur with your proposal to resolve adverse effects to the Keefe-McDerby Mine Ditch through the preparation of HAER documentation and with the terms of the archaeological monitoring and inadvertent discovery plans.

Thank you for seeking my comments and for considering historic properties in planning your project. Please be advised that the COE has additional future responsibilities for this undertaking, as outlined in the aforementioned Programmatic Agreement. If you require further information, please contact Jessica Tudor of my staff at phone (916) 445-7016 or email jessica.tudor@parks.ca.gov concerning archaeological issues, and Tristan Tozer of my staff at (916) 445-7027 or Tristan.tozer@parks.ca.gov for built environment concerns.

Sincerely,

Tokand Mair, Ph.D.

Carol Roland-Nawi, Ph.D. State Historic Preservation Officer

2

OFFICE OF HISTORIC PRESERVATION DEPARTMENT OF PARKS AND RECREATION P.O. BOX 942896

SACRAMENTO, CA 94296-0001 (916) 653-6624 Fax: (916) 653-9824 calshpo@ohp.parks.ca.gov www.ohp.parks.ca.gov

March 24, 2017

In Reply Refer To: COE090818A

Lisa M. Gibson Senior Project Manager Department of the Army Corps of Engineers U.S. Army Engineer District, Sacramento 1325 J Street Sacramento, CA 95814-2922

Re: Section 106 Consultation for Permission to Proceed with Construction for the Russell-Ranch Permit Area of the Folsom South of U.S. Highway 50 Specific Plan Project (USACE SPK-2013-00488)

Dear Ms. Gibson:

The California Office of Historic Preservation (OHP) received your letter on February 21, 2017 continuing consultation for the above referenced project to comply with the First Amended Programmatic Agreement (FAPA) between the US Army Corps of Engineers (COE) and the California State Historic Preservation Officer (SHPO) prepared in compliance with Section 106 of the National Historic Preservation Act of 1966 and its implementing regulation at 36 CFR Part 800. The Army Corps of Engineers (COE) is review and comment on the completion of compliance with the Historic Properties Treatment Plan (HPTP) for this undertaking and the Applicant's permission to proceed pursuant to Stipulation 8.A. 3 of the FAPA.

The proposed undertaking would issue a Clean Water Act Section 404 permit to Russell-Promontory, LLC (Applicant) to develop a portion (Specific Plan Area) of a larger proposed residential and commercial development located south of U.S. Highway 50, east of Prairie City Road, north of White Rock Road, and west of the El Dorado County line in the city of Folsom, California. In addition to their letter, the COE has submitted the following document:

 Request for Compliance Verification for the Non-Backbone Russell Ranch Project (SPK 2013-00488) within the Folsom South of U.S. Highway 50 Specific Plan Project, Sacramento County (ECORP 2017)

The COE previously consulted on the identification of historic properties, determination of effects, and the development of a Historic Properties Treatment Plan (HPTP) for the Russel Ranch APE. In compliance with the HPTP, the Historic American Engineering Record (HAER) documentation was submitted to the National Park Service (NPS) in August, 2015 and the draft data recovery report was circulated among the signatories of the FAPA for review and comment. No comments were received and the report has been finalized and dispersed to the required parties. Additionally, the curation of the representative artifacts has been completed. The geoarchaeological monitoring will be completed during ground disturbance for the undertaking and contractor awareness training will be performed when construction begins. Documentation of this training will satisfy this mitigation measure after construction has begun. Finally, the Historic Properties Management Plan was updated in 2015 and circulated among the signatories. As such, the Applicant has requested that the USACE accept the implementation of the pre-construction mitigation measures for the construction segment defined as non-Backbone Russell Ranch as complete and to receive permission to proceed with construction. The COE's letter indicates that they have reviewed this documentation and agreed that the required work has been completed in compliance with the HPTP.

Ms. Gibson March 24, 2017 Page 2 of 2

Therefore, the COE has requested SHPO review and comment on the HPTP compliance reconciliation provided. After reviewing your letter and supporting documentation, I have the following comments:

 I do not object to the COE's determination that the required pre-construction mitigation measures for the construction segment defined as non-Backbone Russell Ranch have been completed and the intention of the Applicant to proceed to construction pursuant to Stipulation 8.A.3 of the FAPA.

If you require further information, please contact Jessica Tudor of my staff at phone (916) 445-7016 or email jessica.tudor@parks.ca.gov.

Sincerely,

Julianne Polanco State Historic Preservation Officer

ARCHAEOLOGY / PALEONTOLOGY

Discovery Response Procedures



Disturbance of archaeological or paleontological sites, artifacts, fossils, or features is a violation of State law.

If you encounter anything that could be part of an archaeological site, appears to be fossilized bone, or is anything that looks non-natural, the following procedures must be followed immediately.

IT IS STRICTLY FORBIDDEN TO PROVIDE ANY INFORMATION (VERBAL, WRITTEN, OR OTHERWISE) ABOUT ARCHAEOLOGICAL OR PALEONTOLOGICAL DISCOVERIES TO THE MEDIA OR ANY OTHER OUTSIDE SOURCE. DO NOT TAKE OR POST PHOTOS/COMMENTS ON SOCIAL MEDIA SITES.

- Step 1. Immediately stop all work within 100 feet of the discovery and first call the project archaeologist, Lisa Westwood, at 916-316-1456. If determined to be a cultural or paleontological resource, she will proceed with further management measures. If the discovery includes bone, or material that could potentially be bone, then the project archaeologist will call the County Coroner immediately. Be prepared for the arrival of the Coroner, should potential bone be found. If the project archaeologist cannot be reached, call Erin Hess at the US Army Corps of Engineers at 916-557-6740.
- ✓ Step 2. Take reasonable measures to protect the discovery from disturbance or looting.
- ✓ Step 3. Briefly document compliance with these requirements by completing the unanticipated discovery form, and provide it to the project archaeologist upon arrival.

These procedures comply with permit conditions and Mitigation Measures for this project. Implementation of additional mitigation measures may be required.



CONFIDENTIAL

UNANTICIPATED DISCOVERY DOCUMENTATION FORM

IT IS STRICTLY FORBIDDEN TO PROVIDE ANY INFORMATION (VERBAL, WRITTEN, OR OTHERWISE) ON ARCHAEOLOGICAL OR PALEONTOLOGIAL DISCOVERIES TO THE MEDIA OR ANY OTHER OUTSIDE SOURCE.

Folsom Specific Plan Projects, Sacramento County

Date of Unanticipated Discovery: ______ Time: ______

Name of Construction Supervisor or Foreman: _____

Cell Number:

Step 1. STOP ALL WORK WITHIN 100 FEET OF DISCOVERY. For <u>all</u> unanticipated discoveries, **first call the project archaeologist, Lisa Westwood, at 916-316-1456.** If the discovery includes potentially human bone, she will call the County Coroner. During the call, reference the project name and specific construction segment or activity and inform her that workers discovered something that could be an archaeological or paleontological artifact or feature. <u>Provide her with this completed form upon her arrival</u>.

Date and Time Called Project Archaeologist: _____ Caller: _____

Step 2. Take reasonable measures to protect the discovery from disturbance or looting. Briefly describe the measures taken.

Step 3. Briefly document the basic information of the discovery.

What was the nature of the construction activity that was taking place when the discovery was made?

Describe the location of the find, or draw a sketch map on the reverse, showing identifying landmarks or features, and construction locations, nearby. Include depth of the find:


Briefly list the artifacts or features that were discovered:





Above: bones in a midden deposit





Above: artifacts protruding from trench wall

Above: flaked stone ("debitage") pieces



Above: hand stone artifacts




Above: dark soil layer (midden) in cut bank

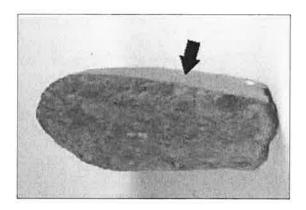


Above: mano and metate

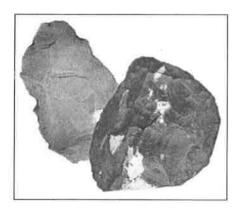





Above: obsidian artifacts



Above: Millingstone (grinding stone fragment)




Above: flaked stone tools (chert; can be any color)



Above: hammerstone



Above: bone fragments



Above: square nails, bottle glass

Contractor Sensitivity Training for Archaeological Resources Folsom Specific Plan Projects

Date of Training: ______ Trainer: _____

5

Name (Print Clearly)	Company	Title/Role	Signature

Contractor Sensitivity Training for Archaeological Resources

Folsom Specific Plan Projects

Name (Print Clearly)	Company	Title/Role	Signature

Contractor Sensitivity Training for Archaeological Resources

Folsom Specific Plan Projects

Name (Print Clearly)	Company	Title/Role	Signature
	1		

Contractor Sensitivity Training for Archaeological Resources Folsom Specific Plan Projects

Date of Video Training	Name (Print Clearly)	Company	Signature

When this form has been completed, please mail it to Lisa Westwood at ECORP Consulting, Inc., 2525 Warren Drive, Rocklin, CA 95677 or fax to 916-782-9134 or photograph and text it to 916-316-1456 so that it can be submitted as proof of compliance. Use multiple forms as needed.



DEPARTMENT OF THE ARMY

U.S. ARMY ENGINEER DISTRICT, SACRAMENTO CORPS OF ENGINEERS 1325 J STREET SACRAMENTO CA 95814-2922

REPLY TO ATTENTION OF

February 16, 2017

Regulatory Division (SPK-2013-00488)

Ms. Julianne Polanco State Historic Preservation Officer California Office of Historic Preservation 1725 23^{re} Street, Suite 100 Sacramento, CA 95816

Dear Ms. Polanco:

This letter concerns compliance verification for the Russell Ranch Project (Project). Your reference number is COE090818A. In accordance with the 36 CFR 800.4 (b)(2) and 36 CFR 800.14, the U.S. Army Corps of Engineers and the California State Historic Preservation Officer executed a Programmatic Agreement (PA) on July 6, 2011, and a First Amended Programmatic Agreement (FAPA) on October 3, 2013, to meet the requirements of Section 106 of the National Historic Preservation Act for the proposed Folsom South of U.S. Highway 50 Specific Plan (Specific Plan). Sections H and I of Stipulation 3 of the PA and Stipulation 5 of the FAPA require that each individual project, including the Russell-Promontory Project (Project), must comply with specific terms that include, but are not limited to, evaluation of significance, determination of effect, and the resolution of adverse effects to Historic Properties.

In a letter dated February 26, 2014, you concurred the proposed November 21, 2013, *Historic Property Treatment Plan for the Non-Backbone Russell Ranch Permit Area, Folsom South of U.S. Highway 50 Specific Plan Project, Sacramento County, California* (HPTP), prepared by ECORP Consulting, will adequately address adverse effects to historic properties, namely the Keefe-McDerby Mine Ditch (P-34-1745), within the Project APE. As previously discussed, the Brooks Hotel Site (P-34-2166) extends into the Russell Ranch APE and would also be impacted by the Backbone Infrastructure Project (SPK-2007-02159; COE090818A), therefore, resolution of adverse effects to the Brooks Hotel Site was addressed by the Historic Properties Treatment Plan prepared for the Backbone Infrastructure Project (Backbone HPTP).

ECORP Consulting has prepared the enclosed January 26, 2017, Request for Compliance Verification for the Non-Backbone Russell Ranch Project (SPK 2013-00488) within the Folsom South of U.S. Highway 50 Specific Plan Project, Sacramento County letter report (Enclosure 1), to summarize and reconcile the work completed in compliance with the HPTP. In accordance with the HPTP, the final Historic American Engineering Record (HAER) documentation for the Keefe-McDerby Mine Ditch was provided to the National Park Service on August 26, 2015. Previous compliance regarding the fieldwork phase of the data recovery at the Brooks Hotel Site and circulation of the draft data recovery report was provided to your office in a letter dated July 9, 2015. Your office did not have any comments per an email received on August 7, 2015. Subsequently, the final data recovery report was circulated to the appropriate parties, including the North Central Information Center of the California Historical Resources Information System, and representative artifacts were curated at the David A. Fredrickson Archaeological Collections Facility in accordance with the Backbone HPTP. Documentation regarding these transmittals is provided in Enclosure 1.

The applicant has requested to be allowed to proceed with construction within the Project APE in accordance with Stipulation 8.A.3 of the FAPA. We have determined the work summarized in Enclosure 1 has been completed in compliance with the HPTP. We request your review and comment on the enclosed HPTP compliance reconciliation letter report. We are also providing a copy of Enclosure 1 by way of this letter to the concurring parties to the PA and FAPA, including the tribes, historical society, and applicants, for review and comment. Please provide any comments on the report by March 20, 2017.

Please refer to identification number SPK-2013-00488 in any correspondence concerning this Project. If you have any questions, please contact Ms. Erin Hess, at our Regulatory Division, Sacramento District, U.S. Army Corps of Engineers, 1325 J Street, Room 1350, Sacramento, California, 95814-2922, <u>erin.e.hess@usace.army.mil</u>, or telephone (916) 557-6740. You may also use our website: <u>www.spk.usace.army.mil/regulatory.html</u>.

Sincerely,

Lisa M. Gibson Regulatory Permit Specialist Regulatory Division

Enclosure

CC:

- Mr. David Miller, City of Folsom, 50 Natoma Street, Folsom, CA 95630
- Mr. Anthony Ikeda Kolar, Folsom Historical Society, 823 Sutter Street, Folsom, CA 95630
- Mr. Daniel Fonseca, Shingle Springs Band of Miwok Indians, Post Office Box 1340, Shingle Springs, CA 95682
- Mr. Matthew Moore, Tribal Historic Preservation Officer, United Auburn Indian Community, 10720 Indian Hill Road, Auburn, CA 95603
- Mr. Antonio Ruiz, Jr., Wilton Rancheria, 9728 Kent Street, Elk Grove, CA 95624
- Mr. Jim Ray, MacKay & Somps Engineers, 1552 Eureka Road, Suite 100, Roseville, CA 95661

cc: (w/o encl)

Ms. Bonnie Chiu, The New Home Company, bchiu@nwhm.com

Ms. Lisa Westwood, ECORP Consulting, Iwestwood@ecorpconsulting.com

Appendix D

Noise Mitigations Analysis Memo



P.O. Box 6748 • Auburn, California 95604 1287 High Street • Auburn, California 95603 p.530.823.0960 • f.530.823.0961 • www.jebrennanassoc.com

September 29, 2017

Elizabeth Boyd, AICP Ascent Environmental 455 Capitol Mall, Suite 300 Sacramento, CA 95814

Subject: Review of Noise Mitigation for the Russell Ranch Project Entitlements

Dear Ms. Boyd,

j.c. brennan & associates, Inc. has reviewed the mitigation measures contained in the Russell Ranch EIR, as they apply to Phases 3 and 4. The format of this letter / review will be to quote each mitigation measure and provide any supplemental mitigation measures, or provide a discussion on the mitigation.

Impact 4.6-1 - Mitigation Measure 3A.11-1: Implement Noise-Reducing Construction Practices, Prepare and Implement a Noise Control Plan, and Monitor and Record Construction Noise near Sensitive Receptors.

To reduce impacts associated with noise generated during project related construction activities, the project applicant(s) and their primary contractors for engineering design and construction of all project phases shall ensure that the following requirements are implemented at each work site in any year of project construction to avoid and minimize construction noise effects on sensitive receptors. The project applicant(s) and primary construction contractor(s) shall employ noise-reducing construction practices. Measures that shall be used to limit noise shall include the measures listed below:

▶ Noise-generating construction operations shall be limited to the hours between 7 a.m. and 7 p.m. Monday through Friday, and between 8 a.m. and 6 p.m. on Saturdays and Sundays.

► All construction equipment and equipment staging areas shall be located as far as possible from nearby noise-sensitive land uses.

► All construction equipment shall be properly maintained and equipped with noisereduction intake and exhaust mufflers and engine shrouds, in accordance with manufacturers' recommendations. Equipment engine shrouds shall be closed during equipment operation.

► All motorized construction equipment shall be shut down when not in use to prevent idling.

▶ Individual operations and techniques shall be replaced with quieter procedures (e.g., using welding instead of riveting, mixing concrete offsite instead of on-site).

► Noise-reducing enclosures shall be used around stationary noise-generating equipment (e.g., compressors and generators) as planned phases are built out and future noise sensitive receptors are located within close proximity to future construction activities.

▶ Written notification of construction activities shall be provided to all noise-sensitive receptors located within 850 feet of construction activities. Notification shall include anticipated dates and hours during which construction activities are anticipated to occur and contact information, including a daytime telephone number, for the project representative to be contacted in the event that noise levels are deemed excessive. Recommendations to assist noise-sensitive land uses in reducing interior noise levels (e.g., closing windows and doors) shall also be included in the notification.

► To the extent feasible, acoustic barriers (e.g., lead curtains, sound barriers) shall be constructed to reduce construction-generated noise levels at affected noise-sensitive land uses. The barriers shall be designed to obstruct the line of sight between the noise-sensitive land use and on-site construction equipment. When installed properly, acoustic barriers can reduce construction noise levels by approximately 8–10 dB (EPA 1971).

▶ When future noise sensitive uses are within close proximity to prolonged construction noise, noise-attenuating buffers such as structures, truck trailers, or soil piles shall be located between noise sources and future residences to shield sensitive receptors from construction noise.

► The primary contractor shall prepare and implement a construction noise management plan. This plan shall identify specific measures to ensure compliance with the noise control measures specified above. The noise control plan shall be submitted to the City of Folsom before any noise-generating construction activity begins. Construction shall not commence until the construction noise management plan is approved by the City of Folsom. Mitigation for the two off-site roadway connections into El Dorado County must be coordinated by the project applicant(s) of the applicable project phase with El Dorado County, since the roadway extensions are outside of the City of Folsom's jurisdictional boundaries.

The proposed mitigation measures 3A.11-1 are consistent with best management practices for reducing potential annoyance and exceeding any pertinent noise level standards. These are consistent with the mitigation measures provided in the noise analysis prepared by j.c. brennan & associates for the EIR.

Impact 4.6-2

This impact continues to be less than significant.

Impact 4.6-3 - Mitigation Measure 4.6-3(a)

Barrier heights as described in this mitigation measure and in Table 4.6-12, and Figure 4.6-2 of the Russell Ranch EIR are appropriate based upon the grading plans.

Impact 4.6-3 - Mitigation Measure 4.6-3(b)

This mitigation measure does not apply to Phases 3 and 4, due to distance from U.S. 50 and intervening residential development.

Impact 4.6-3 - Mitigation Measure 4.6-3(c)

This mitigation measure is still valid as described in the Russell Ranch EIR

Impact 4.6-4

This impact continues to be less than significant.

Impact 4.6-5 - Cumulative Impacts

Continued implementation of Mitigation Measures 4.6-3(a) and 4.6-3(c) described above.

If you or the City / County staff have questions, please contact me at 530-823-0960, or jbrennan@jcbrennanassoc.com.

Respectfully submitted,

j.c. brennan & associates, Inc.

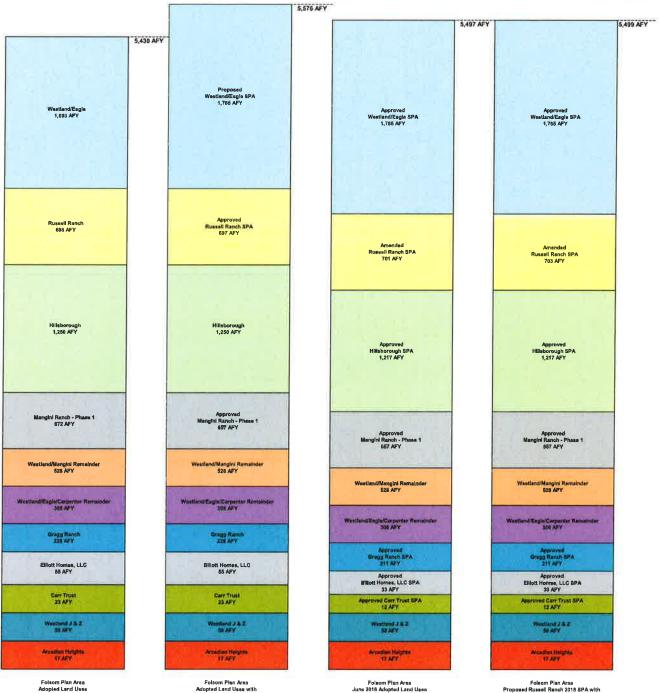
in Frem

Jim Brennan President Member: Institute of Noise Control Engineering

File: 2017-172 Mitigation Measures Analysis for the Project Entitlements - September 29 2017

Folsom Plan Area Proposed Specific Plan Amendment Potable Water Demand Chart

Water Supply Agreement - 5,600 AFY



Folsom Plan Arsa Adopted Land Uses with Approved Russell Ranch SPA Approved Mangini Phase 1 Tantative Map Proposed Westland/Eegle SPA

Folsom Plan Arss June 2016 Adopted Land Uses Anended Russell Ranch SPA ved Mangini Ranch Ph. 1 Tentative Map Approved Watland/Eagle SPA Approved Gragg Ranch SPA Approved Gragg Ranch SPA Approved Carr Trust SPA Appro

Folsom Plan Area Proposed Russell Ranch 2018 SPA with June 2016 Adopted Land Uses

P /2017/17010090 01 - Folsom, City of Russell Ranch AddendumU Project Linesyllackground Information/2018-01 Updated Information/2018-01 Updated Information/2018-01

Folsom Plan Area Russell Ranch Specific Plan Amendment Potable Water Demand Comparison

Russell Ranch Potable Water Demands - Approved Land Uses Land Use Summary						
Land Use		Number of Allocated Dwelling Units	Normal Indoor Demand Factor (ac-ft/yr)	Normal Outdoor Demand Factor (ac-ft/yr)	Total Normal Demand (ac-ft/yr)	Total Dry-Year Demand (ac-ft/yr)
Residential						
Single Family (SF)	33,9	92	0.2100	0.3800	60	62
Single Family High Density (SFHD)	38.2	173	0.2061	0.1550	69	71
Residential Total	72.1	265			130	133
Open Space						
Open Space (OS)	28.6		0.00		0	0
Open Space - Landscape Corridor (OS-LC)	7.4		0.00	1.95	16	17
Open Space - Community Slopes (OS-CS)			0,00	1.93	11	11
Open Space Total	40.9				27	28
Non-Residential						
Public/Quasi-Public (P/QP)	0.1		0.00		0	0
Open Space - Residential Slopes(OS-RS)	11.3		0.00	1.95	24	26
Major Road Right-of-Way (ROW) Non-Residential Total Project Total			0.00	0.37	4	5
					29	30
		265			185	191

Russell Ranch Potable Water Demands - Specific Plan Amendment Land Uses Land Use Summary						
Land Use		Number of Allocated Dwelling Units	Normal Indoor Demand Factor (ac-ft/yr)	Normal Outdoor Demand Factor (ac-ft/yr)	Totai Normal Demand (ac-ft/yr)	Total Dry-Year Demand (ac-ft/yr)
Residential						
Single Family High Density (SFHD) Active Adult Single Family High Density (SFHD)	42.3 13.5	208 63	See Note 3 0.2061	0.1550 0.1550	65-68 25	67-69 26
Multi-Family Low Density (MLD)		118	0.1369	0.0925	30	31
Private Recreation Facility(PRF)*(SFHD)			0.41	2.35	7	7
Open Space - Residential Slopes(OS-RS)(SFHD)			0.00	1.93	8	9
Open Space - Residential Slopes(OS-RS)(MLD)			0.00	1.93	5	5
Residential Total	73.7	389			140	144
Open Space						
Open Space (OS)	21.6		0.00	-	0	0
Open Space - Landscape Corridor (OS-LC)			0.00	1.95	15	16
Open Space - Community Slopes (OS-CS)			0.00	1,93	26	27
Open Space Total	40.9				42	44
Non-Residential						
Public/Quasi-Public (P/QP)	0.05		0.00		0	0
Major Road Right-of-Way (ROW)			0.00	0.37	3	3
White Rock Road Intersection Right-of-Way (ROW-WRR)			0.00		0	0
White Rock Road Interchange Right-of-Way (ROW-WRR)			0.00	•	0	0
Non-Residential Total	20.5				3	3
Project Total	135.1	389			185	191

Notes:

Outdoor water demands have been increased by 5% in dry years pursuant to the Water Supply Assessment prepared by Tully and Young.
 Indoor demand reduced to reflect smaller household size using a range of 1.8 - 2.0 persons per household was used for Active Adult Residential.

Indoor demand would range between 0.1278 and 0.1380 acre foot per year.

* Denotes that Private Recreation Facility indoor demand is based on twice the SF indoor demand and outdoor demand is 67% of Park outdoor demand

^{1.)} Total water demands have been increased 11.11% pursurant to footnote 56 on page 30 of the Folsom Plan Area Water Supply Assessment prepared

Appendix H

Wastewater and Sewer Analysis Memo

Russell Ranch Lots 24 thru 32

Folsom, California

Tech Memo Waste Water and Sewer Transmission Analysis

The New Home Company filed an application, Russell Ranch Lots 24 thru 32 to modify the land use on a portion of the Russell Ranch. The project includes a component of both Active Adult dwelling units for residents 55 years and older as well as a component of market rate traditional dwelling units. The attached table compares the waste water generation and sewer flow estimates for both the existing approved entitlements and the proposed land use changes.

The Average Dry Weather generation and flow rate the City uses is of 400 gallons per day (gpd) per dwelling unit for single family units and 300 gallons per day per dwelling unit for multi-family units. There numerous studies that demonstrate the average population per dwelling unit for an Active Adult project is smaller than a traditional residential project. Numerous jurisdictions across the Sacramento Region has accepted these studies in formulating a population projection for Active Adult communities and used a range of 1.8 - 2.0 persons per household in calculating demand for various services including wastewater and sewer generation. The City of Folsom uses a person per household size of 2.92 for single family units and 1.94 persons per household for multi-family units.

The ratio of population of an Active Adult unit and a single family unit is a range of 0.62 - 0.68 and for a multi-family unit is 0.93. Applying these to the wastewater generation and sewer flow rated, an Active Adult unit would generate between 247 gpd and 279 gpd. wastewater and sewer flow depend on the number of residents. We have chosen 275 gpd to analyze the single family lots within the proposed project.

The attached table compares the existing entitlement and the proposed amendments. The analysis shows that the proposed project generates 0.1165 million gallons a day (mgd) Average Dry Weather Flow of effluent compared to the existing entitlements of 0.1060 mgd. The minor difference of 0.0105 mgd is considered insignificant.

A Sewer Master Plan (Water Works September 2014) was prepared for the entire Folsom Plan Area Specific Plan which assumed the 1,119 units originally allocated to the Russell Ranch development that includes Lots 24 thru 32. It shows at the Regional Folsom South Lift Station located just east of Prairie City Road and south of Highway 50 where the flow is pumped across Highway50 into the Sacramento Regional County Sanitation District (SRCSD) system the flow is 6.23 mgd (an increase of only 0.2%) for the Average Dry Weather condition. This corresponds to Peak Wet Weather Flow of 11.1 mgd (using the SRCSD methodolgy). The SRCSD Interceptor Master Plan prepared in 2000 provided for a flow excess of this demand.

All the pipelines conveying the flow from the site to the regional Folsom South Lift Station have been planned and constructed to date at a capacity (maximum depth of flow to diameter of pipe) of not to exceed 0.7 full. The Master Plan analyzes all the pipelines within the Plan Area and determines that flow in all pipelines is substantially less than 0.7 full. Thus, the minor increase can be accommodated from the project site to the connection with SRCSD.

Folsom Plan Area Russell Ranch Specific Plan Amendment Sanitary Sewer Demand Comparison

27107.PH2 Date: January 17, 2018

Currently Approved Russell Ranch Phase II Sewer Demands - Approved Specific Plan Land Uses							
Land Use Summary							
Land Use	Gross Area (Acres)	Gross Area (Acres) Units/Assigned ESD's		Average Daily Sewer Flow (Million gal./day)			
•SF	33.9	92	400	0.0368			
SFHD	38.2	173	400	0.0692			
PQP - Sewer	0.1	0					
 OS / Landscape Slopes 	52.2	0					
•ROW	10.7	0					
Fotal	135.1	265		0.1060			

Russell Ranch Phase II Sewer Demands - Specific Plan Amendment Land Uses							
Land Use Summary							
Land Use	Gross Area (Acres)	Number of Allocated Dwelling Units/Assigned ESD's	Average Daily Sewer Demand (gal./day) or (gal/ac.)	Average Daily Sewer Flow (Million gal./day)			
SFHD	17.5	63	400	0.0252			
SFHD (Active Adult) ⁽²⁾	41.6	208	275	0.0572			
MLD	12.4	118	275	0.0325			
Rec Center ⁽¹⁾	2.2	4	400	0.0016			
PQP-Sewer	0.1	0					
•OS (Dry / Landscape Slopes)	44.8	0					
ROW	16.4	0					
Total	135.0	393		0.1165			

Notes:

(1) Rec Center is allocated 4 ESD.

(2) SFHD (Active Adult) allocated 275 GPD to account for reduced population range of 1.8 to 2.0 pph.